

GZA GeoEnvironmental, Inc.

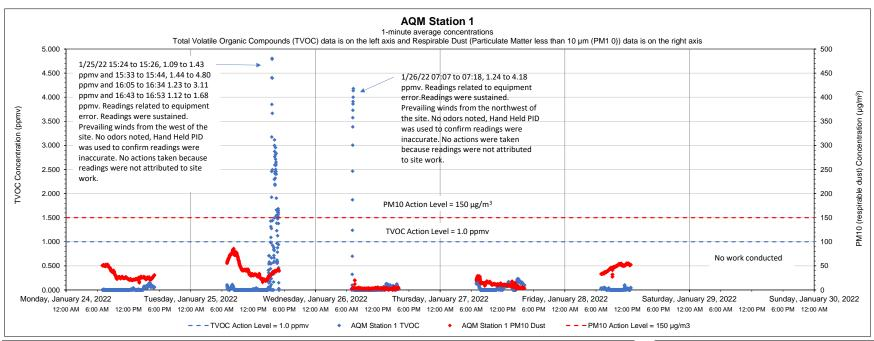
188 Valley Street, Suite 300

Provid	dence, F	Rhode Island 02909			Date: 1/31	./2022	Job No	o. 03.0033554.04	
		O (fax) 401.751.8613			Attention: Mr. Joseph Martella				
		,							
To:	Rhode	e Island Department of Env	/ironmenta	al Management	Re: Liquefa	action Facility Projec	t		
		of Land Revitalization and			STRAP Perimeter Air Quality Monitoring (AQM)				
	Management			121 Te	erminal Road/ 642 A	llens A	venue		
	235 P	romenade Street			Providence, Rhode Island				
	Provid	dence, Rhode Island 02908			Site Remediation File No. SR-28-1152				
Ne a	re send	ing you:							
	S	hop Drawings	Χ	Attached	Chang	ge Order		Samples	
				-				=	
	С	opy of Letter		Prints	Plans			Specifications	
	U	Inder Separate Cover, the f	following It	tems:	via:				
How S	hipped:			6 .		n a 11			
	X Via	Email		Courier	Regular	Mail		Hand Delivered/Picked Up	
Desc	ription								
		Ionitoring (AQM) Results –							
		24/2022 (01/24/2022, 01/2		1/26/2022, 01/27/202	22, and 01/28,	/2022)			
			QM Statio						
			QM Statio						
		M Station 3 Graph A mmary Figure	QM Statio	n 6 Grapn					
	Jui	illiary rigure							
THESE	ARE TR	ANSMITTED as Checked B	elow:						
	For A	pproval	A	pproved as Submitted		Resubmit Copies	for App	oroval	
Χ	For Y	our Use	A	pproved as Noted		Submit Copies for Distribution		bution	
	As Re	equested	R	eturned for Correction	ns	Return Corrected	Return Corrected Prints		
	For R	eview and Comment				PRINTS RETURNE	D AFTE	R LOAN TO US	
	FOR E	BIDS DUE:							
Comm	nents:								
Copy	/ To:	Amy Willoughby - Nation	nal Grid LN	G LLC	Signed:	Sara Haupt, P.E.			
		William Howard - Nation				Project Manager			

TRANSMITTAL

STRAP Perimeter Air Quality Monitoring (AQM)

121 Terminal Road / 642 Allens Avenue, Providence, Rhode Island



Date	Time	Constituent	Observed Range of Sustained Readings	Response Actions Performed	
1/25/2022	15:33 to 15:44	TVOC	1.44 to 4.80 ppmv	1.44 to 4.80 ppmv Equipment was recalibrated.	
1/25/2022	16:05 to 16:34	TVOC	1.23 to 3.11 ppmv	Equipment was recalibrated.	
1/25/2022	16:43 to 16:53	TVOC	1.12 to 1.68 ppmv	Equipment was recalibrated.	
1/26/2022	7:07 to 7:18	TVOC	1.24 to 4.18 ppmv	Equipment was recalibrated.	

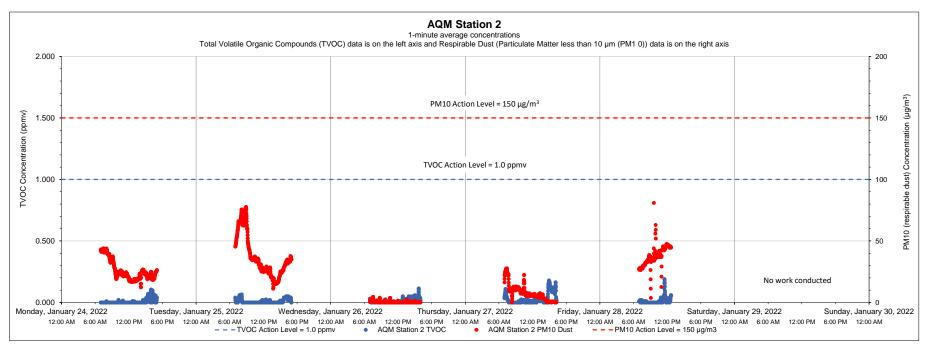
Equipment Notes
1/25/2022 and 1/26/2022 - Equipment error caused sustained action level exceedances. A handheld PID was utilized to confirm that the station's readings were inaccurate,
and the site was checked for odors. Troubleshooting was performed to resolve error.

Data Summary Statistics						
TVOCs average concentration	0.10	ppm				
TVOCs maximum concentration	4.80	ppm				
TVOCs action level	1	ppm				
PM10 average concentration	25.41	μg/m³				
PM10 maximum concentration	85.92	μg/m³				
PM10 action level	150	ug/m ³				

- 1) Transient readings were conducted over a one minute time period. A reading is sustained if it is held for over a five minute time period.
- 2) The location of each AQM Station is presented on the attached summary figure.

STRAP Perimeter Air Quality Monitoring (AQM)

121 Terminal Road / 642 Allens Avenue, Providence, Rhode Island



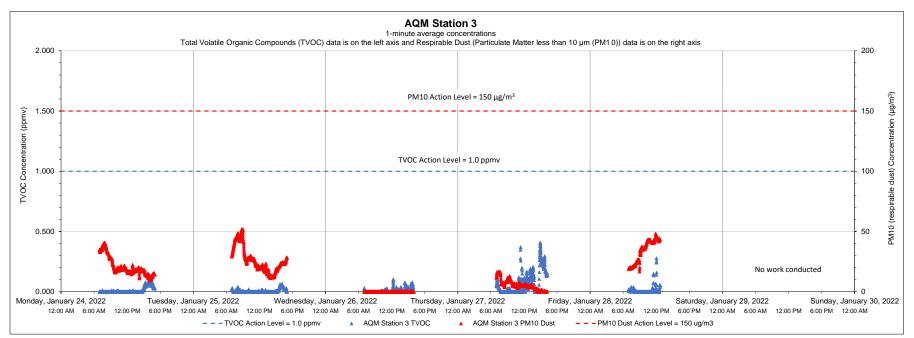
Date	Time	Constituent	Observed Range of Sustained Readings	Response Actions Performed					
None	one Control of the Co								
Equipment	Equipment Notes								
None	lone								

Data Summary Statistics							
TVOCs average concentration	0.01	ppm					
TVOCs maximum concentration	0.19	ppm					
TVOCs action level	1	ppm					
PM10 average concentration	20.63	μg/m³					
PM10 maximum concentration	81.00	μg/m³					
PM10 action level	150	μg/m³					

- 1) Transient readings were conducted over a one minute time period. A reading is sustained if it is held for over a five minute time period.
- 2) The location of each AQM Station is presented on the attached summary figure.
- 3) Air quality monitoring performed in accordance with the May 12, 2017 Short Term Response Action Plan (STRAP), the October 11, 2017 STRAP Addendum (including Attachment N Clarifications to the Proposed Air Monitoring Program for STRAP Activities) and the October 27, 2017 Short Term Response Action Approval Letter issued by RIDEM. Monitoring conducted during active STRAP activities.

STRAP Perimeter Air Quality Monitoring (AQM)

121 Terminal Road / 642 Allens Avenue, Providence, Rhode Island



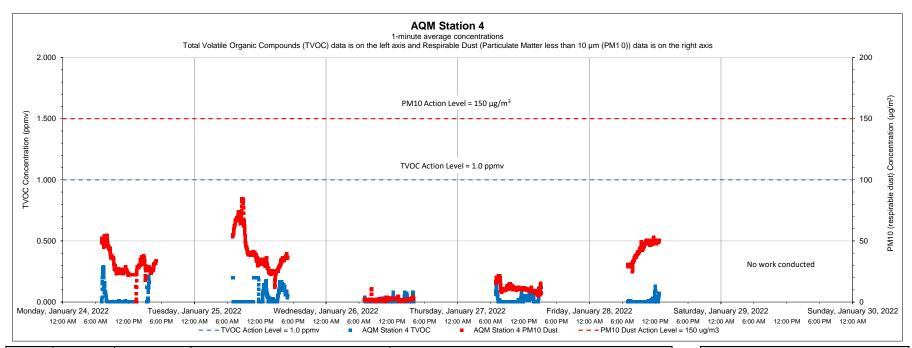
Date	Time	Constituent	Observed Range of Sustained Readings	Response Actions Performed				
None	None							
Equipment	Equipment Notes							
None	None							

Data Summary Statistics							
TVOCs average concentration	0.02	ppm					
TVOCs maximum concentration	0.41	ppm					
TVOCs action level	1	ppm					
PM10 average concentration	16.35	μg/m³					
PM10 maximum concentration	52.11	μg/m³					
PM10 action level	150	μg/m³					

- 1) Transient readings were conducted over a one minute time period. A reading is sustained if it is held for over a five minute time period.
- 2) The location of each AQM Station is presented on the attached summary figure.
- 3) Air quality monitoring performed in accordance with the May 12, 2017 Short Term Response Action Plan (STRAP), the October 11, 2017 STRAP Addendum (including Attachment N Clarifications to the Proposed Air Monitoring Program for STRAP Activities) and the October 27, 2017 Short Term Response Action Approval Letter issued by RIDEM. Monitoring conducted during active STRAP activities.

STRAP Perimeter Air Quality Monitoring (AQM)

121 Terminal Road / 642 Allens Avenue, Providence, Rhode Island



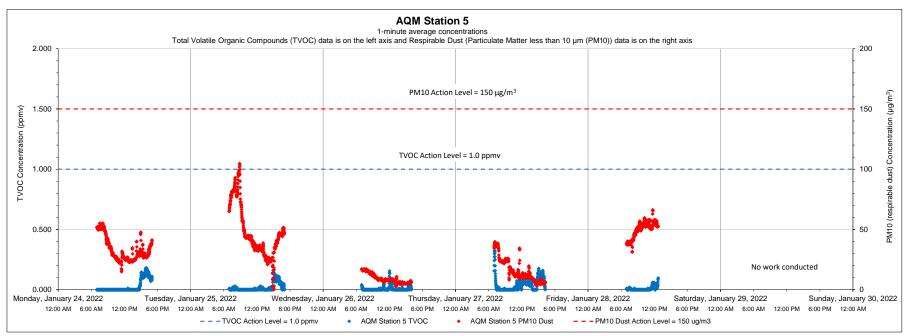
Date	Time	Constituent	Observed Range of Sustained Readings	Response Actions Performed				
None	one							
Equipment	Equipment Notes							
None	None							

Data Summary Statistics							
TVOCs average concentration	0.02	ppm					
TVOCs maximum concentration	0.29	ppm					
TVOCs action level	1	ppm					
PM10 average concentration	24.87	μg/m³					
PM10 maximum concentration	84.65	μg/m³					
PM10 action level	150	μg/m³					

- 1) Transient readings were conducted over a one minute time period. A reading is sustained if it is held for over a five minute time period.
- 2) The location of each AQM Station is presented on the attached summary figure.
- 3) Air quality monitoring performed in accordance with the May 12, 2017 Short Term Response Action Plan (STRAP), the October 11, 2017 STRAP Addendum (including Attachment N Clarifications to the Proposed Air Monitoring Program for STRAP Activities) and the October 27, 2017 Short Term Response Action Approval Letter issued by RIDEM. Monitoring conducted during active STRAP activities.

STRAP Perimeter Air Quality Monitoring (AQM)

121 Terminal Road / 642 Allens Avenue, Providence, Rhode Island



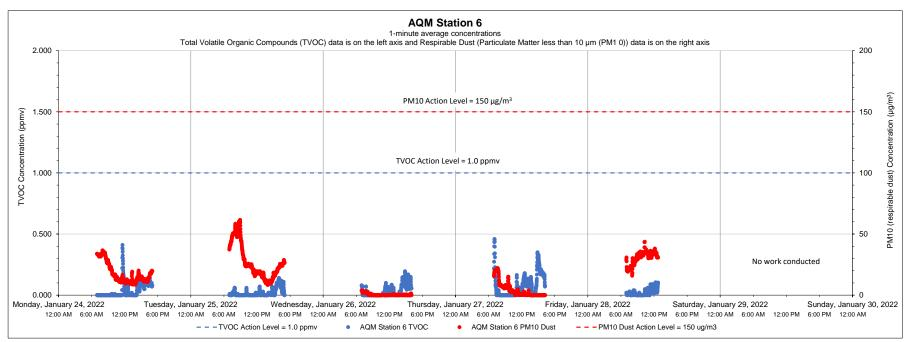
Date	Time	Constituent	Observed Range of Sustained Readings	Response Actions Performed				
None	lone							
Equipment N	Equipment Notes							
None	None							

Data Summary Statistics							
TVOCs average concentration	0.02	ppm					
TVOCs maximum concentration	0.33	ppm					
TVOCs action level	1	ppm					
PM10 average concentration	29.84	μg/m³					
PM10 maximum concentration	104.76	μg/m³					
PM10 action level	150	μg/m³					

- 1) Transient readings were conducted over a one minute time period. A reading is sustained if it is held for over a five minute time period.
- 2) The location of each AQM Station is presented on the attached summary figure.
- 3) Air quality monitoring performed in accordance with the May 12, 2017 Short Term Response Action Plan (STRAP), the October 11, 2017 STRAP Addendum (including Attachment N Clarifications to the Proposed Air Monitoring Program for STRAP Activities) and the October 27, 2017 Short Term Response Action Approval Letter issued by RIDEM. Monitoring conducted during active STRAP activities.

STRAP Perimeter Air Quality Monitoring (AQM)

121 Terminal Road / 642 Allens Avenue, Providence, Rhode Island

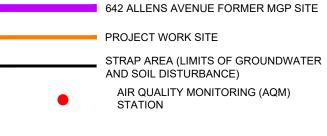


Date	Time	Constituent	Observed Range of Sustained Readings	Response Actions Performed					
None									
Equipment Notes									
None									

Data Summary Stat		
TVOCs average concentration	0.04	ppm
TVOCs maximum concentration	0.46	ppm
TVOCs action level	1	ppm
PM10 average concentration	14.97	μg/m³
PM10 maximum concentration	61.56	μg/m³
PM10 action level	150	μg/m³

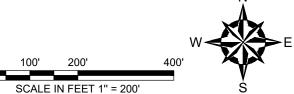
- 1) Transient readings were conducted over a one minute time period. A reading is sustained if it is held for over a five minute time period.
- 2) The location of each AQM Station is presented on the attached summary figure.
- 3) Air quality monitoring performed in accordance with the May 12, 2017 Short Term Response Action Plan (STRAP), the October 11, 2017 STRAP Addendum (including Attachment N Clarifications to the Proposed Air Monitoring Program for STRAP Activities) and the October 27, 2017 Short Term Response Action Approval Letter issued by RIDEM. Monitoring conducted during active STRAP activities.





REFERENCE NOTES:

- BASE MAP DEVELOPED FROM A GOOGLE
 PROFESSIONAL ELECTRONIC IMAGE FILE. DIGITAL
 AERIAL ORTHOPHOTOGRAPHY WAS PUBLISHED IN
 FEBRUARY 2018.
- 2. SITE BOUNDARIES ARE APPROXIMATE.
- 3. PERIMETER AIR MONITORING PROGRAM CONDUCTED AS DESCRIBED IN THE MAY 12, 2017 SHORT TERM RESPONSE ACTION PLAN (STRAP) AND OCTOBER 11, 2017 STRAP ADDENDUM, WHICH WERE APPROVED BY RIDEM WITH THE OCTOBER 27, 2017 STRAP APPROVAL.



NATIONAL GRID LIQUEFACTION FACILITY PERIMETER AIR MONITORING PROGRAM PROVIDENCE, RHODE ISLAND

> Summary Figure Week of 01-24-2022

PREPARED BY:		PREPARED FOR:	
Enginee	Environmental, Inc. rs and Scientists ww.gza.com	national grid	
PROJ MGR: SDN	REVIEWED BY: MSK	CHECKED BY: MSK	FIGURE
DESIGNED BY: SDN	DRAWN BY: LDT	SCALE: AS NOTED	4
DATE:	PROJECT NO.	REVISION NO.	
W/O 01-24-2022	33554.04	0	SHEET NO.