STATE OF RHODE ISLAND AND PROVIDENCE PLANTATIONS DEPARTMENT OF ENVIRONMENTAL MANAGEMENT

BUREAU OF NATURAL RESOURCES

FISH AND WILDLIFE & LAW ENFORCEMENT

RHODE ISLAND MARINE FISHERIES STATUTES AND REGULATIONS

TABLE OF CONTENTS

RULE #1 PURPOSE	iii
RULE #2 AUTHORITY	iii
RULE #3 ADMINISTRATIVE FINDINGS	iii
RULE #4 APPLICATION	iii
RULE #5 REGULATIONS	Part XVII, p 1 – 12 <u>11</u>
RULE #6 SEVERABILITY	iii
RULE #7 SUPERSEDED RULES AND REGULATIONS	iii
RULE #8 EFFECTIVE DATE PAGE	iv

STATE OF RHODE ISLAND AND PROVIDENCE PLANTATIONS DEPARTMENT OF ENVIRONMENTAL MANAGEMENT

BUREAU OF NATURAL RESOURCES

FISH AND WILDLIFE

& LAW ENFORCEMENT

RHODE ISLAND MARINE FISHERIES STATUTES AND REGULATIONS

PURPOSE

The purpose of these rules and regulations is to supplement and simplify and/or clarify existing regulations in order to more efficiently manage the marine resources of Rhode Island.

AUTHORITY

These rules and regulations are promulgated pursuant to Chapter 42.17.1, 42-17.6, 20-1-2, 20-1-4, 20-3-2 thur 20-3-6, 20-4 thru 20-10 and in accordance with Chapter 42-35, Administrative Procedures, of the General Laws of 1956, as amended.

ADMINISTRATIVE FINDINGS

Rules and regulations are based upon the need to modify existing regulations (RIGL 20-3-2 through 20-3-6).

APPLICATION

The terms and provisions of these rules and regulations shall be liberally construed to permit the Department to effectuate the purposes of state law, goals, and policies.

DEFINITIONS

See Rhode Island Marine Statutes and Regulations, Part I, '1.3.

SEVERABILITY

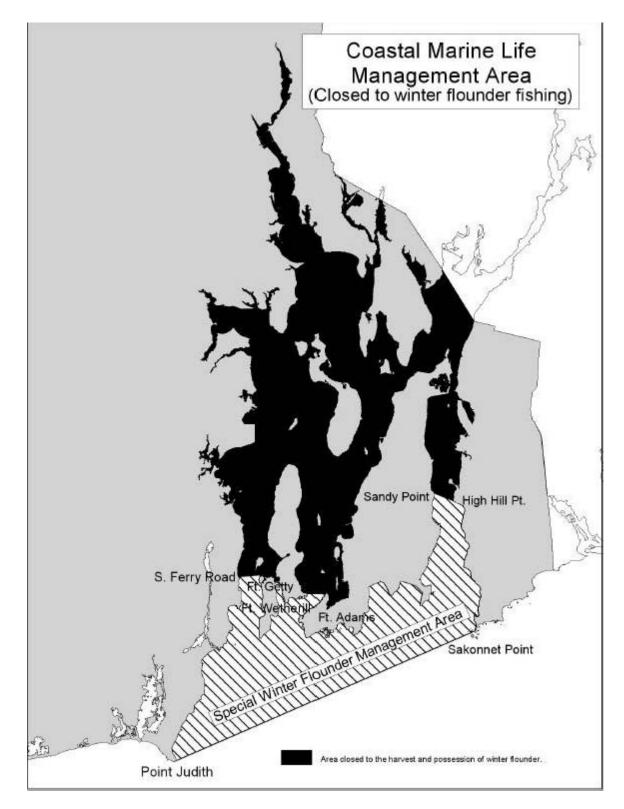
If any provision of these Rules and Regulations, or the application thereof to any person or circumstances, is held invalid by a court of competent jurisdiction, the validity of the remainder of the Rules and Regulations shall not be affected thereby.

SUPERSEDED RULES AND REGULATIONS (#1854)

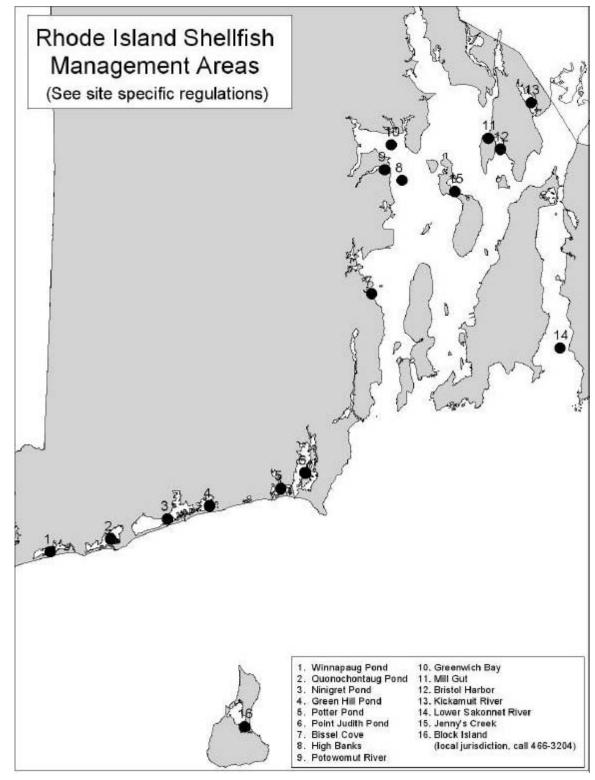
On the effective date of these rules and regulations, all previous rules and regulations, and any policies regarding the administration and enforcement of Part XVII shall be superseded (#1854). However, any enforcement action taken by, or application submitted to, the Department prior to the effective date of these Rules and Regulations shall be governed by the Rules and Regulations in effect at the time the enforcement action was taken, or application filed.

R.I. Marine Fisheries Statutes and Regulations PART XVII – MAPS

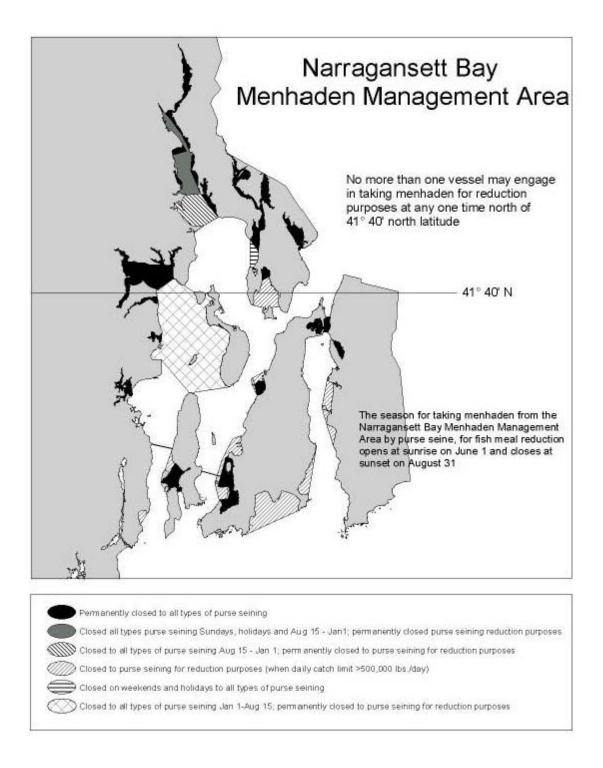
AREA	MAP NO.
Narragansett Bay Shellfish Management Areas and Spawner Sanctuaries	1
Winnapaug Pond	2
Quonochontaug Pond	3
Great Salt Pond – Block Island	4
Ninigret and Green Hill Ponds	5
Narragansett Bay Floating Fish Trap Locations	6a and 6b
Narragansett Bay Trawling Area	7
Coastal Marine Life Management Areas	8
R.I. Shellfish Management Areas	<u>8</u> 9
Narragansett Bay Menhaden Management Area	<u>9</u> 10



Map # 8 [This map is obsolete and will be deleted]



Map #<mark>9</mark> 8



Map # 10 9