STATE OF RHODE ISLAND

2003 Annual Report to the Governor on the Activities of the

DAM SAFETY PROGRAM



Spillway at Harrisville Pond Dam (No. 8), Burrillville

Department of Environmental Management Prepared by the Office of Compliance and Inspection

TABLE OF CONTENTS

HISTORY OF RHODE ISLAND'S DAM SAFETY PROGRAM	1
DAM CLASSIFICATIONS STATUTES GOVERNOR'S TASK FORCE ON DAM SAFETY AND MAINTENANCE	2
PROFESSIONAL ASSOCIATIONS	2
INSPECTION PROGRAM	3
ACTIVITIES IN 2003	4
INSPECTIONS Statewide Inventory and Inspection Project. Requested Inspections High Hazard Dam Inspections. Significant Hazard Dam Inspections Conditions Of High And Significant Hazard Dams GRANTS DEM OWNED DAM REPAIRS	4 7 8 8 10 10
PROGRAM SHORTCOMINGS	11
STAFFING FINANCIAL ASSISTANCE FOR REPAIRS INSPECTION LIMITATIONS REGULATIONS / TECHNICAL GUIDANCE DOCUMENTS	11 11



Abandoned gates at Premier Mill Pond Dam (No. 6), Burrillville

HISTORY OF RHODE ISLAND'S DAM SAFETY PROGRAM

The Rhode Island dam inspection and inventory program had its inception in 1883, and was under the authority and responsibility of the Commissioner of Dams and Reservoirs. At that time, there were 86 dams included in the inventory records; today, there are 528 inventoried dams.

DAM CLASSIFICATIONS

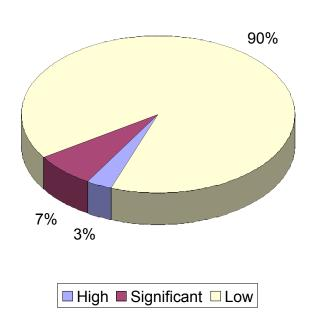
All of the inventoried dams are classified by size and hazard ratings. The size classification provides a relative description of small, medium or large, based on the storage capacity and height of the impounded water. The hazard classification relates to the potential for harm due to failure or misoperation of the dam; it does not relate to the current condition of the dam. The hazard classifications are defined as follows:

High Hazard – means a dam where failure or misoperation will result in a probable loss of human life.

Significant Hazard – means a dam where failure or misoperation results in no probable loss of human life but can cause major economic loss, disruption of lifeline facilities or impact other concerns detrimental to the public's health, safety or welfare.

Low Hazard – means a dam where failure or misoperation results in no probable loss of human life and low economic losses.

There are 17 high hazard dams, 41 significant hazard dams and 505 low hazard dams. The following chart illustrates the number of dams in each classification and a list of all the inventoried dams, sorted by town and river, is attached.



Hazard Classifications (Percent of Inventoried Dams)

Most of these hazard classifications were assigned in the late 1970's and early 1980's. However, due to additional development throughout the state in those areas downstream of dams, many of the classifications are no longer accurate. As indicated in the "Grants" section of this report, the Department

of Environmental Management (DEM) is continuing to utilize Federal Emergency Management Agency (FEMA) grants to obtain engineering services to update the hazard classifications.

<u>STATUTES</u>

As set forth in Rhode Island General Laws, Chapters 46-18 and 46-19, a dam owner has the responsibility for the safe operation of his/her dam, and is liable for the consequences of accidents or failures of the dam. In general, a dam owner is required to use *"reasonable care"* in the operation and maintenance of a dam. This responsibility includes the proper operation, maintenance, repair and rehabilitation of a dam, which are essential elements in preventing a dam failure.

The criteria governing the administration and enforcement of Rhode Island's Dam Safety Program are contained in the General Laws of Rhode Island, Chapter 46-19. DEM has the responsibility to cause to be inspected dams to determine their condition, to review and approve plans for construction or substantial alteration of a dam and to order the owner to make repairs or to take other necessary action to make the dam safe.

GOVERNOR'S TASK FORCE ON DAM SAFETY AND MAINTENANCE

In May 2000, Governor Almond issued Executive Order 00-6, *Creation of Dam Safety and Maintenance Task Force*. The Task Force was charged with developing recommendations for a comprehensive program of monitoring, maintenance and repairs that will enhance upkeep and safety of the dams in the State.

The Task Force, co-chaired by the Directors of DEM and of the RI Emergency Management Agency (RIEMA), was comprised of representatives of the RI Budget Office, the RI Clean Water Finance Agency, the Natural Resources Conservation Service, Public Works Directors for three Rhode Island municipalities, five dam associations, two dam owners, and four members of the General Assembly (not all General Assembly members were officially appointed to the Task Force).

The Task Force convened for 12 two hour sessions over a six month period, and finalized their recommendations in a report dated January 2001. The recommendations included legislative, regulatory, administrative and policy proposals designed to protect public safety, create an efficient approach to dam repairs and ensure a timely response should a community be threatened by a dam failure.

Although the proposed legislation developed by the Task Force was not enacted, DEM has identified a number of recommendations that can be implemented by regulations. In 2002, DEM began drafting regulations to incorporate those Task Force's recommendations that can be implemented within the framework of the existing statute. In 2003, the draft regulations were about 90% complete. In conjunction with draft Dam Safety Regulations, DEM has been drafting amendments to the Freshwater Wetlands Regulations to streamline approvals for dam repair.

As explained in the "*Statewide Inventory and Inspection Project*" section of this report, DEM is continuing to update the hazard classifications for all dams. We anticipate completing the hazard classifications in 2004, and at that point initiating promulgation of the Dam Safety Regulations.

PROFESSIONAL ASSOCIATIONS

Rhode Island has been a member of the Association of State Dam Safety Officials (ASDSO) since its inception in Denver, Colorado in 1984. ASDSO membership consists of state representatives along with corporate and individual members representing dam owners and professional engineering firms. ASDSO was formed to serve these initial functions:

- Improve efficiency and effectiveness of state dam safety programs;
- Foster public awareness;
- Facilitate inter-organizational, intergovernmental and interstate cooperation;
- Assist the dam safety community and provide a forum for the exchange of information;

- Provide representation of dam safety interests before state legislatures and before Congress; and
- Manage the association effectively through internal policies and procedures.

ASDSO has helped to improve dam safety in Rhode Island mainly through its sponsorship of regional dam safety workshops and its national annual conferences. In addition, various grants have provided funds for the purchase of computers, camera and video equipment and various types of field equipment to aid in the inspection and inventory of dams. These grant programs have also been supported, in part, by FEMA.



David King Farm Pond Dam (No. 594), Glocester

INSPECTION PROGRAM

Each dam's hazard classification determines the frequency of inspection. The higher the classification, the more frequently the inspection is conducted. A dam of any classification is also inspected upon request by the owner, a town/city official, or a person owning or representing property liable to damage from the dam in the event of failure.

The inspections performed by DEM are visual inspections and are conducted under a general inspection format based on guidelines established in 1976 by the United States Army Corps of Engineers (ACOE) for the National Program for the Inspection of (Non-Federal) Dams.

As part of each visual inspection, the condition of the major components of the dam are subjectively rated as *good*, *fair* or *poor*. The major components of a dam are the embankment, the spillway and the low level outlet. *Good* is defined as meeting minimum guidelines, where no irregularities are observed and the component appears to be maintained properly. *Fair* indicates a component which requires maintenance that has not led to the need for structural repairs (e.g., missing mortar in a masonry wall that has not yet caused displacement of the masonry units). *Poor* indicates a component that has deteriorated beyond a maintenance issue and requires major repair; the component no longer functions as it was originally intended (e.g., an inoperable low level outlet, a permanently blocked outlet, or an earthen embankment with extensive, deep rooted vegetation). A component rated as poor typically requires an engineering evaluation and extensive work to return it to proper order.

Following a visual inspection, a dam inspection report is prepared, identifying specific deficiencies and, when warranted, recommending corrective measures. A copy of the report is forwarded to the owner, with the expectation that the deficiencies will be corrected. However, unless DEM has determined that a

dam is unsafe, DEM can only recommend corrective measures, rather than require them. If a dam is determined to be unsafe, then DEM may order corrective actions.

ACTIVITIES IN 2003

INSPECTIONS

Statewide Inventory and Inspection Project

In June 2003, the Dam Safety Program began a project to inventory all dams in the state. This includes an inspection of any dam not previously inventoried that, in the opinion of the Dam Safety Engineer, may pose a threat to public safety or property in the event of its failure or misoperation, and inspection of any inventoried dam that has not been inspected in the past five years. The project began in the northern part of the state and is proceeding geographically to the south. Information on the location (latitude, longitude and town) of the dam and its height and general condition are collected. The project was about 25% complete in 2003 and is intended to be completed in the fall of 2004.

Those dams for which the hazard classification is questionable will be forwarded to an engineering consultant for evaluation of the classification (see *GRANTS* section of this report).

To date as part of this project, DEM inspected 155 dams; 35 of which (numbers 616 through 650) were not previously included in the DEM inventory. A list of the dams and their conditions follows:

City/Town	Dam No.	Dam Name	Embankment	Spillway	Low Level Outlet
Burrillville	1	Wallum	Good	Fair	Good
Burrillville	4	Pendergast Mill	Fair	Poor	Good
Burrillville	5	Green Shoddy Mill	Poor	Poor	Poor
Burrillville	6	Premier Mill	Poor	Poor	Poor
Burrillville	7	Graniteville Lower		Could Not Locate Da	Im
Burrillville	8	Harrisville	Good to poor	Fair	Fair
Burrillville	10	Mapleville	Good	Fair to poor	Good
Burrillville	11	American Mill	Poor	Poor	Poor
Burrillville	14	Akela	Fair	Fair	Unknown
Burrillville	27		Fair to poor	Fair	Poor
Burrillville	35	Gilleran	Fair to poor	Good	Poor
Burrillville	37	Oakland	Unknown	Fair	Unknown
Burrillville	39	Spring	Fair to poor	Fair	Not applicable
Burrillville	41	Nasonville	Not applicable	Fair	Poor
Burrillville	49	Tarkiln Mill	Poor	Fair to poor	Unknown
Burrillville	50	Tarkiln	Poor	Fair	Unknown
Burrillville	51	Nichols	Poor	Fair to poor	Unknown
Burrillville	54	Belair	Poor	Fair	Unknown
Burrillville	429	Knibb Farm		Aerial review	
Burrillville	481	Wakefield	Fair	Good	Poor
Burrillville	490	Barker Farm	Fair to poor	Fair	Good
Burrillville	506	Shields Farm		Aerial review	
Burrillville	524	Laferrier Farm	Fair	Not inspected	Unknown
Burrillville	565	Ross	Fair	Poor	Not applicable
Burrillville	633		Poor	Good	Unknown
Burrillville	634	Mercantum Farm	Fair	Not applicable	Unknown
Burrillville	638		Fair	Fair	Not applicable
Connecticut	554	Keach	Not ir	nspected – located in Co	onnecticut
Cumberland	74	Miscoe	Not inspected -	Viewed from distance of	due to inaccessibility
Cumberland	76	Ker-Anna	Fair to poor	Good to fair	Good
Cumberland	79	Rawson	Fair	Fair	Not applicable
Cumberland	80	Howard	Poor	Poor	Not applicable
Cumberland	81	Robin Hollow	Poor	Good to fair	Poor
Cumberland	297	Arnold Mill	Not applicable	Fair	Fair to poor
Cumberland	350	Duhallow	Poor	Poor	Not applicable
Cumberland	399			No Dam Present	••
Cumberland	616	Carl's Pond	Fair	Fair	Unknown
Cumberland	617		Good	Good	Not applicable
Cumberland	618		Not applicable	Poor	Not applicable
Cumberland	619		Not applicable	Good	Not applicable

City/Town	Dam No.	Dam Name	Embankment	Spillway	Low Level Outlet
Cumberland	620		Not applicable	Good	Not applicable
Foster	180	Hopkins Mill	Poor	Poor	Unknown
Foster	348	Hutchinson	Fair	Fair	Fair
Foster	349	Spear	Fair to poor	Fair	Poor
Foster	355	Brush Meadow	Good to fair	Good	Unknown
Foster	356	Lily	Poor	Fair	Poor
Foster	357	Hopkins Axe Factory	Poor	Unknown	Unknown
Foster	358	Cranston Fish & Game	Fair	Fair	Good
Foster	459	Knowles Farm	Poor	Fair	Unknown
Foster	502	Spencer Farm #1	Good to poor	Not inspected	Unknown
Foster	507	Gorham Farm	Fair	Good	Unknown
Foster	516	Hawkins Farm	Food to fair	Fair	Not applicable
Foster	518	Spencer Farm #2	Fair	Fair	Unknown
Foster	639	•	Fair	Fair	Good
Foster	640		Fair	Good	Not applicable
Foster	641		Fair to poor	Fair	Unknown
Foster	642		Poor	Fair	Not applicable
Glocester	21	Cherry Valley	Good to poor	Fair	Unknown
Glocester	24	Shingle Mill	Poor	Poor	Unknown
Glocester	25	Mowry	Fair	Fair	Unknown
Glocester	25	Valentine Mill	Not applicable	Poor	Unknown
Glocester	28	Steere's Sawmill	Fair to poor	Fair	Poor
	32			Fair	
Glocester		Snakeskin Stooro'o Lower	Fair to poor		Not applicable
Glocester	33	Steere's Lower	Poor	Poor	Poor
Glocester	52	Mowry-Paine	Fair	Fair	Poor
Glocester	352	Sandy Brook #1	Poor	Fair to poor	Unknown
Glocester	353	Sandy Brook #2	Fair	Fair	Not applicable
Glocester	354	Coomer	Poor	Unknown	Poor
Glocester	381	Sucker Brook Bridge	Fair	Good	Fair
Glocester	383	Peckham #1	Good to poor	Good	Not applicable
Glocester	384	Peckham #2	Poor	Fair	Unknown
Glocester	385	Peckham #3	Fair to poor	Fair	Poor
Glocester	386	Peckham #4	Fair	Fair	Fair
Glocester	392A	Factory Mutual Upper	Fair	Fair	Good
Glocester	392B	Factory Mutual Lower	Fair	Not applicable	Not applicable
Glocester	398	O'Reilly	Poor	Unknown	Unknown
Glocester	414	Thompson	Poor	Good	Good
Glocester	434	Davis Farm	Fair to poor	Fair	Unknown
Glocester	442	Mann	•	Aerial review	
Glocester	587	T. Wright Farm	Fair	Fair	Not applicable
Glocester	594	David King Farm	Good to poor	Fair	Unknown
Glocester	600	Mowry Meadow	Fair to poor	Fair	Fair
Glocester	635	. ,	Fair to poor	Good	Not applicable
Glocester	636	White Pond	Fair	Good	Good
Glocester	637		Fair	Good	Not applicable
Glocester	514, 586	Camp Aldersgate	Fair to poor	Fair	Unknown
Johnston	127	Belknap	Fair	Fair	Unknown
Johnston	310	Pocasset	Fair	Fair	Unknown
	422	Memorial Park	Poor		
Johnston				Fair	Not inspected
Johnston	645		Fair to poor	Fair	Unknown
Johnston	647	Maadar	Not applicable	Poor	Unknown
_incoln	86	Meader	Poor	Fair	Not inspected
_incoln	97	Butterfly	Poor	Fair	Unknown
incoln	98	Peace	Poor	Fair	Unknown
_incoln	99	Moffett Mill	Good	Fair	Fair to poor
Lincoln	390	Handy Lower	Not applicable	Fair	Poor
Lincoln	391	Handy Upper	Poor	Fair	Not applicable
Lincoln	408	Bridlewood	Fair to poor	Fair	Not applicable
Lincoln	420	Stump Hill		Dam Not Present	
Lincoln	465	Memorial Park	Poor	Poor	Not applicable
Lincoln	625		Good	Good	Unknown
Lincoln	626		Fair to poor	Unknown	Unknown

City/Town	Dam No.	Dam Name	Embankment	Spillway	Low Level Outlet
Lincoln	649		Fair to Poor	Not applicable	Not applicable
North Smithfield	53	O'Hara	Poor	Good to poor	Poor
North Smithfield	55	Pratt	Not applicable	Good	Not applicable
North Smithfield	67	Todd's		Could Not Locate Dar	m
North Smithfield	107	Primrose Lower	Poor	Poor	Unknown
North Smithfield	417	Mingola	Poor	Poor	Poor
North Smithfield	460	Gardner Farm		Could Not Locate Dar	m
North Smithfield	491	Winsor Farm	Fair	Poor	Fair
North Smithfield	534	Lapierre Farm		Could Not Locate Dar	m
North Smithfield	540	Fort Farm #2		Dam Not Present	
North Smithfield	631		Poor	Poor	Not applicable
North Smithfield	632		Fair	Fair	Fair
North Smithfield	418	Cesario	Poor	Poor	Unknown
Scituate	329	Burton	Poor	Poor	Poor
Scituate	330	Potterville	Poor	Unknown	Unknown
Scituate	344	Peabody Lower	Poor	Poor	Poor
Scituate	345	Jordan	Fair	Fair	Unknown
Scituate	351	Peeptoad	i un	Not A Dam	Children
Scituate	360	Horseshoe	Fair	Good	Unknown
Scituate	361	Pine Swamp #1	Poor	Fair	Unknown
Scituate	362	Pine Swamp #2	Poor	Not applicable	Not applicable
Scituate	363	Duck	Fair to Poor	Fair	Unknown
Scituate	364	Mathewson	Poor	Fair	Not applicable
Scituate	643	Mathewson	Poor	Fair	Unknown
Scituate	644		Fair	Good	Good
Scituate	646		Good to fair		
	648	Choostring Mill		Fair to poor	Not inspected Unknown
Scituate		Shoestring Mill	Fair to poor	Fair to poor	
Scituate	650	Teddy Dexter	Good	Good	Good
Smithfield	96	Gould	Fair	Fair	Not applicable
Smithfield	112	Greenville Mill	Poor	Unknown	Unknown
Smithfield	113	Knight Mill	Poor	Unknown	Unknown
Smithfield	114	Stillwater Mill	Poor	Unknown	Fair
Smithfield	116	Hopkins	Good to fair	Good	Unknown
Smithfield	117	Mowry	Poor	Fair	Unknown
Smithfield	119	Sebille	Poor	Fair to poor	Unknown
Smithfield	122	Granite Mill	Not applicable	Fair	Unknown
Smithfield	124	Reaper	Fair	Fair	Not applicable
Smithfield	125	Mountaindale	Poor	Good to fair	Unknown
Smithfield	128	Esmond Upper	Good	Good	Not applicable
Smithfield	129	Esmond Middle	Not applicable	Fair	Unknown
Smithfield	628		Poor	Poor	Unknown
Smithfield	629		Poor	Unknown	Unknown
Woonsocket	71	Jenckesville Lower	Not applicable	Poor	Unknown
Woonsocket	298	Jenkesville Upper	Poor	Fair	Unknown
Woonsocket	388	Cass Park	Not applicable	Fair to poor	Not applicable
Woonsocket	389	Sylvester	Fair to poor	Fair	Not applicable
Woonsocket	486	Social Park Lower	Good	Fair	Good
Woonsocket	621		Fair	Fair to poor	Unknown
Woonsocket	622		Not applicable	Fair	Fair
Woonsocket	623		Not applicable	Fair to poor	Not applicable
Woonsocket	624		Not applicable	Good	Not applicable
Woonsocket	630		Not applicable	Good	Fair

Aerial inspection Not applicable Not inspected Unknown

a review of 2003 aerial photographs was utilized to determine downstream conditions feature not present at this dam feature present but not visible for inspection feature could not be located and may or may not be present at this dam



Improperly vegetated embankment at T. Wright Farm Pond Dam (No. 587), Glocester

Requested Inspections

State law requires DEM to inspect any dam upon a written request by a person owning property that would be subject to harm resulting from failure of the dam, or by a city or town official concerned with loss of life or damage to a highway or bridge resulting from the failure. The following seven dams were inspected based on such requests or requests from some other concerned person:

City/Town	Dam No.	Dam Name	Hazard	Embankment	Spillway	Low Level Outlet
Coventry	177	Tiogue	Low	Fair	Fair	Good
Exeter	219	Boone	Low	Poor	Fair	Good
Exeter	240	Yorker Mill	Low	Fair to Poor	Good	Poor
Lincoln/ Cumberland	59	Manville	Significant	Not Applicable	Fair	Poor
North Providence	133	Allendale	Low	Fair	Good	Good
North Smithfield	48	Forestdale	Significant	Not Applicable	Fair	Poor
Pawtucket	294	Ten Mile Reservation	Low	Not Applicable	Fair	Poor

Not applicable feature not present at this dam

Dam number 177 (Tiogue) in Coventry has been an ongoing concern to DEM since 1999. Following Hurricane Floyd, a neighborhood association's call about the safety of the dam prompted a DEM inspection to determine if the dam, which is owned or operated by three separate parties, was safe. In July 2000, DEM determined that the condition of the spillway was inadequate and the dam was unsafe. DEM then issued an informal enforcement action against the two owners requiring the spillway be returned to its original condition.

The investigation continued through 2001. An engineer retained by one of the owners stated that in order for the spillway to be returned to its original condition, the area downstream of the spillway would have to be modified to safely accommodate the flow.

In 2002, due to lack of progress, DEM and the Attorney General's Office filed a complaint in Superior Court asking the court to order the owners to repair the spillway. Without proceeding to a court hearing, the parties attempted to negotiate a resolution, but these negotiations were unsuccessful.

In 2003, the Town of Coventry purchased the property downstream of the spillway and restored the spillway to the original condition. The channel downstream of the spillway must be restored to the original condition to fully resolve this matter.

Dam number 219 (Boone) in Exeter was inspected following an observation made by one of the owners of a sediment laden flow of water through the downstream stone face of the earthen dam, in the area of the low level outlet. The owner quickly contacted an engineering consultant who recommended an immediate lowering of the impoundment until the flow ceased, in order to mitigate safety concerns. The engineering consultant later discovered large voids in the embankment and the impoundment was lowered further. Repair plans were submitted to DEM, with work expected to commence in 2004.

Dam number 240 (Yorker Mill) in Exeter was originally inspected in 2000, following a request by one of the owners, whose business is located in a former mill building located immediately downstream of a section of embankment. The owner noted an increase in seepage through the earthen embankment and retained an engineer who recommended that the impoundment be immediately lowered. In 2001, the owners installed siphons to lower the impoundment and reconstructed the concrete crest of the spillway. In 2002, the spillway was inspected and the seepage was not present. In 2003, the owner repaired the upstream face of the embankment by adding fill and stone erosion protection. In addition, the owner of another section of embankment planned to cut vegetation and fill erosion, and an on site meeting/inspection was performed to review the proposed work.

Dam number 59 (Manville) in Lincoln/Cumberland was inspected following a concern with bubbling observed from the base of the spillway. This is a run of the river dam at which water has always been observed to be flowing over the spillway. Although the spillway could not be observed in a dry condition, the bubbling appeared to be the natural rolling motion of the water and was not a safety concern.

Dam number 133 (Allendale) in North Providence was inspected based on a complaint of a lower than normal impoundment. The inspection revealed an open low level outlet. The impoundment was lowered for several months to perform work on contaminated sediment at a Superfund Site located in the impoundment.

Dam number 48 (Forestdale) in North Smithfield was inspected following a concern that the top of the spillway was deteriorating. The wooden caplogs were originally about 12 inches high on the crest of the spillway. Lack of maintenance resulted in deterioration and, along different sections of the spillway, the caplogs were either displaced or no longer present. The remainder of the stone faced spillway appeared to be well aligned and did not present a safety concern.

Dam number 294 (Ten Mile Reservation) in Pawtucket was inspected based on a complaint that the dam was failing. Some areas of the concrete dam were badly deteriorated, most notably the training wall downstream of the spillway, which allowed water to be present on the wrong side. However, the portions of the dam which actually created the impoundment, although not well maintained, did not appear to be of immediate concern of failure.

High Hazard Dam Inspections

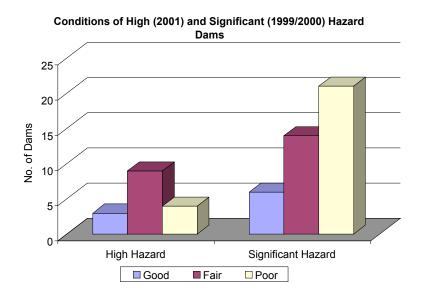
The high hazard dams were last inspected in 2001 and are scheduled to be inspected in 2004.

Significant Hazard Dam Inspections

The significant hazard dams were last inspected in 1999 and 2000.

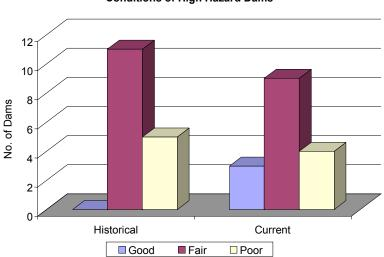
Conditions Of High And Significant Hazard Dams

A summary chart of the current conditions of the high and significant hazard dams follows. This summary is based on inspections conducted in 1999 through 2001.



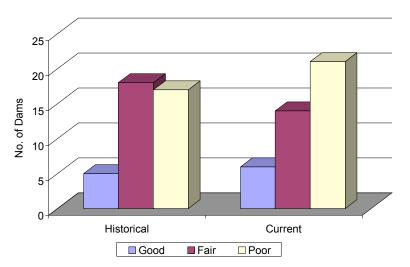
It is abundantly clear that the majority of the high and significant hazard dams are in need of maintenance and repair to return them to good condition. The 2001 Dam Safety Task Force Final Report clearly addresses this potentially hazardous situation.

DEM has reviewed historical inspection reports for high and significant hazard dams. The majority of the historical data was taken from the last 20 years. These conditions, compared to current conditions, are summarized in the following two charts:



Conditions of High Hazard Dams

Conditions of Significant Hazard Dams



The charts illustrate general trends of improving conditions of the high hazard dams and deteriorating conditions for the significant hazard dams. Many of these significant hazard dams will likely be reclassified as either low or high hazard dams through DEM's ongoing classification assessment.

<u>GRANTS</u>

During 2000 through 2002, DEM received a FEMA National Dam Safety Program 3-year grant totaling \$144,278. During 2002, a contract for \$55,143 was awarded to an engineering consultant to provide hazard classification assessments for 68 dams. A final review of the reports for these assessments has been completed; a final report is being prepared and is expected to be submitted in early 2004. We expect this report will be of significant interest to dam owners and municipalities. In 2003, this contract was increased by \$30,818, to assess an additional 38 dams. Selection of the dams to be assessed is ongoing and is being coordinated with the *Statewide Inventory and Inspection Project* discussed above.

Also in 2003, DEM's Dam Safety Program made the following purchases: a Honda Civic Hybrid (gasoline/electric) automobile, aerial photographs of the state, a handheld global positioning system (GPS) unit, computer hardware, camera accessories, and an office copy machine and printer. All of these items will assist with the inventory and inspection of dams.

In 2003, DEM applied for a 3-year FEMA grant for the 2003 to 2005 period, totaling \$118,965, and received a \$39,655 award for the first year. The money will be used to retain engineering services to perform detailed dam break analyses, including spillway capacity calculations and inundation mapping of sufficient detail to allow development of emergency action plans, for selected high hazard dams.

DEM OWNED DAM REPAIRS

DEM continued to move forward under its Capital Development Projects program, undertaking the engineering evaluation, design and reconstruction at the following DEM owned dams:

Dam No.	Dam Name	City/Town	Hazard
108	Stillwater	Smithfield	High

In 1999, DEM retained engineering services to perform an evaluation of dam number 108 (Stillwater). In May 2001, a \$250,000 contract was awarded for the design of repairs to the dam. The design was completed in 2003 and the project will be publicly advertised for bidders in 2004. The engineer's estimated construction cost is \$2.7 million.



Spillway at Spear Pond Dam (No. 349), Foster

PROGRAM SHORTCOMINGS

STAFFING

Currently, the Dam Safety Program has a staff of 1.1 full time equivalents, consisting of one full time engineer/inspector and 0.1 administrative/clerical. To successfully meet the requirements of the current statute, DEM estimates one additional full time engineer/inspector is necessary.

FINANCIAL ASSISTANCE FOR REPAIRS

The Governor's Dam Safety and Maintenance Task Force concluded that repairs to bring all Rhode Island dams up to current safety standards could average as much as \$800,000 per dam. Unfortunately, the state is not able to offer any financial assistance for these repairs. In many cases, the costs are so overwhelming that even if the state were to offer a repair loan, the owner could not afford to repay it. Creative financial assistance will be a key element for improving the condition of dams in the state.

INSPECTION LIMITATIONS

By law, DEM is required to cause to be inspected all the dams in the state. However, the visual inspections performed by the Dam Safety Program do not involve full engineering analyses of the structural integrity of dams. DEM does not have the staff nor the financial resources to ensure that such inspections are completed. Although a visual inspection can provide indicators of underlying problems, an engineering analysis is needed to fully assess the condition of the dam.

REGULATIONS / TECHNICAL GUIDANCE DOCUMENTS

DEM has not promulgated dam safety regulations, nor does it have technical guidance documents for distribution to all dam owners. Both of these documents would help the regulated community and consultants understand what is expected of a dam owner. As noted previously, DEM has been developing comprehensive regulations to address recommendations of the Governor's Task Force on Dam Safety and Maintenance.

This completes the activities performed in 2003. For further information on the Dam Safety Program please contact David Chopy at 222-1360.

TOWN	RIVER	DAM NAME	STATE	ID HAZARD
BARRINGTON	MUSSACHUCK CREEK	RHODE ISLAND COUNTRY CLUB POND	592	LOW
BARRINGTON	MUSSACHUCK CREEK - TR	ECHO LAKE	1	LOW
BRISTOL	UNNAMED STREAM	STATE STREET POND	409	LOW
	ALDRICH BROOK	LAPIERRE FARM POND	534	LOW
BURRILLVILLEBURRILLVILLE	BRANCH RIVER BRANDY BROOK	OAKLAND POND PASCOAG RESERVOIR UPPER	037	LOW
BURRILLVILLE	CHEPACHET RIVER	GILLERAN POND	016	LOW
BURRILLVILLE	CHEPACHET RIVER	MAPLEVILLE POND	010	LOW
BURRILLVILLE	CLEAR RIVER	GREEN SHODDY MILL POND	005	LOW
BURRILLVILLE	CLEAR RIVER	PREMIER MILL POND	006	LOW
BURRILLVILLE	CLEAR RIVER	PRENDERGAST MILL POND	004	LOW
BURRILLVILLE	CLEAR RIVER	WALLUM LAKE	001	LOW
BURRILLVILLE	CLEAR RIVER	WILSON RESERVOIR	003	LOW
BURRILLVILLE	CLEAR RIVER - TR	BARKER FARM POND	490	LOW
BURRILLVILLE	CLEAR RIVER - TR	LAFERRIER FARM POND	524	LOW
BURRILLVILLE	CLEAR RIVER - TR	ROSS POND	565	LOW
BURRILLVILLE	HERRING BROOK	SPRING LAKE	039	LOW
BURRILLVILLE	LEESON BROOK	BUCK HILL POND	496	LOW
BURRILLVILLE	LELAND BROOK - TR	SHIELDS FARM POND	506	LOW
BURRILLVILLE	PASCOAG RIVER	AKELA POND	014	LOW
BURRILLVILLE	PASCOAG RIVER	AMERICAN MILL POND	011	LOW
BURRILLVILLE	PASCOAG RIVER	GRANITEVILLE POND LOWER	007	LOW
	PASCOAG RIVER		008	LOW
BURRILLVILLE BURRILLVILLE	PASCOAG RIVER PASCOAG RIVER - TR	UNION MILL POND KNIBB FARM POND	015 429	LOW
BURRILLVILLE	ROUNDTOP BROOK	LITTLE ROUNDTOP POND	501	LOW
BURRILLVILLE	ROUNDTOP BROOK	ROUND TOP POND	042	LOW
BURRILLVILLE	SUCKER BROOK	SUCKER POND	042	LOW
BURRILLVILLE	TARKILN BROOK	TARKILN POND	050	LOW
BURRILLVILLE	TARKILN BROOK - TR	WOONSOCKET SPORTSMEN'S CLUB POND	463	LOW
BURRILLVILLE	TROUT POND BROOK	TROUT POND	036	LOW
BURRILLVILLE	UNNAMED STREAM	BLACK HUT POND	512	LOW
BURRILLVILLE		RICHARDSON MARSH	604	LOW
BURRILLVILLE			633	
BURRILLVILLE		MERCANTUM FARM POND	634	
BURRILLVILLE			638	
CENTRAL FALLS	ABBOTT RUN	ROBIN HOLLOW POND	081	LOW
CENTRAL FALLS / CUMBERLAND	BLACKSTONE RIVER	VALLEY FALLS POND	063	SIGNIFICANT
CENTRAL FALLS / PAWTUCKET	BLACKSTONE RIVER	CENTRAL FALLS	064	SIGNIFICANT
CHARLESTOWN	CEDAR SWAMP BROOK	GOBEILLE POND	487	LOW
CHARLESTOWN	CEDAR SWAMP BROOK	INDIAN CEDAR SWAMP	279	LOW
CHARLESTOWN CHARLESTOWN	CEDAR SWAMP BROOK	OLAF FARM POND MCLEOD FARM POND	493	LOW
CHARLESTOWN	PASQUISET BROOK - TR PAWCATUCK RIVER	CAROLINA POND	252	LOW
CHARLESTOWN	POQUIANT BROOK - TR	BURLINGAME RESERVATION	423	LOW
CHARLESTOWN	POQUIANT BROOK - TR	CLAUSEN FARM POND	457	LOW
CHARLESTOWN	UNNAMED STREAM	KING TOM POND	576	LOW
CONNECTICUT	KEACH BROOK	KEACH POND	554	LOW
COVENTRY	BEAR BROOK	SNOW FARM POND	477	LOW
COVENTRY	BEAR BROOK - TR	ANDERSON FARM POND	433	LOW
COVENTRY	BIG RIVER - TR	MANNI FARM POND	495	LOW
COVENTRY	BLACK ROCK BROOK	PEARCE POND	371	LOW
COVENTRY	BLACK ROCK BROOK - TR	BLACK ROCK ICE POND	370	LOW
COVENTRY	BOYD BROOK	SALISBURY POND LOWER	376	LOW
COVENTRY	BOYD BROOK	SALISBURY POND UPPER	375	LOW
COVENTRY	BUCKS HORN BROOK	NYE FARM POND	500	LOW
COVENTRY	MCCUSTER BROOK	HAVENS POND	377	LOW
COVENTRY	MCCUSTER BROOK	MCCUSTER POND LOWER	378	LOW
COVENTRY	MCCUSTER BROOK	MCCUSTER POND UPPER	379	LOW
		SPRING LAKE	178	LOW
COVENTRY		LUTHER FARM POND	517	LOW
COVENTRY COVENTRY	MOOSUP RIVER - TR NORTHRUP BROOK	NEWMAN FARM POND MIDDLE POND	543 187	LOW
COVENTRY	NORTHRUP BROOK	SEARLES CAPWELL POND	187	LOW
COVENTRY	NORTHRUP BROOK	UPPER POND	186	LOW
COVENTRY	PAWTUXET RIVER - NORTH BRANCH		158	SIGNIFICANT
COVENTRY	PAWTUXET RIVER - NORTH BRANCH		157	SIGNIFICANT
COVENTRY	PAWTUXET RIVER - SOUTH BRANCH		194	LOW
COVENTRY	PAWTUXET RIVER - SOUTH BRANCH		167	HIGH
COVENTRY	PAWTUXET RIVER - SOUTH BRANCH		498	LOW
COVENTRY	PAWTUXET RIVER - SOUTH BRANCH		152	SIGNIFICANT
COVENTRY	PAWTUXET RIVER - SOUTH BRANCH		195	LOW
COVENTRY	PAWTUXET RIVER - SOUTH BRANCH		151	SIGNIFICANT
COVENTRY	PAWTUXET RIVER - SOUTH BRANCH		153	SIGNIFICANT
COVENTRY	PINE SWAMP BROOK	OLNEY-MATHEWSON MILL POND	380	LOW
COVENTRY	POOR FARM BROOK	POOR FARM POND	374	LOW
COVENTRY	QUIDNICK BROOK	COVENTRY CENTER POND	190	LOW
COVENTRY	QUIDNICK BROOK	COVENTRY CENTER POND LOWER	191	LOW
COVENTRY	QUIDNICK BROOK	COVENTRY RESERVOIR	176	LOW
COVENTRY	QUIDNICK BROOK	QUIDNICK RESERVOIR	175	LOW
COVENTRY	QUIDNICK BROOK - TR	LONGRIDGE WILDLIFE MARSH #1	529	LOW
COVENTRY	QUIDNICK BROOK - TR	LONGRIDGE WILDLIFE MARSH #2	528	LOW
	QUIDNICK BROOK - TR	RUSACK FARM POND	503	LOW
	ROARING BROOK	ARNOLD POND	561 593	LOW
COVENTRY COVENTRY	ROARING BROOK ROARING BROOK	GREAT GRASS POND WHITFORD	593	LOW

COVENTRY	TIOGUE RIVER - TR	ROPEWALK POND	083	LOW
COVENTRY	WARWICK BROOK	WATERMAN POND	563	LOW
COVENTRY CRANSTON	CEDAR SWAMP BROOK - TR	CARBUNCLE DELFINO'S POND	606 333	LOW
CRANSTON	CLARKE BROOK	CLARKE'S POND LOWER	372	LOW
CRANSTON	CLARKE BROOK	CLARKE'S POND UPPER	373	LOW
CRANSTON	CLARKE BROOK	CURRAN LOWER RESERVOIR	198	SIGNIFICANT
CRANSTON	CLARKE BROOK	CURRAN UPPER RESERVOIR	166	SIGNIFICANT
CRANSTON CRANSTON	FENNER BROOK FURNACE HILL BROOK	STONE POND POWERS POND	320 342	LOW
CRANSTON	FURNACE HILL BROOK	SARGENT'S POND	341	LOW
CRANSTON	FURNACE HILL BROOK	WOOD'S MILL POND	343	LOW
CRANSTON	LIPPITT BROOK	FEDOROWICZ FARM POND	505	LOW
CRANSTON	MASHAPAUG BROOK	BELLEFONTE POND	299	LOW
CRANSTON	MASHAPAUG BROOK	FENNER POND	301	LOW
CRANSTON CRANSTON	MASHAPAUG BROOK MESHANTICUT BROOK	SPECTACLE POND ANGELL'S POND	173 339	LOW
CRANSTON	MESHANTICUT BROOK	ARROW LAKE #1	335	LOW
CRANSTON	MESHANTICUT BROOK	ARROW LAKE #2	336	LOW
CRANSTON	MESHANTICUT BROOK	COLVIN POND	338	LOW
CRANSTON	MESHANTICUT BROOK	JUDGE FARM POND	461	LOW
CRANSTON	MESHANTICUT BROOK	MESHANTICUT PARK POND	340	LOW
CRANSTON	MESHANTICUT BROOK	R.I. PRINTWORKS POND MARSELLA FARM POND	337 510	LOW
CRANSTON CRANSTON	MESHANTICUT BROOK - TR POCASSET RIVER	CRANSTON BRAID MILL POND	199	LOW
CRANSTON	POCASSET RIVER	CRANSTON PRINT WORKS POND	172	HIGH
CRANSTON	RANDALL BROOK - TR	FERRY POND	326	LOW
CUMBERLAND	ABBOTT RUN	HAPPY HOLLOW POND	082	SIGNIFICANT
CUMBERLAND	ABBOTT RUN	ARNOLD MILL POND	297	LOW
	ABBOTT RUN	HOWARD POND	080	LOW
	ABBOTT RUN	PAWTUCKET RESERVOIR	078	HIGH
CUMBERLAND CUMBERLAND	ABBOTT RUN ABBOTT RUN - TR	RAWSON POND CRANBERRY BOG- VERIFY	079 399	LOW
CUMBERLAND	ABBOTT RUN - TR	THORNLEY FARM POND	427	LOW
CUMBERLAND	BURNT SWAMP BROOK	DIAMOND HILL RESERVOIR	077	HIGH
CUMBERLAND	BURNT SWAMP BROOK	DUHALLOW POND	350	LOW
CUMBERLAND	BURNT SWAMP BROOK	KER-ANNA POND	076	LOW
CUMBERLAND	MISCOE BROOK	MISCOE LAKE	074	LOW
CUMBERLAND CUMBERLAND		CARL'S POND	616	
CUMBERLAND			618	
CUMBERLAND			619	
CUMBERLAND			620	
CUMBERLAND / LINCOLN	BLACKSTONE RIVER	ASHTON	061	LOW
CUMBERLAND / LINCOLN	BLACKSTONE RIVER	MANVILLE	059	SIGNIFICANT
CUMBERLAND / LINCOLN	BLACKSTONE RIVER	PRATT	062	SIGNIFICANT
CUMBERLAND / LINCOLN EAST GREENWICH	BLACKSTONE RIVER	ALBION FRENCHTOWN PARK POND #1	060	SIGNIFICANT
EAST GREENWICH	FRENCHTOWN BROOK	HANNAH FARM POND	492	LOW
EAST GREENWICH	FRY BROOK	KROIAN FARM POND	541	LOW
EAST GREENWICH	MASKERCHUGG RIVER	GREENWICH BLEACHERY POND	403	SIGNIFICANT
EAST GREENWICH	MASKERCHUGG RIVER	LAS BRISAS PARK POND	515	LOW
EAST GREENWICH	MASKERCHUGG RIVER	PAINE'S POND	589	LOW
EAST GREENWICH	MASKERCHUGG RIVER - TR	GALE FARM POND LOWER	432	LOW
	MASKERCHUGG RIVER - TR	GALE FARM POND UPPER	432	LOW
EAST GREENWICH EAST GREENWICH / NORTH KINGSTOV		SCHOLEFIELD POND OLD FORGE MILL POND	296	LOW
EAST PROVIDENCE	RUNNINS RIVER	STANDARD OIL POND	410	LOW
EAST PROVIDENCE	SEEKONK RIVER - TR	BLACKSTONE VALLEY SEWER COMM. PD.	446	LOW
EAST PROVIDENCE	TEN MILE RIVER	CENTRAL POND	404	LOW
EAST PROVIDENCE	TEN MILE RIVER	HUNTS MILL POND VERIFY	405	LOW
	TEN MILE RIVER	JAMES V TURNER RESERVOIR	407	HIGH
EAST PROVIDENCE		OMEGA POND WILLETT POND LOWER	406 591	LOW
EAST PROVIDENCE EAST PROVIDENCE	WILLETT BROOK WILLETT BROOK	WILLETT POND LOWER	590	LOW
EXETER	BEAVER RIVER	JAMES POND	231	LOW
EXETER	BREAKHEART BROOK	BREAKHEART POND	214	LOW
EXETER	BREAKHEART BROOK	FROSTY HOLLOW POND	469	LOW
		SLOCUM RESERVOIR	239	LOW
EXETER	CHIPUXET RIVER			
EXETER	CHIPUXET RIVER	YORKER MILL POND	240	LOW
EXETER EXETER	CHIPUXET RIVER FISHERSVILLE BROOK	YORKER MILL POND GRINNELL LOWER POND	242	LOW
EXETER EXETER EXETER	CHIPUXET RIVER FISHERSVILLE BROOK FISHERSVILLE BROOK	Yorker Mill Pond Grinnell Lower Pond Grinnell Upper Pond - Verify	242 241	LOW LOW
EXETER EXETER	CHIPUXET RIVER FISHERSVILLE BROOK	YORKER MILL POND GRINNELL LOWER POND	242	LOW
EXETER EXETER EXETER EXETER	CHIPUXET RIVER FISHERSVILLE BROOK FISHERSVILLE BROOK LOCKE BROOK	YORKER MILL POND GRINNELL LOWER POND GRINNELL UPPER POND - VERIFY GRINNEL'S SAWMILL POND	242 241 400	LOW LOW LOW
EXETER EXETER EXETER EXETER EXETER EXETER EXETER EXETER	CHIPUXET RIVER FISHERSVILLE BROOK FISHERSVILLE BROOK LOCKE BROOK LOCKE BROOK LOCKE BROOK PARRISS BROOK	YORKER MILL POND GRINNELL LOWER POND GRINNELL UPPER POND - VERIFY GRINNEL'S SAWMILL POND METCALF WILDLIFE MARSH SHERMAN SHINGLE MILL POND PRATT POND	242 241 400 527 244 205	LOW LOW LOW LOW LOW LOW
EXETER EXETER EXETER EXETER EXETER EXETER EXETER EXETER EXETER	CHIPUXET RIVER FISHERSVILLE BROOK FISHERSVILLE BROOK LOCKE BROOK LOCKE BROOK LOCKE BROOK PARRISS BROOK QUEEN RIVER	YORKER MILL POND GRINNELL LOWER POND GRINNELL LOWER POND - VERIFY GRINNEL'S SAWMILL POND METCALF WILDLIFE MARSH SHERMAN SHINGLE MILL POND PRATT POND EDWARD'S POND	242 241 400 527 244 205 238	LOW LOW LOW LOW LOW LOW LOW
EXETER EXETER EXETER EXETER EXETER EXETER EXETER EXETER EXETER EXETER	CHIPUXET RIVER FISHERSVILLE BROOK FISHERSVILLE BROOK LOCKE BROOK LOCKE BROOK LOCKE BROOK PARRISS BROOK QUEEN RIVER QUEEN RIVER - TR	YORKER MILL POND GRINNELL LOWER POND GRINNELL UPPER POND - VERIFY GRINNEL'S SAVWILL POND METCALF WILDLIFE MARSH SHERMAN SHINGLE MILL POND PRATT POND EDWARD'S POND WARWICK SPORTSMEN'S ASSOC. POND	242 241 400 527 244 205 238 448	LOW LOW LOW LOW LOW LOW LOW LOW
EXETER EXETER EXETER EXETER EXETER EXETER EXETER EXETER EXETER EXETER EXETER	CHIPUXET RIVER FISHERSVILLE BROOK FISHERSVILLE BROOK LOCKE BROOK LOCKE BROOK LOCKE BROOK PARRISS BROOK QUEEN RIVER QUEEN RIVER ROARING BROOK	YORKER MILL POND GRINNELL LOWER POND GRINNELL UPPER POND - VERIFY GRINNELL'S SAWMILL POND METCALF WILDLIFE MARSH SHERMAN SHINGLE MILL POND PRATT POND EDWARD'S POND WARWICK SPORTSMEN'S ASSOC. POND AUSTIN FARM POND	242 241 400 527 244 205 238 448 218	LOW LOW LOW LOW LOW LOW LOW LOW LOW
EXETER EXETER EXETER EXETER EXETER EXETER EXETER EXETER EXETER EXETER EXETER EXETER EXETER	CHIPUXET RIVER FISHERSVILLE BROOK FISHERSVILLE BROOK LOCKE BROOK LOCKE BROOK LOCKE BROOK PARRISS BROOK QUEEN RIVER QUEEN RIVER - TR ROARING BROOK ROARING BROOK	YORKER MILL POND GRINNELL LOWER POND GRINNELL UPPER POND - VERIFY GRINNELL'S SAWMILL POND METCALF WILDLIFE MARSH SHERMAN SHINGLE MILL POND PRATT POND EDWARD'S POND WARWICK SPORTSMEN'S ASSOC. POND AUSTIN FARM POND AUSTIN UPPER POND	242 241 400 527 244 205 238 448 218 382	LOW LOW LOW LOW LOW LOW LOW LOW LOW LOW
EXETER EXETER EXETER EXETER EXETER EXETER EXETER EXETER EXETER EXETER EXETER EXETER EXETER EXETER EXETER	CHIPUXET RIVER FISHERSVILLE BROOK FISHERSVILLE BROOK LOCKE BROOK LOCKE BROOK LOCKE BROOK QUEEN RIVER QUEEN RIVER QUEEN RIVER - TR ROARING BROOK ROARING BROOK	YORKER MILL POND GRINNELL LOWER POND GRINNELL UPPER POND - VERIFY GRINNELL'S SAWMILL POND METCALF WILDLIFE MARSH SHERMAN SHINGLE MILL POND PRATT POND EDWARD'S POND WARWICK SPORTSMEN'S ASSOC. POND AUSTIN FARM POND	242 241 400 527 244 205 238 448 218	LOW LOW LOW LOW LOW LOW LOW LOW LOW
EXETER EXETER EXETER EXETER EXETER EXETER EXETER EXETER EXETER EXETER EXETER EXETER EXETER	CHIPUXET RIVER FISHERSVILLE BROOK FISHERSVILLE BROOK LOCKE BROOK LOCKE BROOK LOCKE BROOK PARRISS BROOK QUEEN RIVER QUEEN RIVER - TR ROARING BROOK ROARING BROOK	YORKER MILL POND GRINNELL LOWER POND GRINNELL UPPER POND - VERIFY GRINNEL'S SAWMILL POND METCALF WILDLIFE MARSH SHERMAN SHINGLE MILL POND PRATT POND EDWARD'S POND WARWICK SPORTSMEN'S ASSOC. POND AUSTIN FARM POND AUSTIN UPPER POND BARBERVILLE MILL POND	242 241 400 527 244 205 238 448 218 382 220	LOW LOW LOW LOW LOW LOW LOW LOW LOW LOW
EXETER EXETER EXETER EXETER EXETER EXETER EXETER EXETER EXETER EXETER EXETER EXETER EXETER EXETER EXETER EXETER EXETER	CHIPUXET RIVER FISHERSVILLE BROOK FISHERSVILLE BROOK LOCKE BROOK LOCKE BROOK LOCKE BROOK PARRISS BROOK QUEEN RIVER QUEEN RIVER QUEEN RIVER ROARING BROOK ROARING BROOK ROARING BROOK ROARING BROOK SODOM BROOK	YORKER MILL POND GRINNELL LOWER POND GRINNELL UPPER POND - VERIFY GRINNELL'S SAWMILL POND METCALF WILDLIFE MARSH SHERMAN SHINGLE MILL POND PRATT POND EDWARD'S POND WARWICK SPORTSMEN'S ASSOC. POND AUSTIN FARM POND AUSTIN UPPER POND BARBERVILLE MILL POND BOONE LAKE BROWNING MILL POND DOLLY POND	242 241 400 527 244 205 238 448 218 382 220 219 221 243	LOW LOW LOW LOW LOW LOW LOW LOW LOW LOW
EXETER EXETER	CHIPUXET RIVER FISHERSVILLE BROOK FISHERSVILLE BROOK LOCKE BROOK LOCKE BROOK LOCKE BROOK QUEEN RIVER QUEEN RIVER QUEEN RIVER QUEEN RIVER QUEEN RIVER QUEEN RIVER QUEEN RIVER ROARING BROOK ROARING BROOK ROARING BROOK ROARING BROOK SODOM BROOK SODOM BROOK	YORKER MILL POND GRINNELL LOWER POND GRINNELL UPPER POND - VERIFY GRINNEL'S SAWMILL POND METCALF WILDLIFE MARSH SHERMAN SHINGLE MILL POND PRATT POND EDWARD'S POND WARWICK SPORTSMEN'S ASSOC. POND AUSTIN FARM POND AUSTIN UPPER POND BARBERVILLE MILL POND BOONE LAKE BROWNING MILL POND DOLLY POND HALLVILLE POND	242 241 400 527 244 205 238 448 218 382 220 219 221 243 571	LOW LOW LOW LOW LOW LOW LOW LOW LOW LOW
EXETER EXETER	CHIPUXET RIVER FISHERSVILLE BROOK FISHERSVILLE BROOK LOCKE BROOK LOCKE BROOK LOCKE BROOK PARRISS BROOK QUEEN RIVER QUEEN RIVER QUEEN RIVER ROARING BROOK ROARING BROOK ROARING BROOK ROARING BROOK SODOM BROOK	YORKER MILL POND GRINNELL LOWER POND GRINNELL UPPER POND - VERIFY GRINNELL'S SAWMILL POND METCALF WILDLIFE MARSH SHERMAN SHINGLE MILL POND PRATT POND EDWARD'S POND WARWICK SPORTSMEN'S ASSOC. POND AUSTIN FARM POND AUSTIN UPPER POND BARBERVILLE MILL POND BOONE LAKE BROWNING MILL POND DOLLY POND	242 241 400 527 244 205 238 448 218 382 220 219 221 243	LOW LOW LOW LOW LOW LOW LOW LOW LOW LOW

EXETER		BARBERVILLE MILL LOWER	603	LOW
EXETER		RODMAN SAWMILL POND	237	LOW
FOSTER	DOLLY BROOK	LILY POND	356	LOW
FOSTER	DOLLY COLE BROOK	CRANSTON FISH & GAME ASSOC. POND	358	LOW
FOSTER	DOLLY COLE BROOK - TR	HOPKINS AXE FACTORY POND	357	LOW
FOSTER	HEMLOCK BROOK	GORHAM FARM POND	507	LOW
FOSTER	HEMLOCK BROOK	SPEAR POND	349	LOW
FOSTER	MOOSUP RIVER - TR	GORHAM, N. FARM POND	526	LOW
FOSTER	MOOSUP RIVER - TR	HARRINGTON FARM POND	489	LOW
FOSTER	MOOSUP RIVER - TR	MANTON SPORTSMEN'S CLUB POND	453	LOW
FOSTER	MOOSUP RIVER - TR	PORTER POND	564	LOW
FOSTER	PAINE BROOK	HUTCHINSON POND	348	LOW
FOSTER	PAINE BROOK - TR	SPENCER FARM POND #1	502	LOW
FOSTER	PONAGANSET RIVER	HOPKINS MILL POND	180	LOW
FOSTER	PONAGANSET RIVER - TR	SPENCER FARM POND #2	518	LOW
FOSTER	QUADUCK BROOK - TR	KNOWLES FARM POND	459	LOW
FOSTER	SHIPPEE BROOK	YOUNG'S POND	347	LOW
FOSTER	TURKEY MEADOW BROOK	HEBERT FARM POND	522	LOW
FOSTER	WEST MEADOW BROOK - TR	BASSETT FARM POND	478	LOW
			1	
FOSTER	WESTCONNAUG BROOK	WESTCONNAUG RESERVOIR	163	HIGH
FOSTER	WILBUR HOLLOW BROOK - TR	HAWKINS FARM POND	516	LOW
FOSTER			639	
FOSTER			640	_
FOSTER			641	
FOSTER			642	
GLOCESTER	BRANDY BROOK	BURLINGAME RESERVOIR LOWER	017	LOW
GLOCESTER	BRANDY BROOK	BURLINGAME RESERVOIR UPPER	018	SIGNIFICANT
GLOCESTER	BRANDY BROOK	SWEET'S MILL POND	019	LOW
GLOCESTER	CADY BROOK	DURFEE HILL WILDLIFE MARSH #2	499	LOW
GLOCESTER	CHEPACHET RIVER	CHERRY VALLEY POND	021	LOW
GLOCESTER	CHEPACHET RIVER	KEECH POND	022	LOW
GLOCESTER	CHEPACHET RIVER	MOWRY POND	025	LOW
GLOCESTER	CHEPACHET RIVER	SMITH + SAYLES RESERVOIR	023	LOW
GLOCESTER	CHEPACHET RIVER	STEERE'S POND LOWER	033	LOW
GLOCESTER	CHEPACHET RIVER	VALENTINE MILL POND	026	LOW
GLOCESTER	CHEPACHET RIVER - TR	WRIGHT, T. FARM POND	587	LOW
GLOCESTER	MARY BROWN BROOK	BOWDISH RESERVOIR	566	HIGH
GLOCESTER	MARY BROWN BROOK	CLARKVILLE POND	556	SIGNIFICANT
GLOCESTER	MARY BROWN BROOK	HAWKINS POND	555	LOW
GLOCESTER	MARY BROWN BROOK	LAKE WASHINGTON	401	LOW
GLOCESTER	MARY BROWN BROOK	WILBUR POND	572	LOW
GLOCESTER	MOSQUITOHAWK BROOK	CAMP ALDERSGATE POND	586	LOW
GLOCESTER	MOSQUITOHAWK BROOK - TR	LAKE ALDERSGATE	514	LOW
GLOCESTER	PAINE BROOK	MOWRY-PAINE POND	052	LOW
GLOCESTER	PECKHAM BROOK	PECKHAM POND #1	383	LOW
GLOCESTER	PECKHAM BROOK	PECKHAM POND #2	384	LOW
GLOCESTER	PECKHAM BROOK	PECKHAM POND #2	385	LOW
GLOCESTER	PECKHAM BROOK	PECKHAM POND #3	386	LOW
GLOCESTER				LOW
	PECKHAM BROOK - TR	PECKHAM POND #5	387	
GLOCESTER	PEEPTOAD BROOK	COOMER LAKE	354	LOW
GLOCESTER	PEEPTOAD BROOK	SANDY BROOK POND #1	352	LOW
GLOCESTER	PEEPTOAD BROOK	SANDY BROOK POND #2	353	LOW
GLOCESTER	PONAGANSET RIVER	PONAGANSET RESERVOIR	165	SIGNIFICANT
GLOCESTER	SAUNDERS BROOK - TR	O'REILLY POND	398	LOW
GLOCESTER	SHADY OAK BROOK	FACTORY MUTUAL RESEARCH CTR LOWER POND		LOW
GLOCESTER	SHADY OAK BROOK	FACTORY MUTUAL RESEARCH CTR UPPER POND	392	LOW
GLOCESTER	SPRING GROVE BROOK	DAVID KING FARM POND	594	LOW
GLOCESTER	SPRING GROVE BROOK	MOWER POND	029	LOW
GLOCESTER	SPRING GROVE BROOK	OLD MILL POND	031	LOW
GLOCESTER	SPRING GROVE BROOK	SNAKESKIN POND	032	LOW
GLOCESTER	SPRING GROVE BROOK - TR	DAVIS FARM POND	434	LOW
GLOCESTER	SPRING GROVE BROOK - TR	NEW POND	397	LOW
GLOCESTER	STINGO BROOK - TR	SHINGLE MILL POND UPPER	024	LOW
GLOCESTER	SUCKER BROOK	SPRING GROVE POND	030	LOW
GLOCESTER	SUCKER BROOK	STEERE'S SAWMILL POND	028	LOW
GLOCESTER	SUCKER BROOK	SUCKER BROOK BRIDGE POND	381	LOW
GLOCESTER	TARKILN BROOK - TR	CLEMENCE FARM POND	538	LOW
GLOCESTER	TARKILN BROOK - TR	THOMPSON POND	414	LOW
GLOCESTER	WINDSOR BROOK	MANN POND	442	LOW
GLOCESTER		BOWDISH LOWER	566 B	LOW
GLOCESTER		MOWRY MEADOW	600	LOW
GLOCESTER		DURFEE HILL UPPER	601	LOW
GLOCESTER		DURFEE HILL LOWER	602	LOW
GLOCESTER			635	1
GLOCESTER		WHITE POND	636	1
GLOCESTER			637	1
HOPKINTON	ASHAWAY RIVER	ASHAWAY LINE POND	266	LOW
HOPKINTON	ASHAWAT RIVER	ASHAWAT LINE POND ASHAWAY MILL POND	265	LOW
HOPKINTON	ASHAWAY RIVER	BETHEL POND	265	LOW
HOPKINTON	ASHAWAY RIVER - TR	COTTRELL FARM POND	430	LOW
HOPKINTON	ASHAWAY RIVER - TR	MAPLE LAWN FARM POND	472	LOW
HOPKINTON	BLUE POND BROOK	ASHVILLE POND	227	LOW
HOPKINTON	BLUE POND BROOK	BLUE POND	229	LOW
HOPKINTON	BLUE POND BROOK	LONG POND	287	LOW
HOPKINTON	BLUE POND BROOK	LOWER MILL POND	228	LOW
HOPKINTON	BLUE POND BROOK	UNION POND	288	LOW
		Law second and a second second second		to more the
HOPKINTON	BLUE POND BROOK - TR	SILLMAN WILDLIFE MARSH	530	LOW

HOPKINTON	BRUSHY BROOK - TR BRUSHY BROOK - TR	GRASSY POND LANGWORTHY POND	289	LOW
HOPKINTON HOPKINTON		LINEWALK POND	285	LOW
HOPKINTON	CANONCHET BROOK			LOW
	CANONCHET BROOK - TR	HOXIE FARM POND	440 560	LOW
	GLADE BROOK - TR	ASHAWAY SPORTSMAN'S CLUB MARSH	508	LOW
IOPKINTON	GLADE BROOK - TR KNAPP BROOK	LABRECQUE FARM POND KNAPP POND	276	LOW
			-	
IOPKINTON IOPKINTON	MOSCOW BROOK	CENTERVILLE POND	223	LOW
	MOSCOW BROOK	MOSCOW POND	222	LOW
	MOSCOW BROOK	PINEDALE MILL POND	286	LOW
IOPKINTON	MOSCOW BROOK	WINCHECK POND	225	LOW
IOPKINTON	PARMENTER BROOK	SMITH'S ICE POND	272	LOW
IOPKINTON	PAWCATUCK RIVER	POTTER HILL	254	LOW
IOPKINTON	TOMAQUAG BROOK - TR	HARRIS POND	274	LOW
IOPKINTON	TOMAQUAG BROOK - TR	JAMES FARM POND	494	LOW
IOPKINTON	TOMAQUAG BROOK - TR	LEWIS, DONALD WILDLIFE MARSH	533	LOW
IOPKINTON	WINCHECK BROOK	ROCKVILLE POND	224	LOW
IOPKINTON	WINCHECK BROOK	YAWGOOG POND	226	LOW
IOPKINTON	WOOD RIVER	BARBERVILLE POND	215	LOW
IOPKINTON	WOOD RIVER	WOODVILLE POND	246	LOW
IOPKINTON	WOOD RIVER	WYOMING POND LOWER	217	LOW
IOPKINTON / RICHMOND	WOOD RIVER	HOPE VALLEY MILL POND	245	LOW
IOPKINTON / RICHMOND	WOOD RIVER	WYOMING UPPER	216	SIGNIFICAN
IOPKINTON / RICHMOND	WOOD RIVER	ALTON POND	247	LOW
AMESTOWN	JAMESTOWN BROOK	JAMESTOWN LOWER RESERVOIR	575	LOW
AMESTOWN	JAMESTOWN BROOK	JAMESTOWN RESERVOIR	574	LOW
OHNSTON	ASSAPUMPSET BROOK	BELKNAP POND	127	LOW
OHNSTON	ASSAPUMPSET BROOK	CAESARVILLE POND	323	LOW
OHNSTON	CEDAR SWAMP BROOK	SIMMONS LOWER RESERVOIR	171	LOW
OHNSTON	CEDAR SWAMP BROOK	SIMMONS LOWER RESERVOIR	170	LOW
OHNSTON	CITY (PROVIDENCE) PIPELINE	NAUTACONKANUT DISTRIBUTION RES.	321	LOW
OHNSTON	DRY BROOK	ALMY RESERVOIR	169	SIGNIFICAN
			312	LOW
OHNSTON OHNSTON	DRY BROOK DRY BROOK	HUGHESDALE POND LOWER DAM HUGHESDALE POND UPPER	312	LOW
OHNSTON	DRY BROOK	OAK SWAMP RESERVOIR	168	LOW
OHNSTON	POCASSET RIVER	BROWN SAWMILL POND	311	LOW
OHNSTON	POCASSET RIVER	MEMORIAL PARK POND	422	LOW
OHNSTON	POCASSET RIVER	POCASSET POND	310	LOW
OHNSTON	POCASSET RIVER - TR	COLWELL POND	309	LOW
OHNSTON	POCASSET RIVER - TR	DEXTER FARM POND	504	LOW
IOHNSTON	POCASSET RIVER - TR	SAMPSON-ALMY POND	307	LOW
OHNSTON	REAPER BROOK	STAMP FARM POND	523	LOW
IOHNSTON	SIMMONS BROOK	PIERCE POND LOWER	315	LOW
OHNSTON	WOONASQUATUCKET RIVER	ALLENDALE POND	133	LOW
IOHNSTON			645	
IOHNSTON			647	
INCOLN	HANDY BROOK	HANDY POND LOWER	390	LOW
INCOLN	HANDY BROOK	HANDY POND UPPER	391	LOW
INCOLN	MOSHASSUCK RIVER	BARNEY POND	101	LOW
INCOLN	MOSHASSUCK RIVER	BLEACHERY POND	104	LOW
INCOLN	MOSHASSUCK RIVER	BUTTERFLY POND	097	LOW
INCOLN	MOSHASSUCK RIVER	LIMEROCK RESERVOIR	295	LOW
INCOLN	MOSHASSUCK RIVER	MOFFETT POND	099	LOW
INCOLN	MOSHASSUCK RIVER	PEACE POND	098	LOW
INCOLN	MOSHASSUCK RIVER - TR	BRIDLEWOOD POND	408	LOW
INCOLN	MOSHASSUCK RIVER - TR	GOLDFISH POND	100	LOW
INCOLN	MUSSEY BROOK	MEADER POND	086	LOW
INCOLN	MUSSEY BROOK	MEMORIAL PARK	465	LOW
INCOLN	THREADMILL BROOK	OLNEY POND	102	HIGH
INCOLN	THREADMILL BROOK - TR	STUMP HILL RESERVOIR- VERIFY	420	LOW
INCOLN	THREADMILE DROOK - TR	LINCOLN WOODS CIRCULATION	607	LOW
INCOLN			649	2000
INCOLN			649	
			626 627	
INCOLN INCOLN / NORTH SMITHFIELD	CROOKEALL PROOK	WOONSOCKET RESERVOR #1		SICNIFICAN
	CROOKFALL BROOK	WOONSOCKET RESERVOIR #1	070	SIGNIFICAN
	COLD BROOK	SIMMONS POND	474	LOW
	DUNDERY BROOK - TR	RICHMOND FARM POND	445	
	PACHET BROOK	WATSON, HAROLD E, RESERVOIR	485	SIGNIFICAN
	UNNAMED STREAM	SHERER POND	483	LOW
ITTLE COMPTON		SIMMONS #2	609	LOW
ITTLE COMPTON		SIMMONS #3	610	LOW
ITTLE COMPTON		SIMMONS #4	611	LOW
ITTLE COMPTON		SIMMONS #5	612	LOW
ITTLE COMPTON		SIMMONS #6	613	LOW
ITTLE COMPTON		SIMMONS #7	614	LOW
NIDDLETOWN	BAILEY BROOK	EASTON POND NORTH	584	LOW
IDDLETOWN	MAIDFORD BROOK	GARDINER POND	583	LOW
	PARADISE BROOK	NELSON POND	582	LOW
1IDDLETOWN		WANUMETONOMY POND	475	LOW
	UNNAMED STREAM		419	LOW
NIDDLETOWN	UNNAMED STREAM BONNET SHORES BROOK	WESOUAGE POND		
IIDDLETOWN IARRAGANSETT	BONNET SHORES BROOK	WESQUAGE POND CROOKED BROOK POND		
IIDDLETOWN IARRAGANSETT IARRAGANSETT	BONNET SHORES BROOK CROOKED BROOK	CROOKED BROOK POND	509	LOW
MDLETOWN IARRAGANSETT IARRAGANSETT IARRAGANSETT	BONNET SHORES BROOK CROOKED BROOK DEAD MAN BROOK	CROOKED BROOK POND MAINELLI FARM POND	509 545	LOW LOW
IIDDLETOWN IARRAGANSETT IARRAGANSETT IARRAGANSETT IEW SHOREHAM	BONNET SHORES BROOK CROOKED BROOK DEAD MAN BROOK MILL TAIL BROOK	CROOKED BROOK POND MAINELLI FARM POND BLOCK ISLAND ROD & GUN CLUB POND	509 545 424	LOW LOW LOW
IIDDLETOWN IARRAGANSETT IARRAGANSETT IARRAGANSETT IEW SHOREHAM IEW SHOREHAM	BONNET SHORES BROOK CROOKED BROOK DEAD MAN BROOK MILL TAIL BROOK UNNAMED STREAM	CROOKED BROOK POND MAINELLI FARM POND BLOCK ISLAND ROD & GUN CLUB POND HART'S POND	509 545 424 483	LOW LOW LOW LOW
IIDDLETOWN IIDDLETOWN JARRAGANSETT JARRAGANSETT JARRAGANSETT IARRAGANSETT IEW SHOREHAM IEW SHOREHAM IEWPORT JORTH KINGSTONW	BONNET SHORES BROOK CROOKED BROOK DEAD MAN BROOK MILL TAIL BROOK	CROOKED BROOK POND MAINELLI FARM POND BLOCK ISLAND ROD & GUN CLUB POND	509 545 424	LOW LOW LOW

NORTH KINGSTOWN	ANNAQUATUCKET RIVER	HAMILTON RESERVOIR DAM	550	LOW
NORTH KINGSTOWN	DUCK COVE BROOK-TR	MILL POND	536	LOW
NORTH KINGSTOWN	MATTATUXET RIVER	CARR POND	513	LOW
NORTH KINGSTOWN	MATTATUXET RIVER	SILVER SPRING LAKE	444	LOW
NORTH KINGSTOWN	MATTATUXET RIVER - TR	BALD HILL NURSERY POND	497	LOW
NORTH KINGSTOWN	PETTAQUAMSCUTT RIVER - TR	MAYO FARM POND	439	LOW
NORTH KINGSTOWN	POTOWOMUT RIVER	POTOWOMUT POND	551	LOW
NORTH KINGSTOWN	SAND HILL BROOK	DAVISVILLE MILL POND	569	LOW
NORTH KINGSTOWN	SAND HILL BROOK	TAYLOR POND	552	LOW
NORTH KINGSTOWN	WANNACHECOMECUT BROOK	WERTZ + VIALL POND	471	LOW
NORTH PROVIDENCE	SHIPPEE BROOK	SHIPPEE POND	095	LOW
NORTH PROVIDENCE	WEST RIVER	GENEVA SPORTSMEN'S CLUB POND	085	LOW
NORTH PROVIDENCE	WEST RIVER	WENSCOTT RESERVOIR	084	SIGNIFICANT
NORTH PROVIDENCE / JOHNSTON	WOONASQUATUCKET RIVER	LYMANSVILLE	134	LOW
NORTH PROVIDENCE/JOHNSTON	WOONASQUATUCKET RIVER	GREYSTONE	131	SIGNIFICANT
NORTH SMITHFIELD	BRANCH RIVER	FORESTDALE POND	048	SIGNIFICANT
NORTH SMITHFIELD	BRANCH RIVER	NASONVILLE POND	041	LOW
NORTH SMITHFIELD	BRANCH RIVER	SLATERSVILLE RESERVOIR LOWER	047	LOW
NORTH SMITHFIELD	BRANCH RIVER	SLATERSVILLE RESERVOIR MIDDLE	046	SIGNIFICANT
NORTH SMITHFIELD	BRANCH RIVER	SLATERSVILLE RESERVOIR UPPER	043	SIGNIFICANT
NORTH SMITHFIELD	CHERRY BROOK	TODD'S POND	067	LOW
NORTH SMITHFIELD	DAWLEY BROOK	PRATT POND	055	LOW
NORTH SMITHFIELD	RANKIN BROOK	LAKE BEL AIR	054	LOW
NORTH SMITHFIELD	RANKIN BROOK	WINSOR FARM POND	491	LOW
NORTH SMITHFIELD	TARKILN BROOK	NICHOLS POND	051	LOW
NORTH SMITHFIELD	TARKILN BROOK	TARKILN MILL POND	049	LOW
NORTH SMITHFIELD	TROUT BROOK	FORT FARM POND #1	539	LOW
NORTH SMITHFIELD	TROUT BROOK	O'HARA POND	053	LOW
NORTH SMITHFIELD	UNNAMED STREAM	CHESTER ST. POND	599	LOW
NORTH SMITHFIELD	WOONASQUATUCKET RIVER	CESARIO POND	418	LOW
NORTH SMITHFIELD	WOONASQUATUCKET RIVER	GARDNER FARM POND	460	LOW
NORTH SMITHFIELD	WOONASQUATUCKET RIVER	MINGOLA POND	417	LOW
NORTH SMITHFIELD	WOONASQUATUCKET RIVER	PRIMROSE POND LOWER	107	LOW
NORTH SMITHFIELD	WOONASQUATUCKET RIVER - TR	FORT FARM POND #2	540	LOW
NORTH SMITHFIELD			631	
NORTH SMITHFIELD			632	
NORTH SMITHFIELD / SMITHFIELD	CROOKFALL BROOK	WOONSOCKET RESERVOIR #3	068	HIGH
PAWTUCKET	BLACKSTONE RIVER	PAWTUCKET LOWER	066	LOW
PAWTUCKET	BLACKSTONE RIVER	PAWTUCKET UPPER	065	SIGNIFICANT
PAWTUCKET	TEN MILE RIVER	TEN MILE RESERVATION	294	LOW
PORTSMOUTH	BARKER BROOK	PORTSMOUTH ABBEY POND	546	LOW
PORTSMOUTH	LAWTON VALLEY BROOK	LAWTON VALLEY RESERVOIR	395	SIGNIFICANT
PORTSMOUTH	LAWTON VALLEY BROOK	SISSON POND	580	LOW
PORTSMOUTH	LAWTON VALLEY BROOK	ST MARYS POND	581	LOW
PORTSMOUTH	UNNAMED STREAM	HIRSCH FARM POND	438	LOW
PROVIDENCE	MASHAPAUG BROOK	CUNLIFF POND	300	LOW
PROVIDENCE	MASHAPAUG BROOK	MASHAPAUG POND	174	LOW
PROVIDENCE	WEST RIVER	CANADA LOWER POND	094	LOW
PROVIDENCE	WEST RIVER	GENEVA POND	089	LOW
PROVIDENCE	WEST RIVER	WANSKUCK POND	000	LOW
PROVIDENCE	WEST RIVER	WHIPPLE POND	090	LOW
PROVIDENCE	WEST RIVER-TR	CANADA UPPER POND	093	SIGNIFICANT
PROVIDENCE	WOONASQUATUCKET RIVER	ATLANTIC MILLS POND	138	LOW
PROVIDENCE	WOONASQUATUCKET RIVER	PARAGON POND	139	LOW
PROVIDENCE	WOONASQUATUCKET RIVER	RISING SUN POND	140	LOW
PROVIDENCE / JOHNSTON	WOONASQUATUCKET RIVER	MANTON MILL POND	135	LOW
RICHMOND	BEAVER RIVER	DECAPPETT POND	230	LOW
RICHMOND	BEAVER RIVER	TUG HOLLOW POND	232	LOW
RICHMOND	DIAMOND BROOK	CAROLINA TROUT POND	476	LOW
RICHMOND	DIAMOND BROOK	HABEREK FARM POND	478	LOW
RICHMOND	MEADOW BROOK	WOOD RIVER JUNCTION	273	LOW
RICHMOND	PAWCATUCK RIVER	HORSESHOE FALLS	249	LOW
RICHMOND	PAWCATUCK RIVER	KENYON MILL POND	249	LOW
	WHITE BROOK	DUCK POND	466	LOW
		Local Comp		LOW
RICHMOND		LILLIBRIDGE POND	1259	
RICHMOND	WHITE BROOK	LILLIBRIDGE POND	259	
RICHMOND RICHMOND	WHITE BROOK WHITE BROOK	TANNER POND	280	LOW
RICHMOND RICHMOND RICHMOND	WHITE BROOK WHITE BROOK WHITE BROOK	TANNER POND WHITE'S POND	280 261	LOW LOW
RICHMOND RICHMOND RICHMOND RICHMOND	WHITE BROOK WHITE BROOK WHITE BROOK WHITE BROOK - TR	TANNER POND WHITE'S POND WELLS POND	280 261 260	LOW LOW LOW
RICHMOND RICHMOND RICHMOND RICHMOND RICHMOND / CHARLESTOWN	WHITE BROOK WHITE BROOK WHITE BROOK WHITE BROOK - TR PAWCATUCK RIVER	TANNER POND WHITE'S POND WELLS POND SHANNOCK MILL POND	280 261 260 250	LOW LOW LOW LOW
RICHMOND RICHMOND RICHMOND RICHMOND RICHMOND / CHARLESTOWN SCITUATE	WHITE BROOK WHITE BROOK WHITE BROOK WHITE BROOK - TR PAWCATUCK RIVER BRANDY BROOK	TANNER POND WHITE'S POND WELLS POND SHANNOCK MILL POND DUCK POND	280 261 260 250 363	LOW LOW LOW LOW LOW
RICHMOND RICHMOND RICHMOND RICHMOND RICHMOND / CHARLESTOWN SCITUATE SCITUATE	WHITE BROOK WHITE BROOK WHITE BROOK - TR PAWCATUCK RIVER BRANDY BROOK BRANDY BROOK	TANNER POND WHITE'S POND WELLS POND SHANNOCK MILL POND DUCK POND MATHEWSON POND	280 261 260 250 363 364	LOW LOW LOW LOW LOW LOW
RICHMOND RICHMOND RICHMOND RICHMOND / CHARLESTOWN SCITUATE SCITUATE SCITUATE SCITUATE	WHITE BROOK WHITE BROOK WHITE BROOK - TR PAWCATUCK RIVER BRANDY BROOK BRANDY BROOK BRANDY BROOK BRANDY BROOK	TANNER POND WHITE'S POND WELLS POND SHANNOCK MILL POND DUCK POND MATHEWSON POND PINE SWAMP RESERVOIR #1	280 261 260 250 363 364 361	LOW LOW LOW LOW LOW LOW LOW
RICHMOND RICHMOND RICHMOND RICHMOND RICHMOND / CHARLESTOWN SCITUATE SCITUATE SCITUATE SCITUATE SCITUATE	WHITE BROOK WHITE BROOK WHITE BROOK - TR PAWCATUCK RIVER BRANDY BROOK BRANDY BROOK BRANDY BROOK BRANDY BROOK BRANDY BROOK BURLINGAME BROOK	TANNER POND WHITE'S POND SHANNOCK MILL POND DUCK POND MATHEWSON POND PINE SWAMP RESERVOIR #1 BURLINGAME POND	280 261 250 363 364 361 567	LOW LOW LOW LOW LOW LOW LOW LOW
RICHMOND RICHMOND RICHMOND RICHMOND RICHMOND / CHARLESTOWN SCITUATE SCITUATE SCITUATE SCITUATE SCITUATE SCITUATE	WHITE BROOK WHITE BROOK WHITE BROOK WHITE BROOK PAWCATUCK RIVER BRANDY BROOK BRANDY BROOK BRANDY BROOK BRANDY BROOK BURLINGAME BROOK COLVIN BROOK - TR	TANNER POND WHITE'S POND WELLS POND SHANNOCK MILL POND DUCK POND MATHEWSON POND PINE SWAMP RESERVOIR #1 BURLINGAME POND KEEBLER FARM POND	280 261 260 250 363 364 361 567 542	LOW LOW LOW LOW LOW LOW LOW LOW LOW
RICHMOND RICHMOND RICHMOND RICHMOND RICHMOND / CHARLESTOWN SCITUATE SCITUATE SCITUATE SCITUATE SCITUATE SCITUATE SCITUATE	WHITE BROOK WHITE BROOK WHITE BROOK - TR PAWCATUCK RIVER BRANDY BROOK BRANDY BROOK BRANDY BROOK BURLINGAME BROOK COLVIN BROOK - TR DOLLY COLE BROOK	TANNER POND WHITE'S POND WELLS POND SHANNOCK MILL POND DUCK POND MATHEWSON POND PINE SWAMP RESERVOIR #1 BURLINGAME POND KEEBLER FARM POND BRUSH MEADOW POND	280 261 260 250 363 364 361 567 542 355	LOW LOW LOW LOW LOW LOW LOW LOW LOW LOW
RICHMOND RICHMOND RICHMOND RICHMOND / CHARLESTOWN SCITUATE SCITUATE SCITUATE SCITUATE SCITUATE SCITUATE SCITUATE SCITUATE SCITUATE SCITUATE	WHITE BROOK WHITE BROOK WHITE BROOK PAWCATUCK RIVER BRANDY BROOK BRANDY BROOK BRANDY BROOK BRANDY BROOK BRANDY BROOK BURLINGAME BROOK COLVIN BROOK - TR DOLLY COLE BROOK KING BROOK	TANNER POND WHITE'S POND SHANNOCK MILL POND DUCK POND MATHEWSON POND PINE SWAMP RESERVOIR #1 BURLINGAME POND KEEBLER FARM POND BRUSH MEADOW POND KING POND	280 261 260 250 363 364 361 567 542 355 367	LOW LOW LOW LOW LOW LOW LOW LOW LOW LOW
RICHMOND RICHMOND RICHMOND RICHMOND / CHARLESTOWN SCITUATE SCITUATE SCITUATE SCITUATE SCITUATE SCITUATE SCITUATE SCITUATE SCITUATE SCITUATE SCITUATE SCITUATE	WHITE BROOK WHITE BROOK WHITE BROOK - TR PAWCATUCK RIVER BRANDY BROOK BRANDY BROOK BRANDY BROOK BRANDY BROOK BURLINGAME BROOK DOLLY COLE BROOK KING BROOK MOSWANSICUT BROOK	TANNER POND WHITE'S POND WELLS POND SHANNOCK MILL POND DUCK POND MATHEWSON POND PINE SWAMP RESERVOIR #1 BURLINGAME POND KEEBLER FARM POND BRUSH MEADOW POND KING POND KIMBALL RESERVOIR	280 261 260 250 363 364 361 567 542 355 367 346	LOW LOW LOW LOW LOW LOW LOW LOW LOW LOW
RICHMOND RICHMOND RICHMOND RICHMOND / CHARLESTOWN SCITUATE SCITUATE SCITUATE SCITUATE SCITUATE SCITUATE SCITUATE SCITUATE SCITUATE SCITUATE SCITUATE SCITUATE SCITUATE	WHITE BROOK WHITE BROOK WHITE BROOK WHITE BROOK PAWCATUCK RIVER BRANDY BROOK BRANDY BROOK BRANDY BROOK BRANDY BROOK BRANDY BROOK BURLINGAME BROOK COLVIN BROOK - TR DOLLY COLE BROOK KING BROOK MOSWANSICUT BROOK MOSWANSICUT BROOK	TANNER POND WHITE'S POND WELLS POND SHANNOCK MILL POND DUCK POND MATHEWSON POND PINE SWAMP RESERVOIR #1 BURLINGAME POND KEEBLER FARM POND BRUSH MEADOW POND KINGF POND KING POND KIMBALL RESERVOIR MOSWANSICUT POND	280 261 260 363 364 361 567 542 355 367 346 162	LOW LOW LOW LOW LOW LOW LOW LOW LOW LOW
RICHMOND RICHMOND RICHMOND RICHMOND / CHARLESTOWN SCITUATE SCITUATE SCITUATE SCITUATE SCITUATE SCITUATE SCITUATE SCITUATE SCITUATE SCITUATE SCITUATE SCITUATE SCITUATE SCITUATE SCITUATE SCITUATE	WHITE BROOK WHITE BROOK WHITE BROOK WHITE BROOK WHITE BROOK PAWCATUCK RIVER BRANDY BROOK BRANDY BROOK BRANDY BROOK BRANDY BROOK BRAINDY BROOK BURLINGAME BROOK COLVIN BROOK - TR DOLLY COLE BROOK KING BROOK MOSWANSICUT BROOK MOSWANSICUT BROOK PAWTUXET RIVER - NORTH BRANCH	TANNER POND WHITE'S POND WELLS POND SHANNOCK MILL POND DUCK POND MATHEWSON POND PINE SWAMP RESERVOIR #1 BURLINGAME POND KEBLER FARM POND BRUSH MEADOW POND KIMB POND KIMBALL RESERVOIR MOSWANSICUT POND GAINER MEMORIAL	280 261 260 250 363 364 361 567 542 355 367 542 355 367 346 162 161	LOW LOW LOW LOW LOW LOW LOW LOW LOW LOW
RICHMOND RICHMOND RICHMOND RICHMOND / CHARLESTOWN SCITUATE SCITUATE SCITUATE SCITUATE SCITUATE SCITUATE SCITUATE SCITUATE SCITUATE SCITUATE SCITUATE SCITUATE SCITUATE SCITUATE SCITUATE SCITUATE SCITUATE SCITUATE SCITUATE	WHITE BROOK WHITE BROOK WHITE BROOK WHITE BROOK PAWCATUCK RIVER BRANDY BROOK BRANDY BROOK BRANDY BROOK BRANDY BROOK BURLINGAME BROOK COLVIN BROOK DOLLY COLE BROOK MOSWANSICUT BROOK MOSWANSICUT BROOK PAWTUXET RIVER - NORTH BRANCH PAWTUXET RIVER - NORTH BRANCH	TANNER POND WHITE'S POND WELLS POND SHANNOCK MILL POND DUCK POND MATHEWSON POND PINE SWAMP RESERVOIR #1 BURLINGAME POND KING POND KING POND KING POND KING POND KING POND GAINER MEMORIAL HOPE	280 261 250 363 364 361 567 542 355 367 542 355 367 346 162 161 160	LOW LOW LOW LOW LOW LOW LOW LOW LOW LOW
RICHMOND RICHMOND RICHMOND RICHMOND / CHARLESTOWN SCITUATE	WHITE BROOK WHITE BROOK WHITE BROOK WHITE BROOK PAWCATUCK RIVER BRANDY BROOK BRANDY BROOK BRANDY BROOK BRANDY BROOK BRANDY BROOK BURLINGAME BROOK DOLLY COLE BROOK MOSWANSICUT BROOK MOSWANSICUT BROOK PAWTUXET RIVER - NORTH BRANCH PAWTUXET RIVER - NORTH BRANCH	TANNER POND WHITE'S POND WELLS POND SHANNOCK MILL POND DUCK POND DUCK POND PINE SWAMP RESERVOIR #1 BURLINGAME POND KEEBLER FARM POND BRUSH MEADOW POND KING POND KIMBALL RESERVOIR MOSWANSICUT POND GAINER MEMORIAL HOPE HORSESHOE	280 261 260 250 363 364 364 361 567 542 355 367 346 162 161 160 360	LOW LOW LOW LOW LOW LOW LOW LOW LOW LOW
RICHMOND RICHMOND RICHMOND RICHMOND / CHARLESTOWN SCITUATE	WHITE BROOK WHITE BROOK WHITE BROOK WHITE BROOK PAWCATUCK RIVER BRANDY BROOK BRANDY BROOK BRANDY BROOK BRANDY BROOK BRANDY BROOK BURLINGAME BROOK COLVIN BROOK - TR DOLLY COLE BROOK KING BROOK MOSWANSICUT BROOK MOSWANSICUT BROOK PAWTUXET RIVER - NORTH BRANCH PEPTOAD BROOK	TANNER POND WHITE'S POND WELLS POND SHANNOCK MILL POND DUCK POND MATHEWSON POND PINE SWAMP RESERVOIR #1 BURLINGAME POND KEEBLER FARM POND BRUSH MEADOW POND KING POND KIMBALL RESERVOIR MOSWANSICUT POND GAINER MEMORIAL HOPE HORSESHOE PEEPTOAD POND	280 261 260 250 363 364 361 567 542 355 367 346 162 161 160 360 351	LOW LOW LOW LOW LOW LOW LOW LOW LOW LOW
RICHMOND RICHMOND RICHMOND RICHMOND / CHARLESTOWN SCITUATE	WHITE BROOK WHITE BROOK WHITE BROOK WHITE BROOK PAWCATUCK RIVER BRANDY BROOK BRANDY BROOK BRANDY BROOK BRANDY BROOK BRANDY BROOK BURLINGAME BROOK COLVIN BROOK - TR DOLLY COLE BROOK KING BROOK MOSWANSICUT BROOK MOSWANSICUT BROOK PAWTUXET RIVER - NORTH BRANCH PAWTUXET RIVER - NORTH BRANCH PAWTUXET RIVER - NORTH BRANCH PEPTOAD BROOK PONAGANSET RIVER	TANNER POND WHITE'S POND WELLS POND SHANNOCK MILL POND DUCK POND MATHEWSON POND PINE SWAMP RESERVOIR #1 BURLINGAME POND KIKEBLER FARM POND KING POND KIMBALL RESERVOIR MOSWANSICUT POND GAINER MEMORIAL HOPE HORSESHOE PEEPTOAD POND BARDEN RESERVOIR	280 261 260 250 363 364 361 567 542 355 367 346 162 161 160 351 164	LOW LOW LOW LOW LOW LOW LOW LOW LOW LOW
RICHMOND RICHMOND RICHMOND RICHMOND / CHARLESTOWN SCITUATE	WHITE BROOK WHITE BROOK WHITE BROOK WHITE BROOK PAWCATUCK RIVER BRANDY BROOK BRANDY BROOK BRANDY BROOK BRANDY BROOK BURLINGAME BROOK DOLLY COLE BROOK DOLLY COLE BROOK MOSWANSICUT BROOK MOSWANSICUT BROOK PAWTUXET RIVER - NORTH BRANCH PAWTUXET RIVER - NORTH BRANCH	TANNER POND WHITE'S POND WELLS POND SHANNOCK MILL POND DUCK POND MATHEWSON POND PINE SWAMP RESERVOIR #1 BURLINGAME POND KIMBALL RESERVOIR MOSWANSICUT POND GAINER MEMORIAL HOPE HORSESHOE PEEPTOAD POND BARDEN RESERVOIR PINE SWAMP RESERVOIR #2 (AUX TO #1)	280 261 260 250 363 364 361 567 542 355 367 542 355 367 162 161 160 360 351 164 362	LOW LOW LOW LOW LOW LOW LOW LOW LOW LOW
RICHMOND RICHMOND RICHMOND RICHMOND / CHARLESTOWN SCITUATE	WHITE BROOK WHITE BROOK WHITE BROOK WHITE BROOK PAWCATUCK RIVER BRANDY BROOK BRANDY BROOK BRANDY BROOK BRANDY BROOK BRANDY BROOK BRANDY BROOK BURLINGAME BROOK DOLLY COLE BROOK MOSWANSICUT BROOK MOSWANSICUT BROOK PAWTUXET RIVER - NORTH BRANCH PAWTUXET RIVER - NORTH BRANCH PAWTUXET RIVER - NORTH BRANCH PEPTOAD BROOK PONAGANSET RIVER UNNAMED STREAM WESTCONNAUG BROOK	TANNER POND WHITE'S POND WELLS POND SHANNOCK MILL POND DUCK POND DUCK POND MATHEWSON POND PINE SWAMP RESERVOIR #1 BURLINGAME POND KEEBLER FARM POND BRUSH MEADOW POND KING POND KIMBALL RESERVOIR MOSWANSICUT POND GAINER MEMORIAL HOPE HORSESHOE PEEPTOAD POND BARDEN RESERVOIR PINE SWAMP RESERVOIR #2 (AUX TO #1) JORDAN POND	280 261 260 250 363 364 361 567 542 355 367 346 162 161 160 360 351 164 362 345	LOW LOW LOW LOW LOW LOW LOW LOW LOW LOW
RICHMOND RICHMOND RICHMOND RICHMOND / CHARLESTOWN SCITUATE	WHITE BROOK WHITE BROOK WHITE BROOK WHITE BROOK PAWCATUCK RIVER BRANDY BROOK BRANDY BROOK BRANDY BROOK BRANDY BROOK BURLINGAME BROOK DOLLY COLE BROOK DOLLY COLE BROOK MOSWANSICUT BROOK MOSWANSICUT BROOK PAWTUXET RIVER - NORTH BRANCH PAWTUXET RIVER - NORTH BRANCH	TANNER POND WHITE'S POND WELLS POND SHANNOCK MILL POND DUCK POND MATHEWSON POND PINE SWAMP RESERVOIR #1 BURLINGAME POND KIMBALL RESERVOIR MOSWANSICUT POND GAINER MEMORIAL HOPE HORSESHOE PEEPTOAD POND BARDEN RESERVOIR PINE SWAMP RESERVOIR #2 (AUX TO #1)	280 261 260 250 363 364 361 567 542 355 367 542 355 367 162 161 160 360 351 164 362	LOW LOW LOW LOW LOW LOW LOW LOW LOW LOW

SCITUATE	WILBUR HOLLOW BROOK	POTTER POND	331	LOW
SCITUATE	WILBUR HOLLOW BROOK	POTTERVILLE POND	330	LOW
SCITUATE	WILBUR HOLLOW BROOK - TR	PECK FARM POND	511	LOW
SCITUATE		TEDDY DEXTER	650	
SCITUATE			643	
SCITUATE			644	
SCITUATE			646	
SCITUATE		SHOESTRING MILL	648	
SMITHFIELD	HARRIS BROOK	HARRIS POND	142	LOW
SMITHFIELD	HAWKINS BROOK	SEBILLE POND	119	LOW
SMITHFIELD	REAPER BROOK	GRANITE MILL POND	122	LOW
SMITHFIELD	REAPER BROOK	HAWKINS POND	123	LOW
SMITHFIELD	REAPER BROOK	MOUNTAINDALE RESERVOIR	125	LOW
SMITHFIELD	REAPER BROOK	REAPER POND	124	LOW
SMITHFIELD	SLACK RESERVOIR BROOK	HOPKINS POND	116	LOW
SMITHFIELD	SLACK RESERVOIR BROOK	MOWRY POND	117	LOW
SMITHFIELD	STILLWATER RIVER	GREENVILLE MILL POND	112	LOW
SMITHFIELD	STILLWATER RIVER	KNIGHT MILL POND	113	LOW
SMITHFIELD	STILLWATER RIVER	STILLWATER MILL POND	114	LOW
SMITHFIELD	STILLWATER RIVER - TR	ADLER'S FARM POND #1	520	LOW
SMITHFIELD	STILLWATER RIVER - TR	CONNETTI FARM POND	435	LOW
SMITHFIELD	STILLWATER RIVER - TR	LOCKWOOD FARM POND	456	LOW
SMITHFIELD	STILLWATER RIVER - TR	SLACK RESERVOIR	115	SIGNIFICANT
SMITHFIELD	STILLWATER RIVER - TR	SPRAGUE LOWER RESERVOIR	121	LOW
SMITHFIELD	STILLWATER RIVER - TR	SPRAGUE UPPER RESERVOIR	120	HIGH
SMITHFIELD	WEST RIVER	GOULD POND	096	LOW
SMITHFIELD	WOONASQUATUCKET RIVER	CAPRON POND	110	LOW
SMITHFIELD	WOONASQUATUCKET RIVER	ESMOND MILL LOWER POND	130	LOW
SMITHFIELD	WOONASQUATUCKET RIVER	ESMOND MILL MIDDLE POND	129	LOW
SMITHFIELD	WOONASQUATUCKET RIVER	ESMOND MILL UPPER POND	128	LOW
SMITHFIELD	WOONASQUATUCKET RIVER	GEORGIAVILLE POND	126	HIGH
SMITHFIELD	WOONASQUATUCKET RIVER	STILLWATER POND	109	SIGNIFICANT
SMITHFIELD	WOONASQUATUCKET RIVER	STILLWATER RESERVOIR	108	HIGH
SMITHFIELD	WOONASQUATUCKET RIVER - TR	COMSTOCK FARM POND	428	LOW
SMITHFIELD	WOONASQUATUCKET RIVER - TR	CONNER FARM POND	451	LOW
SMITHFIELD			628	
SMITHFIELD			629	
SMITHFIELD / GLOCESTER	STILLWATER RIVER	WATERMAN LAKE	111	SIGNIFICANT
SOUTH KINGSTOWN	CHICKASHEEN BROOK - TR	BARBER'S POND	257	LOW
SOUTH KINGSTOWN	CHICKSHEEN BROOK	YAWGOO POND	290	LOW
SOUTH KINGSTOWN	GLEN ROCK BROOK	GLEN ROCK LOWER POND	233	LOW
SOUTH KINGSTOWN	GLEN ROCK BROOK	GLEN ROCK MIDDLE POND	234	LOW
SOUTH KINGSTOWN	GLEN ROCK BROOK	GLEN ROCK UPPER POND	235	LOW
SOUTH KINGSTOWN	PAWCATUCK RIVER	GREAT SWAMP GOOSE MARSH	531	LOW
SOUTH KINGSTOWN	ROCKY BROOK	ASA POND	549	LOW
SOUTH KINGSTOWN	ROCKY BROOK	HEFLER FARM POND	525	LOW
SOUTH KINGSTOWN	ROCKY BROOK	PEACEDALE RESERVOIR	578	LOW
SOUTH KINGSTOWN	ROCKY BROOK	ROCKY BROOK RESERVOIR	579	LOW
SOUTH KINGSTOWN	ROCKY BROOK	WILD LIFE MARSH	521	LOW
SOUTH KINGSTOWN	SAUGATUCKET RIVER	INDIAN LAKE	537	LOW
SOUTH KINGSTOWN	SAUGATUCKET RIVER	PEACE DALE POND	426	SIGNIFICANT
SOUTH KINGSTOWN	SAUGATUCKET RIVER	WAKEFIELD POND	425	LOW
SOUTH KINGSTOWN	UNNAMED STREAM	KENYON FARM POND	449	LOW
SOUTH KINGSTOWN	USQUEPAUG RIVER	CONGDON FARM POND	447	LOW
SOUTH KINGSTOWN	USQUEPAUG RIVER	GLEN ROCK RESERVOIR	236	LOW
SOUTH KINGSTOWN	WHITE HORN BROOK	BISCUIT CITY POND	278	LOW
THOMPSON, CT.	BLACKMORE BROOK	WAKEFIELD POND	481	LOW
TIVERTON	ADAMSVILLE BROOK	MILL POND	467	LOW
TIVERTON	BORDEN BROOK	NONQUIT POND	396	LOW
WARREN	KICKAMUIT RIVER	WARREN RESERVOIR LOWER	479	LOW
WARREN	KICKAMUIT RIVER	WARREN RESERVOIR UPPER	480	LOW
WARREN	KICKAMUIT RIVER - TR	MANCHESTER POND	443	LOW
WARWICK	APPONAUG BROOK	GORTON POND	559	LOW
WARWICK	HARDIG BROOK - TR	CAMP WARWICK POND	462	LOW
WARWICK	HARDIG BROOK - TR	KEITH FARM POND	450	LOW
WARWICK	HARDIG BROOK - TR	VALLEY COUNTRY CLUB POND	431	LOW
WARWICK	MASKERCHUGG RIVER	FEIRING FARM POND	544	LOW
WARWICK	PAWTUXET RIVER	FRUIT OF THE LOOM	144	SIGNIFICANT
WARWICK	PAWTUXET RIVER	PAWTUXET RESERVOIR LOWER	143	LOW
WARWICK	PAWTUXET RIVER - TR	CRANBERRY BOG	548	LOW
WEST GREENWICH	ACID FACTORY BK	EISENHOWER LAKE	207	LOW
WEST GREENWICH	ACID FACTORY BROOK	KNOX FARM POND	212	LOW
WEST GREENWICH	ACID FACTORY BROOK - TR	LEYDEN WILDLIFE POND	597	LOW
WEST GREENWICH	BREAKHEART BROOK	KASELLA FARM POND	468	LOW
WEST GREENWICH	CARR RIVER	CAPWELL MILL POND	281	LOW
WEST GREENWICH	CARR RIVER	CARR POND	184	LOW
WEST GREENWICH	CARR RIVER	TARBOX POND	183	LOW
WEST GREENWICH	CONEY BROOK	TILLINGHAST POND	201	LOW
WEST GREENWICH	CONEY BROOK	WICKABOXET POND	202	LOW
WEST GREENWICH	CONGDON RIVER	RATHBON POND	181	LOW
WEST GREENWICH	CONGDON RIVER	MILLBROOK POND	188	LOW
WEST GREENWICH	CONGDON RIVER	MONEY SWAMP POND	182	LOW
WEST GREENWICH	FALLS RIVER	HAZARD POND	200	LOW
WEST GREENWICH	KELLEY BROOK	HUDSON POND	203	LOW
WEST GREENWICH	KELLEY BROOK	TANNERS MILL POND	204	LOW
WEST GREENWICH	MISHNOCK RIVER	MISHNOCK POND	179	LOW
WEST GREENWICH	NOOSENECK RIVER	BRADLEY POND	369	LOW

WEST GREENWICH	NOOSENECK RIVER	YARD POND	189	LOW
WEST GREENWICH	PARRIS BROOK	TIPPECANSETT POND	206	LOW
WEST GREENWICH	PHILLIPS BROOK	OLD MILL POND #2	211	LOW
WEST GREENWICH	RACCOON BROOK	ROBIN HOLLOW POND	328	LOW
WEST GREENWICH	WOOD RIVER	OLD MILL POND #1	210	LOW
WEST GREENWICH	WOOD RIVER	OLD MILL #1 UPPER	605	LOW
WEST WARWICK	BLACKROCK BROOK	BLACK ROCK RESERVOIR	185	LOW
WEST WARWICK	HARDIG BROOK	BOUCHAR FARM POND	455	LOW
WEST WARWICK	MESHANTICUT BROOK	DI MARTINO FARM POND	535	LOW
WEST WARWICK	PAWTUXET RIVER	CENTERVILLE POND	149	SIGNIFICANT
WEST WARWICK	PAWTUXET RIVER	NATICK POND	145	HIGH
WEST WARWICK	PAWTUXET RIVER - NORTH BRANCH		154	LOW
WEST WARWICK	PAWTUXET RIVER - NORTH BRANCH		473	LOW
WEST WARWICK	PAWTUXET RIVER - NORTH BRANCH		156	LOW
WEST WARWICK	PAWTUXET RIVER - NORTH BRANCH	RIVERPOINT MILL POND DAM	155	LOW
WEST WARWICK	PAWTUXET RIVER - SOUTH BRANCH	ARCTIC	148	HIGH
WEST WARWICK	PAWTUXET RIVER - SOUTH BRANCH	CROMPTON LOWER	150	LOW
WEST WARWICK	PAWTUXET RIVER - SOUTH BRANCH	RIVERPOINT POND LOWER	146	LOW
WEST WARWICK	PAWTUXET RIVER - SOUTH BRANCH	RIVERPOINT POND UPPER	147	LOW
WESTERLY	PAWCATUCK RIVER	BRADFORD POND	253	LOW
WESTERLY	PAWCATUCK RIVER	WHITE ROCK	255	LOW
WESTERLY	PERRY HEALY BROOK	WOODY HILL RESERVOIR	454	LOW
WESTERLY	UNNAMED	MISQUAMICUT COUNTRY CLUB POND	547	LOW
WOONSOCKET	BLACKSTONE RIVER	WOONSOCKET FALLS	056	SIGNIFICANT
WOONSOCKET	IRONMINE BROOK	CASS PARK POND	388	LOW
WOONSOCKET	IRONMINE BROOK	SYLVESTER POND	389	LOW
WOONSOCKET	MILL RIVER	HARRIS POND DAM	073	HIGH
WOONSOCKET	MILL RIVER	SOCIAL PARK POND LOWER	486	LOW
WOONSOCKET	PETERS RIVER	JENCKESVILLE POND LOWER	071	LOW
WOONSOCKET	PETERS RIVER	JENKESVILLE POND UPPER	298	LOW
WOONSOCKET			621	
WOONSOCKET			622	
WOONSOCKET			623	
WOONSOCKET			624	
WOONSOCKET			630	
		AMERICAN SCREW	106	LOW