January 30, 2008

The Honorable Donald L. Carcieri Governor, State of Rhode Island Executive Chambers State House Providence, Rhode Island 02903

#### Dear Governor Carcieri:

I am pleased to submit the 2007 Annual Report on the activities of the Dam Safety Program in the Department of Environmental Management. The report has been prepared in accordance with Chapter 46-19 of the Rhode Island General Laws. I would like to take this opportunity to highlight a number of important on- going projects within the Department's Dam Safety Program.

Through the Dam Safety Program and your Executive Order 05-20, the Department continues to address unsafe dams. There are two unsafe dams on the list for 2007; both owners are cooperating and progressing toward resolution.

In 2007, the Department promulgated the Dam Safety Regulations. These regulations will clarify the permitting process for dam maintenance and repair projects and the numerous responsibilities associated with owning a dam in Rhode Island (e.g., inspections, repairs, liability, and permitting). Prior to promulgation, the Dam Safety Program conducted a workshop, incorporating changes based on comments received, as appropriate, prior to finalizing the draft regulations. The formal public hearing was held on the draft regulations and resulted in no new comments. The regulations were promulgated on December 20, 2007. In 2008, the Dam Safety Program will be registering dams and notifying owners of their dam's hazard classification and inspection requirements.

In 2007, the Department continued to utilize Federal Emergency Management Agency (FEMA) grants to complete dam hazard classification assessments and inundation maps for select dams and to purchase equipment to allow the Dam Safety Program to operate more efficiently. Also in 2007, we received an additional \$26,862 FEMA grant to further improve the Dam Safety Program.

In 2006, the General Assembly passed legislation (S-2510A/H-7609A) requiring the preparation of emergency action plans (EAPs) for all high and significant hazards dams in Rhode Island. The legislation was introduced at the request of your office and RI DEM. The heavy rains of October 2005 here in RI and the dam emergency situation which threatened Taunton, MA during the same time period prompted RI DEM and your office to examine RI's emergency preparedness for dam related matters. Under this new law, by July 1, 2008, an EAP shall be prepared for each significant or high hazard dam by the city or town wherein the dam lies. An EAP is a formal document that identifies potential emergency conditions at a dam and specifies pre-planned actions, including notification information, to be followed to minimize property damage and loss of life. EAPs often times include a dam breach analysis, inundation mapping and emergency notification/evacuation plans. Under this new law, RIEMA is required to develop guidelines for the preparation of EAPs with cooperation from DEM and the RI League of Cities and Towns. RIEMA developed an EAP Template which was presented to cities and towns at a workshop on January 23, 2008. RI DEM will continue to work closely with RIEMA.

As you may be aware, the Department's Dam Safety Program has only one full time position to conduct all of the inspections and grant work identified in the annual report. While our efforts with one full time position are, if I do say so myself, extremely impressive there is still considerable work to do in the area of dam safety. RIEMA and RI DEM working collaboratively with limited additional staff, the State would be in a better position to expand comprehensive efforts to address dam safety across Rhode Island.

I hope this information is useful and will be glad to answer any questions you may have regarding this program.

Sincerely,

W. Michael Sullivan, Ph.D.

V. Molen Sulle

Director

C/ The Honorable Joseph Montalbano, Senate President

The Honorable M. Teresa Paiva-Weed, Senate Majority Leader

The Honorable William Murphy, Speaker of House

The Honorable Gordon Fox, House Majority Leader

The Honorable Dennis Algiere, Senate Minority Leader

The Honorable Robert Watson, House Minority Leader

# STATE OF RHODE ISLAND

# 2007

Annual Report to the Governor on the Activities of the

# **DAM SAFETY PROGRAM**



James V. Turner Dam (No. 407), East Providence

Department of Environmental Management

Prepared by the Office of Compliance and Inspection

# **TABLE OF CONTENTS**

HISTORY OF RHODE ISLAND'S DAM SAFETY PROGRAM	3
STATUTES	3
GOVERNOR'S TASK FORCE ON DAM SAFETY AND MAINTENANCE	3
INSPECTION PROGRAM	4
ACTIVITIES IN 2007	4
UNSAFE DAMS	4
INSPECTIONS	
High Hazard Dam Inspections	
Significant Hazard Dam Inspections	
Requested Inspections	
Other Inspections	
DAM SAFETY REGULATIONS	9
DAM CLASSIFICATIONS	
DAM OWNER / CONTACT INFORMATION	
GRANTS TO DEM	12
DAM SAFETY PRESENTATION	
DEM OWNED DAM REPAIRS	
EMERGENCY ACTION PLANS	
TECHNICAL GUIDANCE DOCUMENT	
DAM MANAGEMENT DISTRICTS	14
PROFESSIONAL ASSOCIATIONS	15
PROGRAM LIMITATIONS	15
STAFFING	15
FINANCIAL ASSISTANCE FOR REPAIRS	
INSPECTION LIMITATIONS	
TECHNICAL GUIDANCE DOCUMENTS	15

# HISTORY OF RHODE ISLAND'S DAM SAFETY PROGRAM

The Rhode Island dam inspection and inventory program had its inception in 1883, and was under the authority and responsibility of the Commissioner of Dams and Reservoirs. At that time, there were 86 dams included in the inventory records; today, there are 672 inventoried dams. A list of these dams, sorted by town and river, is attached.

#### STATUTES

As set forth in Rhode Island General Laws, Chapters 46-18 and 46-19, a dam owner has the responsibility for the safe operation of his/her dam, and is liable for the consequences of accidents or failures of the dam. In general, a dam owner is required to use "reasonable care" in the operation and maintenance of a dam. This responsibility includes the proper operation, maintenance, repair and rehabilitation of a dam, which are essential elements in preventing a dam failure.

The criteria governing the administration and enforcement of Rhode Island's Dam Safety Program are contained in the General Laws of Rhode Island, Chapter 46-19. The Department of Environmental Management (DEM) has the responsibility to cause to be inspected dams to determine their condition, to review and approve plans for construction or substantial alteration of a dam, to order the owner to make repairs or to take other necessary action to make a dam safe.

Section 46-12.2-2 was amended in 2001, authorizing the Clean Water Finance Agency to issue loans for projects associated with dam safety.

In 2005, Chapter 45-62 (Dam Management Districts) was added, authorizing municipalities to create dam management districts to collect funds for dam repairs, maintenance, management and/or removal.

Two amendments to Chapter 46-19 were enacted in 2006. Section 4 was amended to authorize DEM, in an emergency, to take necessary actions to mitigate an unsafe condition at a dam and to assess the costs of those actions against the dam owner. Section 9 was amended to require a city or town where a high or significant hazard dam is located, and to require a state agency that owns a high or significant hazard dam, to complete by July 1, 2008, an Emergency Action Plan (EAP) for the dam. Rhode Island's Emergency Management Agency (EMA) is responsible for coordinating development of the EAPs and must give final approval for the EAP to be considered complete.

# **GOVERNOR'S TASK FORCE ON DAM SAFETY AND MAINTENANCE**

In May 2000, Governor Almond issued Executive Order 00-6, *Creation of Dam Safety and Maintenance Task Force*. The Task Force was charged with developing recommendations for a comprehensive program of monitoring, maintenance and repairs that will enhance upkeep and safety of the dams in the State.

The Task Force, co-chaired by the Directors of DEM and EMA, was comprised of representatives of the RI Budget Office, the RI Clean Water Finance Agency, the Natural Resources Conservation Service, Public Works Directors for three Rhode Island municipalities, five dam associations, two dam owners, and four members of the General Assembly (not all General Assembly members were officially appointed to the Task Force).

The Task Force convened for 12 two hour sessions over a six month period, and finalized their recommendations in a report dated January 2001. The recommendations included legislative, regulatory, administrative and policy proposals designed to protect public safety, create an efficient approach to dam repairs and ensure a timely response should a community be threatened by a dam failure.

Although the proposed legislation developed by the Task Force was not enacted, DEM identified a number of recommendations that have been implemented through regulation (see *Dam Safety Regulations* on page 9).



Upstream side of Arctic Dam (No. 148), West Warwick

#### **INSPECTION PROGRAM**

Each dam's hazard classification determines the frequency of inspection. The higher the classification, the more frequently the inspection is conducted. A high or significant hazard dam is also inspected upon request by the owner, a municipal official, or a person owning or representing property liable to damage from the dam in the event of failure.

The inspections performed by DEM are visual inspections and are conducted under a general inspection format based on guidelines established in 1976 by the United States Army Corps of Engineers (ACOE) for the National Program for the Inspection of (Non-Federal) Dams.

As part of each visual inspection, the condition of the major components of the dam are subjectively rated as *good*, *fair* or *poor*. The major components of a dam are the embankment, the spillway and the low level outlet. *Good* is defined as meeting minimum guidelines, whereas no irregularities are observed and the component appears to be maintained properly. *Fair* indicates a component which requires maintenance (e.g., missing mortar in a masonry wall that has not yet caused displacement of the masonry units). *Poor* indicates a component that has deteriorated beyond a maintenance issue and requires repair; the component no longer functions as it was originally intended (e.g., an inoperable low level outlet, a permanently blocked outlet, or an earthen embankment with extensive, deep rooted vegetation).

Following a visual inspection, a dam inspection report is prepared, identifying specific deficiencies and, when warranted, recommending corrective measures. A copy of the report is forwarded to the owner, with the expectation that the deficiencies will be corrected. However, unless DEM has determined that a dam is unsafe, DEM can only recommend corrective measures, rather than require them. If a dam is determined to be unsafe, then DEM may order corrective actions.

#### **ACTIVITIES IN 2007**

# **UNSAFE DAMS**

One of DEM's primary responsibilities in the Dam Safety Program is to identify unsafe dams and take appropriate action to return the dams to a safe condition. DEM has defined an unsafe dam as a high or significant hazard dam in which an unreasonable risk of failure exists.

In 2007, DEM was working to address two (2) dams deemed to be unsafe, as indicated in the following table:

TOWN	DAM NO.	DAM NAME	HAZARD CLASSIFICATION	EMBANKMENT	SPILLWAY	LOW LEVEL OUTLET
Hopkinton	229	Blue	Significant	Poor	Fair	Poor
Lincoln	295	Limerock	High	Poor	Fair	Not Present

A summary of the activities completed in 2007 regarding the two unsafe dams follows:

# Dam number 229 (Blue) in Hopkinton

DEM's engineering consultant inspected the dam to reassess its hazard classification (see *Grants To DEM* on page 12) and submitted a report to DEM recommending the dam be classified as a significant hazard. In addition to the classification, the report advised DEM of a potential unsafe condition at the dam. That is, significant leakage at two locations along with other stability problems including the downstream masonry wall tipping slightly downstream, downward movement of the material on the upstream and downstream slopes, and sinkholes on the crest were observed. DEM issued an informal enforcement action to the dam owner in April 2007. The action required the owner to temporarily lower the impoundment such that leakage no longer poses a safety threat, and to develop a report specifying how the dam will be returned to a safe condition. Due to the significant leakage and lack of precipitation, the impoundment lowered without further intervention. The owner is working with an engineering consultant on developing a long term plan to permanently lower the impoundment. The plan is expected to be finalized in February 2008.



Seepage/leakage at Blue Dam (No. 229), Hopkinton

# Dam number 295 (Limerock) in Lincoln.

DEM's engineering consultant inspected this dam and advised DEM, in their hazard classification report, of conditions present at the dam which could lead to an unsafe condition. DEM followed up this report with a visual inspection of the dam. The inspection revealed that the condition of the spillway was inadequate and the dam was unsafe. DEM issued an informal enforcement action to the Town of Lincoln in April 2005 as the owner of the dam. The action required that the Town perform frequent inspections of the dam, lower the impoundment as a temporary measure and retain an engineer to develop a plan that described how the dam would be made safe. In October 2005, the Town submitted an engineering report to DEM that presented options for addressing both the short term and long term safety of the dam. In 2006, the Town implemented the short term measures and their engineer was completing the final evaluations to address the long term measures. The Town and their engineer met with DEM in July 2007 to review progress and verify that the proposed direction of permanently lowering the impoundment, is feasible. During 2007, the Town continued monitoring the dam on a regular basis and worked with partners collecting data to be utilized in the DEM permitting process.

#### **INSPECTIONS**

#### High Hazard Dam Inspections

In 2004, all seventeen of the dams that were previously classified as high hazard were inspected, but the reports were not completed. Subsequent inspections were scheduled for 2006, and the reports were to include the findings from the 2004 inspections. However, due to limited staff and higher priority work requirements, it was decided that only the six dams that had a "poor" rating in 2004 would be inspected. Two such inspections were performed in 2006 but the reports were not completed. In 2007, the other four dams were inspected and the reports were completed for all six dams and included findings from the 2004 inspections. The six dams are listed in the following table:

TOWN	DAM NO.	DAM NAME	<b>EMBANKMENT</b>	SPILLWAY	LOW LEVEL OUTLET
Cumberland	078	Pawtucket Reservoir	Good To Fair	Good	Good
East Providence	407	James V Turner Reservoir	Good To Fair	Good To Fair	Good
Smithfield	126	Georgiaville Pond	Fair To Poor	Fair	Good to Fair
Smithfield	108	Stillwater Reservoir	Good	Good	Good
West Warwick	148	Arctic	Fair to Poor	Good	Poor
West Warwick	145	Natick Pond	Fair	Fair	Poor



Natick Dam (No. 145), Warwick & West Warwick

DEM will develop a revised inspection schedule in early 2008, based on the frequency requirements in the new Rules and Regulations for Dam Safety (see *Dam Safety Regulations* on page 9).

# Significant Hazard Dam Inspections

No significant hazard dams were inspected in 2007. As indicated under High Hazard Dam Inspections (above), DEM will develop a revised inspection schedule in early 2008, based on the frequency requirements in the new Rules and Regulations for Dam Safety (see *Dam Safety Regulations* on page 9).

#### Requested Inspections

State law requires DEM to inspect any dam upon a written request by a person owning property that would be subject to harm resulting from failure of the dam, or by a city or town official concerned with loss of life or damage to a highway or bridge resulting from the failure. The following 12 dams were inspected based on such requests or requests from some other concerned person:

TOWN	DAM NO.	DAM NAME	HAZARD CLASSIFICATION	REASON FOR INSPECTION REQUEST	OUTCOME
Coventry	186	Upper	Significant	Severe erosion & seepage	Valid – repaired
Coventry	187	Middle	Significant	Pond level dropping	Unfounded
Cumberland	79	Rawson	Low	Dam leaning	Unfounded
Glocester	29	Mower	Significant	Pond level lowered	Valid – no further action
Glocester	381	Sucker Brook	Significant	Pond emptied	Valid – repaired
Johnston	170	Simmons Upper	High	Leakage	Valid – minor leakage
North Providence	760	Louisquisset Flood Control	High	Dam cracked	Valid – minor cracks
Scituate	657	Betty Pond	Low	Dam breached	Valid – no further action
Scituate	160	Норе	Significant	Vegetation removal	Valid – no further action
Smithfield	116	Hopkins	Significant	Pond level lowered	Valid – no further action
Smithfield	121	Lower Sprague	Significant	Vegetation removal	Valid – no further action
Warwick	764	Grist Mill	High	Dam failing	Unfounded – seepage present

Dam number 29 (Mower) in Glocester was inspected following a complaint that the impoundment has been about 12 inches lower than usual. The dam owner indicated that the drain valve was inoperable. An inspection revealed that the pond was 12 inches lower than previously, however, this level is appropriate for this dam. The previous level exceeded the spillway capacity and was not an appropriate level for proper operation of the dam under normal conditions.

Dam number 79 (Rawson) in Cumberland was inspected following a complaint that the dam was leaning downstream. Although inspection revealed that wooden portions of the dam were deteriorated and leaking, it was not leaning.

Dam number 116 (Hopkins) in Smithfield was inspected following a complaint that the pond was about one foot lower than typical due to a lack of water being released from the next upstream dam (Slack, number 115). Inspection revealed that Slack pond was at an elevation of about six inches below the spillway and therefore not spilling water into Hopkins Pond. Hopkins pond was just above the elevation of the spillway. The high water mark on a nearby rock was about 6 inches higher. Seepage through the dam was observed on the upstream slope and was likely contributing to a lowered pond level. However, the current level appeared to be normal. The operator of the Slack Dam agreed to coordinate with the complainant and open the pond drain to allow flow into Hopkins Pond.

Dam number 121 (Lower Sprague) in Smithfield was inspected following a complaint that the owner was removing vegetation in the vicinity of the dam. Inspection and discussion with the owner revealed that he was attempting to drain pooled water from the base of the dam. Since the pooled water did not appear to be impacting the safety of the dam, DEM advised the owner to stop the clearing, to which he agreed.

Dam number 160 (Hope) in Scituate was inspected following a complaint that vegetation was being removed from the dam and surrounding areas. Inspection revealed that nearly all vegetation (brush and various size trees) were removed from the dam and downstream areas. Bare soil remained on much of the dam which the owner was advised to stabilize. DEM has taken enforcement action against the dam owner for removing vegetation in areas beyond that which is allowed for dam safety.

Dam number 170 (Simmons Upper) in Johnston was inspected following a complaint of seepage adjacent to the spillway. Inspection revealed the presence of flow where it should not have been. However, it could not be determined if the water was flowing through the dam or under the training wall's cap stone. The flow was clear and there did not appear to be an immediate safety concern.

Dam number 186 (Upper) in Coventry was inspected following a complaint that there was severe erosion (3 to 4 feet deep) and leakage adjacent to the spillway pipe. Upon inspection, the dam owner had already repaired the dam, which was functioning properly.

Dam number 187 (Middle) in Coventry was inspected following complaints that the pond level was dropping. Inspection revealed that the dam was operating properly. The corrugated metal pipes which made up the primary spillway were flowing about one third full and the pond appeared to be at its normal level.

Dam number 381 (Sucker Brook) in Glocester was inspected following a complaint that the wooden spillway / low level drain boards had failed. Inspection revealed that more than half of the pond depth had drained. The complainant, who was not the dam owner, installed replacement boards to allow the pond to restore to full depth.

Dam number 657 (Betty Pond) in Scituate was investigated following a complaint that the dam breached. Telephone conversations with the owner (a major drinking water supplier) indicated that the dam was operating properly. Water flow over the spillway, which is not well defined, is perpendicular to the adjacent road and may appear to be an overtopping or breached dam to passersby.

Dam number 760 (Louisquisset Flood Control) in North Providence was inspected following a complaint that the dam was cracked. Inspection of the dam, which consists of a concrete spillway/embankment with small end sections of earth embankment, contained a couple of cracks in the downstream face of the concrete. The cracks appeared to be pre-existing with vegetation growing in one of them. There were no indications of movement of the dam and it was uniformly aligned.

Dam number 764 (Grist Mill) in Warwick was inspected following a complaint that the dam was failing. Inspection revealed two areas of seepage from the base of the earthen embankment. The discharge from each area was estimated at no more than one gallon per minute of clear flow. Sediment was present in the pooled water created by the flow, which may indicate that material within the dam was carried with the flow. DEM is in the process of identifying the dam owner and will monitor the dam.



Areas of seepage at Grist Mill Dam (No. 764), Warwick

#### Other Inspections

The following dams were inspected as indicated:

TOWN	DAM NO.	DAM NAME	HAZARD CLASSIFICATION	REASON FOR INSPECTION
Charlestown	576	King Tom	Low	Repair request
Johnston	504	Dexter	Significant	Safety concerns
Scituate	160	Норе	Significant	Repair request

Dam number 160 (Hope) in Scituate was inspected following a request by the owner, who wanted to discuss repair on a eroded section of the earthen embankment. The owner later submitted a repair plan completed by an engineer for DEM approval.

Dam number 504 (Dexter) in Johnston. DEM contracted with GZA GeoEnvironmental, Inc. (GZA) to determine the hazard classifications of dams throughout the state (see *Grants to DEM* on page 12), including Dexter Dam. Although GZA was not tasked with inspecting the condition of the dams, they made a special note in their report when they observed a condition of concern. They made such a note in a draft report submitted to DEM, indicating a partially breached area that appeared to have been overtopped several times in recent history. They also recommended a detailed engineering inspection leading to reconstruction of the breached area as soon as possible. DEM then reviewed the dam file against field measurements and determined that the breached area was actually an emergency spillway. Although poorly maintained, the dam did not appear to be unsafe or require emergency action.

Dam number 576 (King Tom) in Charlestown was inspected following submittal of a repair request. The dam is under the jurisdiction of the Coastal Resources Management Council and DEM, and both agencies met with the dam owner's representative at the dam to clarify the proposed work. The work of concern to DEM included brush and tree removal and filling sink holes. Following receipt of additional documentation, both agencies approved the work.

#### DAM SAFETY REGULATIONS

In 2002, DEM began drafting Dam Safety Regulations to incorporate those recommendations from the Governor's Task Force on Dam Safety and Maintenance (see page 3) that can be implemented within the framework of the existing statute. In 2004, the draft regulations were about 90% complete.

In 2005, DEM completed a preliminary draft of the Dam Safety Regulations. DEM then invited former members of the Task Force to participate in an initial review of the draft Dam Safety Regulations and incorporated many of their suggestions into a revised draft. In conjunction with draft Dam Safety Regulations, DEM has been drafting amendments to the Freshwater Wetlands Regulations to streamline approvals for repair of high and significant hazard dams.

In October 2006, DEM held a workshop on the draft Dam Safety Regulations. About 55 people attended the 2 hour workshop, which resulted in many questions and comments, both at the workshop and following up in letters. In December 2006, DEM forwarded to the workshop attendees a written response to comments, along with revised draft regulations reflecting comments, as appropriate.

DEM then initiated the formal process of promulgating the regulations. On July 23, 2007, a notice was placed in the Providence Journal newspaper, notifying the public that DEM was seeking comment on the proposed Dam Safety Regulations at a public hearing to be held on August 23, 2007, at the DEM headquarters. About 10 people attended the public hearing and one person submitted formal comments (these comments were also previously submitted to DEM in a May 2007 letter, to which DEM responded in writing). The public comment period remained open following the hearing for 30 days until September 24, 2007; no additional comments were received.

Since no new comments on the proposed Dam Safety Regulations were received during the public hearing and comment period, DEM executed the regulations and filed them with the Secretary of State on November 30, 2007. The regulations, which are available on DEM's website at <a href="http://www.dem.ri.gov/pubs/regs/regs/compinsp/dams07.pdf">http://www.dem.ri.gov/pubs/regs/regs/compinsp/dams07.pdf</a>, became effective on December 20, 2007 and include the following:

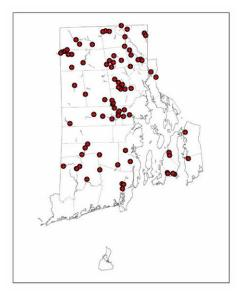
- Definitions of important terms including dam, hazard classifications, maintenance, repair and unsafe dam:
- Assignment of a hazard classification to each dam in the state inventory;
- Requirement that owners register their dams and notify DEM when ownership is transferred (no associated fee);
- A schedule for visual inspections of high and significant hazard dams;
- Procedure to streamline repair of high and significant hazard dams (no associated permit fee); and
- A procedure for dam owners to take emergency actions at high and significant hazard dams.

In June 2007, DEM's Freshwater Wetlands Regulations were amended to allow high and significant hazard dam repair requests to be approved under the Dam Safety Regulations. The Dam Safety Program will coordinate such requests with the Freshwater Wetlands Program.

#### DAM CLASSIFICATIONS

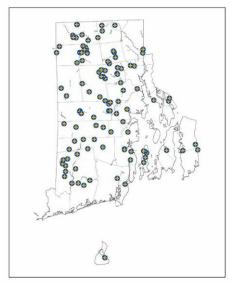
Inventoried dams are classified by size and hazard ratings. The size classification provides a relative description of small, medium or large, based on the storage capacity and height of the impounded water. The hazard classification relates to the probable consequences of failure or misoperation of the dam; it does not relate to the current condition or the likelihood of failure of the dam. The hazard classifications are defined in the Dam Safety Regulations, as follows:

High Hazard – means a dam where failure or misoperation will result in a probable loss of human life.



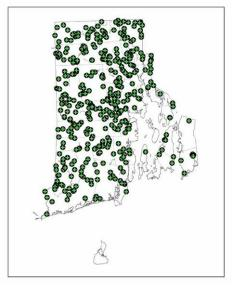
**High Hazard Dams** 

Significant Hazard – means a dam where failure or misoperation results in no probable loss of human life but can cause major economic loss, disruption of lifeline facilities or impact other concerns detrimental to the public's health, safety or welfare. Examples of major economic loss include washout of a state or federal highway, washout of two or more municipal roads, loss of vehicular access to residences, (e.g. a dead end road whereby emergency personnel could no longer access residences beyond the washout area) or damage to a few structures.



Significant Hazard Dams

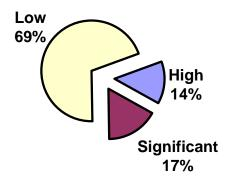
Low Hazard – means a dam where failure or misoperation results in no probable loss of human life and low economic losses.



Low Hazard Dams

On December 20, 2007, along with promulgation of the Dam Safety Regulations, hazard classifications for all active inventoried dams were finalized. There are 92 high hazard dams, 112 significant hazard dams and 468 low hazard dams, with a total active inventory of 672 dams. The following chart illustrates the percentage of dams in each classification:

# Hazard Classifications (Percent of Total Active Inventory)



#### DAM OWNER / CONTACT INFORMATION

DEM's records for the owners of dams that were previously classified as high or significant hazard are fairly accurate. Many of the dams which were previously classified as low hazard have been changed to significant or high hazard and the accuracy of owner information for these dams is questionable. DEM has identified about 40 dams with unknown or questionable owners and, using the FEMA grant, has contracted with two title search companies to identify the owners. The project should be complete by the end of March 2008, and owners of all 40 high and significant hazard dams will be known (pending sufficient funding).

Following identification of these owners and in accordance with the Dam Safety Regulations, DEM will formally notify each high and significant hazard dam owner of their dam's hazard classification, explain the appeals process and request contact information.

# **GRANTS TO DEM**

From 2000 through 2007, DEM received FEMA National Dam Safety Program grants totaling \$294,768. In 2003, DEM initiated a project to update the inventory of dams in the state. In conjunction with this project, DEM utilized \$181,011 of the grant funds to hire an engineering consultant to reassess the hazard classifications of 116 dams and to provide dam failure inundation maps for 81 high and significant hazard dams. Following completion of these services in 2007, all the high and significant hazard dams have documentation supporting the hazard classification and maps showing the approximate inundation area of a dam failure.

A typical inundation map is shown below. The failed dam is in the top left side of the photo and the purple area indicates the path of the released water.



Oak Swamp Dam (No. 168), Johnston

In 2006, DEM received a FEMA grant for \$26,776. In 2007, DEM used this grant to place a notice in a local newspaper describing the public hearing process for the proposed Dam Safety Regulations, hired a stenographer to record the hearing, contributed to the purchase of a large-format map printer, purchased a digital camera, three tablet computers to be used in emergency response situations, two desktop computers and a color laser printer and contracted with two title companies to research and identify owners of 40 high and significant hazard dams.

In 2007, DEM received \$26,862, which will be used to complete identification of dam owners, if necessary, to assist in the development of a data set to be installed on the tablet computers purchased in 2006 and possibly to contract with an engineering firm to assist with visual inspection of high hazard dams.

#### DAM SAFETY PRESENTATION

In April 2007, DEM was invited to speak at a meeting of the RI Society of Professional Engineers. DEM provided an overview of the Dam Safety Program and the then-proposed Dam Safety Regulations.

#### DEM OWNED DAM REPAIRS

DEM continued to move forward under its Capital Development Projects program, undertaking the engineering evaluation, design and reconstruction at the following DEM owned dam:

TOWN	DAM NO.	DAM NAME	HAZARD CLASSIFICATION
Cranston	166	Curran Upper	High

In 2007, DEM's engineering consultant performed an evaluation of the dam and completed 10% design plans. In 2008, it is expected that a consultant will be selected to develop the final design for the reconstruction project.

#### **EMERGENCY ACTION PLANS**

Chapter 46-19, Section 9 was amended in 2006 to require a city or town in which a high or significant hazard dam is located, and to require a state agency that owns a high or significant hazard dam, to complete by July 1, 2008, an Emergency Action Plan (EAP) for the dam (see *Statutes* on page 3). An EAP is a formal document that identifies potential emergency conditions at a dam and specifies preplanned actions to be followed to minimize loss-of-life and property damage. The law mandates that Rhode Island's Emergency Management Agency (EMA) coordinate development of the EAPs, and must give final approval for an EAP to be considered complete. The law also requires DEM and the Rhode Island League of Cities and Towns to cooperate with EMA.

State owned high and significant hazard dams are as follows:

TOWN	DAM NO.	DAM NAME	HAZARD CLASSIFICATION	OWNER
CRANSTON	198	CURRAN LOWER RESERVOIR	HIGH	RIDEM PARKS & RECREATION
CRANSTON	166	CURRAN UPPER RESERVOIR	HIGH	RIDEM PARKS & RECREATION
CRANSTON	340	MESHANTICUT PARK POND	SIGNIFICANT	RIDEM PARKS & RECREATION
EXETER	221	BROWNING MILL POND	HIGH	RIDEM FISH & WILDLIFE
FOSTER	347	YOUNG'S POND	SIGNIFICANT	RIDEM FISH & WILDLIFE
GLOCESTER	566	BOWDISH RESERVOIR	HIGH	RIDEM FORESTRY
GLOCESTER	018	BURLINGAME RESERVOIR UPPER	HIGH	RIDEM FISH & WILDLIFE
GLOCESTER	499	DURFEE HILL WILDLIFE MARSH #2	SIGNIFICANT	RIDEM FISH & WILDLIFE
HOPKINTON / RICHMOND	245	HOPE VALLEY MILL POND	SIGNIFICANT	RIDEM FISH & WILDLIFE
HOPKINTON / RICHMOND	216	WYOMING UPPER	HIGH	RIDEM FISH & WILDLIFE
LINCOLN	102	OLNEY POND	HIGH	RIDEM PARKS & RECREATION
LITTLE COMPTON	474	SIMMONS POND	SIGNIFICANT	RIDEM FISH & WILDLIFE
NORTH KINGSTOWN	444	SILVER SPRING LAKE	SIGNIFICANT	RIDEM FISH & WILDLIFE
SMITHFIELD	108	STILLWATER RESERVOIR	HIGH	RIDEM FISH & WILDLIFE

In October 2007, EMA presented a draft EAP template to DEM and the League of Cities and Towns for review. DEM provided comments to EMA which made changes to the template and finalized it.

The EAP template was presented to city and town officials in January 2008. DEM will provide dam failure inundation maps for high and significant hazard dams to the municipalities for use in developing the EAP.

# TECHNICAL GUIDANCE DOCUMENT

DEM has made available a document titled, *Dam Safety – An Owner's Guidance Manual*, prepared by FEMA and the state of Colorado. The document is available on DEM's website at <a href="http://www.dem.ri.gov/programs/benviron/compinsp/pdf/damguide.pdf">http://www.dem.ri.gov/programs/benviron/compinsp/pdf/damguide.pdf</a>.

#### DAM MANAGEMENT DISTRICTS

Under state law, municipalities have the authority to create dam management districts to collect funds for the maintenance and repair of dams within their boundaries. In 2007, DEM was aware of three municipalities that were considering creating such districts.

DEM attended a meeting with the Town of Burrillville and local residents in March 2007. Discussions involved creating a management district for the Pascoag Reservoir Upper Dam (No. 16), which is a privately owned, high hazard dam.

In April 2007, DEM met with Smithfield's Town Planner to discuss the Town's interest in creating a townwide management district for all dams within the Town boundaries.

DEM also attended a public workshop held by the Town of Exeter in August 2007, regarding their interest in creating a management district for Boone Lake Dam (No. 219), a privately owned, high hazard dam.

#### PROFESSIONAL ASSOCIATIONS

Rhode Island has been a member of ASDSO since its inception in Denver, Colorado in 1984. ASDSO membership consists of state representatives along with corporate and individual members representing dam owners and professional engineering firms. ASDSO was formed to serve these initial functions:

- Improve efficiency and effectiveness of state dam safety programs;
- Foster public awareness;
- Facilitate inter-organizational, intergovernmental and interstate cooperation;
- Assist the dam safety community and provide a forum for the exchange of information;
- Provide representation of dam safety interests before state legislatures and before Congress; and
- Manage the association effectively through internal policies and procedures.

ASDSO has helped to improve dam safety in Rhode Island mainly through its sponsorship of regional dam safety workshops and its national annual conferences.

# **PROGRAM LIMITATIONS**

#### **STAFFING**

Currently, the Dam Safety Program has a staff of 1.2 full time equivalents, consisting of one full time engineer/inspector, 0.1 supervisory and 0.1 administrative/clerical. To successfully meet the requirements of the current statute, DEM estimates one additional full time engineer/inspector is necessary.

# FINANCIAL ASSISTANCE FOR REPAIRS

The Governor's Dam Safety and Maintenance Task Force concluded that repairs to bring all Rhode Island dams up to current safety standards could cost on average as much as \$800,000 per dam. Unfortunately, the state is not able to offer any financial assistance for these repairs. In many cases, the costs are so overwhelming that even if the state were to offer a repair loan, the owner could not afford to repay it. Creative financial assistance will be a key element for improving the condition of dams in the state.

The Governor and General Assembly recognized the need for financial assistance and enacted legislation to assist owners with the cost of dam repair. Legislation was enacted in 2001, authorizing the Clean Water Finance Agency to issue loans for projects associated with dam safety and in 2005 authorizing municipalities to create dam management districts to, among other things, collect funds for the maintenance and repair of dams.

# INSPECTION LIMITATIONS

By law, DEM is required to cause to be inspected all the dams in the state. However, the visual inspections performed by the Dam Safety Program do not involve full engineering analyses of the structural integrity of dams. DEM does not have the staff or the financial resources to ensure that such inspections are completed. Although a visual inspection can provide indicators of underlying problems, an engineering analysis is needed to more fully assess the condition of the dam.

#### **TECHNICAL GUIDANCE DOCUMENTS**

As indicated above, DEM promulgated Dam Safety Regulations in December 2007. A next step will be to develop technical guidance documents for distribution to high and significant hazard dam owners. Such a document would assist the regulated community and consultants understand what is expected of a dam owner.

This completes the annual report on dam safety and the activities performed by DEM in 2007. For further information on the Dam Safety Program please contact David Chopy at (401) 222-1360.

BARRINGTON   MUSSACHUCK CREEKTRIB   ECHO LAKE   570   SIGNIFICANT	TOWN	RIVER	DAM NAME	STATE ID	HAZARD (12/2007)
BRISTOL   MOUNT HOPE BAY-TRIB   MOUNT HOPE FARM LOVER   662   LOW	BARRINGTON	MUSSACHUCK CREEK-TRIB	ECHO LAKE	570	SIGNIFICANT
BIRSTOL	BARRINGTON	UNNAMED	NEW MEADOW NECK	661	LOW
BIRSTOL	BRISTOL	MOUNT HOPE BAY-TRIB	MOUNT HOPE FARM UPPER	662	LOW
BURRILLVILLE   BLACKHONE BROOK   WAKEFIELD POND   481   LOW	BRISTOL	MOUNT HOPE BAY-TRIB	MOUNT HOPE FARM LOWER	663	
BURRILLYILLE   BRANCH RIVER   OAKLAND POND   0.37   LOW	BRISTOL	UNNAMED STREAM	STATE STREET POND	409	SIGNIFICANT
BURRILLYILLE   BRANCH RIVER   MOHEGEAN   0.38   LOW	BURRILLVILLE	BLACKMORE BROOK	WAKEFIELD POND	481	LOW
BURRILLYILLE   BRANCH RIVER   MOHEGAN   040   LOW   BURRILLYILLE   BRANCH RIVER   NASOWILLE POND   041   LOW   BURRILLYILLE   BRANCH RIVER TIBB   BLACK HUT POND   512   LOW   BURRILLYILLE   BRANCH RIVER TIBB   BLACK HUT POND   512   LOW   BURRILLYILLE   BRANCH RIVER TIBB   MERCANTUM FARM POND   634   LOW   BURRILLYILLE   BRANCH RIVER TIBB   MERCANTUM FARM POND   634   LOW   BURRILLYILLE   BRANCH RIVER TIBB   MERCANTUM FARM POND   634   LOW   BURRILLYILLE   CHEPACHET RIVER   MAPLEVILLE POND   010   HIGH   BURRILLYILLE   CHEPACHET RIVER   MAPLEVILLE POND   015   SIGNIFICANT   BURRILLYILLE   CLEAR RIVER   WALLUM LAVE   001   SIGNIFICANT   BURRILLYILLE   CLEAR RIVER   WALLUM LAVE   000   SIGNIFICANT   BURRILLYILLE   CLEAR RIVER   PRENDERGAST MILL POND   004   LOW   BURRILLYILLE   CLEAR RIVER   PRENDERGAST MILL POND   005   LOW   BURRILLYILLE   CLEAR RIVER   PRENDERGAST MILL POND   006   LOW   BURRILLYILLE   CLEAR RIVER-TIBB   BANKER FARM POND   524   LOW   BURRILLYILLE   CLEAR RIVER-TIBB   ROSS POND   536   SIGNIFICANT   BURRILLYILLE   CLEAR RIVER-TIBB   KNBB ROAD POND   536   SIGNIFICANT   BURRILLYILLE   CLEAR RIVER-TIBB   KNBB ROAD POND   536   SIGNIFICANT   BURRILLYILLE   CLEAR RIVER-TIBB   KNBB ROAD POND   536   SIGNIFICANT   BURRILLYILLE   LELAND BROOK   RICHARDSON MARSH   604   LOW   BURRILLYILLE   LELAND BROOK   RICHARDSON MARSH   604   LOW   BURRILLYILLE   LELAND BROOK   RICHARDSON MARSH   604   LOW   BURRILLYILLE   PASCOAG RIVER   AMERICAN MILL POND   536   SIGNIFICANT   BURRILLYILLE   RANDON BROOK	BURRILLVILLE	BRANCH RIVER	OAKLAND POND	037	LOW
BURRILLVILLE   BRANCH RIVER   NASONVILLE POND   041   LOW	BURRILLVILLE	BRANCH RIVER	GLENDALE	038	LOW
BURRILLYILLE   BRANCH RIVER-TRIB   BLACK HUT POND   512   LOW	BURRILLVILLE	BRANCH RIVER	MOHEGAN	040	LOW
BURRILLYILLE   BRANCH RIVER-TRIB   LAPHAM   633	BURRILLVILLE	BRANCH RIVER	NASONVILLE POND	041	LOW
BURRILLVILLE   BRANCH RIVER-TRIB   MERCANTUM FARM POND   634   LOW	BURRILLVILLE	BRANCH RIVER-TRIB	BLACK HUT POND	512	LOW
BURRILLVILLE   BRANDY BROOK   PASCOAR RESERVOIR UPPER   016   HIGH	BURRILLVILLE	BRANCH RIVER-TRIB	LAPHAM	633	LOW
BURRILLYILLE   CHEPACHET RIVER   GILLERAN POND   010   HIGH	BURRILLVILLE	BRANCH RIVER-TRIB	MERCANTUM FARM POND	634	LOW
BURRILLVILLE	BURRILLVILLE	BRANDY BROOK	PASCOAG RESERVOIR UPPER	016	HIGH
BURRILLVILLE	BURRILLVILLE	CHEPACHET RIVER	MAPLEVILLE POND	010	HIGH
BURRILLVILLE	BURRILLVILLE	CHEPACHET RIVER	GILLERAN POND	035	SIGNIFICANT
BURRILLVILLE	BURRILLVILLE	CLEAR RIVER	WALLUM LAKE	001	SIGNIFICANT
BURRILLVILLE	BURRILLVILLE	CLEAR RIVER	WALLUM LAKE POOL	002	LOW
BURRILLVILLE	BURRILLVILLE	CLEAR RIVER	WILSON RESERVOIR	003	HIGH
BURRILLVILLE	BURRILLVILLE	CLEAR RIVER	PRENDERGAST MILL POND	004	LOW
BURRILLVILLE	BURRILLVILLE	CLEAR RIVER	GREEN SHODDY MILL POND	005	LOW
BURRILLVILLE	BURRILLVILLE	CLEAR RIVER	PREMIER MILL POND	006	LOW
BURRILLVILLE	BURRILLVILLE	CLEAR RIVER-TRIB	BARKER FARM POND	490	LOW
BURRILLVILLE   HERRING BROOK   SPRING LAKE   039 SIGNIFICANT   BURRILLVILLE   HERRING BROOK   SPRING LAKE   039 SIGNIFICANT   BURRILLVILLE   KEACH BROOK   SPRING LAKE   039 SIGNIFICANT   BURRILLVILLE   KEACH BROOK   RICHARDSON MARSH   604 LOW   BURRILLVILLE   LEESON BROOK   BUCK HILL POND   496 LOW   BURRILLVILLE   LELAND BROOK   BUCK HILL POND   496 LOW   BURRILLVILLE   MARY BROWN BROOK   WILBUR POND   506 LOW   BURRILLVILLE   MARY BROWN BROOK   WILBUR POND   572 HIGH   BURRILLVILLE   PASCOAG RIVER   HARRISVILLE POND   008 SIGNIFICANT   BURRILLVILLE   PASCOAG RIVER   AMERICAN MILL POND   011 LOW   BURRILLVILLE   PASCOAG RIVER   AMERICAN MILL POND   014 LOW   BURRILLVILLE   PASCOAG RIVER   AKELA POND   014 LOW   BURRILLVILLE   PASCOAG RIVER   UNION MILL POND   015 SIGNIFICANT   BURRILLVILLE   PASCOAG RIVER   UNION MILL POND   042 LOW   BURRILLVILLE   PASCOAG RIVER   UNION MILL POND   042 LOW   BURRILLVILLE   RANKIN BROOK   LAKE BEL AIR   054 LOW   BURRILLVILLE   ROUNDTOP BROOK   ROUND TOP POND   042 LOW   BURRILLVILLE   ROUNDTOP BROOK   LITTLE ROUNDTOP POND   042 LOW   BURRILLVILLE   ROUNDTOP BROOK   LITTLE ROUNDTOP POND   047 SIGNIFICANT   BURRILLVILLE   TARKIN BROOK   LITTLE ROUNDTOP POND   049 SIGNIFICANT   BURRILLVILLE   TARKIN BROOK   TARKILN MILL POND   049 SIGNIFICANT   BURRILLVILLE   TARKIN BROOK   TARKILN MILL POND   050 SIGNIFICANT   BURRILLVILLE   TARKIN BROOK   TARKILN MILL POND   051 SIGNIFICANT   BURRILLVILLE   TARKIN BROOK   TARKILN MILL POND   053 LOW    CHARLESTOWN   CEDAR SWAMP BROOK   GOBELLE POND   487 LOW   CHARLESTOWN   CE					LOW
BURRILLVILLE HERRING BROOK SPRING LAKE 0.39 SIGNIFICANT BURRILLVILLE KEACH BROOK RICHARDSON MARSH 604 LOW BURRILLVILLE LEESON BROOK BUCK HILL POND 496 LOW BURRILLVILLE LEESON BROOK BUCK HILL POND 496 LOW BURRILLVILLE LEESON BROOK BUCK HILL POND 506 LOW BURRILLVILLE LELAND BROOK-TRIB SHIELDS FARM POND 506 LOW BURRILLVILLE MARY BROWN BROOK WILBUR POND 572 HIGH BURRILLVILLE PASCOAG RIVER HARRISVILLE POND 0.08 SIGNIFICANT BURRILLVILLE PASCOAG RIVER HARRISVILLE POND 0.08 SIGNIFICANT BURRILLVILLE PASCOAG RIVER AMERICAN MILL POND 0.11 LOW BURRILLVILLE PASCOAG RIVER AMERICAN MILL POND 0.15 SIGNIFICANT BURRILLVILLE PASCOAG RIVER AMERICAN MILL POND 0.15 SIGNIFICANT BURRILLVILLE PASCOAG RIVER WINDOW MILL POND 0.15 SIGNIFICANT BURRILLVILLE ROUNDTOP BROOK LAKE BEL AIR 0.54 LOW BURRILLVILLE ROUNDTOP BROOK LAKE BEL AIR 0.54 LOW BURRILLVILLE ROUNDTOP BROOK ROUND TOP POND 0.42 LOW BURRILLVILLE ROUNDTOP BROOK LITTLE ROUNDTOP POND 0.51 LOW BURRILLVILLE SUCKER BROOK SUCKER POND 0.27 SIGNIFICANT BURRILLVILLE SUCKER BROOK SUCKER POND 0.27 SIGNIFICANT BURRILLVILLE TARKILN BROOK TRUDT POND 0.55 SIGNIFICANT BURRILLVILLE TARKILN BROOK TROUT POND 0.56 SIGNIFICANT TROUT POND 0.56 SIGNIFICANT POND 0.56 SIGNIFICANT POND 0.57 SIGNIFICANT POND 0.58	BURRILLVILLE	CLEAR RIVER-TRIB	ROSS POND	565	SIGNIFICANT
BURRILLVILLE LESON BROOK BUCK HIL POND 496 LOW BURRILLVILLE LELAND BROOK BUCK HIL POND 506 LOW BURRILLVILLE LELAND BROOK BUCK HIL POND 506 LOW BURRILLVILLE MARY BROWN BROOK WILBUR POND 572 HIGH BURRILLVILLE MARY BROWN BROOK WILBUR POND 572 HIGH BURRILLVILLE PASCOAG RIVER HARRISVILLE POND 088 SIGNIFICANT BURRILLVILLE PASCOAG RIVER AMERICAN MILL POND 011 LOW BURRILLVILLE PASCOAG RIVER AMERICAN MILL POND 014 LOW BURRILLVILLE PASCOAG RIVER AMERICAN MILL POND 015 SIGNIFICANT BURRILLVILLE PASCOAG RIVER WILL POND 015 SIGNIFICANT BURRILLVILLE ROUNDTOP BROOK LAKE BEL AIR 054 LOW BURRILLVILLE ROUNDTOP BROOK LAKE BEL AIR 054 LOW BURRILLVILLE ROUNDTOP BROOK LAKE BEL AIR 054 LOW BURRILLVILLE ROUNDTOP BROOK LITTLE ROUNDTOP POND 042 LOW BURRILLVILLE ROUNDTOP BROOK LITTLE ROUNDTOP POND 050 LOW BURRILLVILLE SUCKER BROOK SUCKER PROND 027 SIGNIFICANT BURRILLVILLE TARKILN BROOK TARKILN POND 050 SIGNIFICANT BURRILLVILLE TARKILN BROOK TARKILN POND 050 SIGNIFICANT BURRILLVILLE TARKILN BROOK NICHOLS POND 051 SIGNIFICANT BURRILLVILLE TARKILN BROOK NICHOLS POND 053 SIGNIFICANT BURRILLVILLE TARKILN BROOK NICHOLS POND 056 SIGNIFICANT BURRILLVILLE TARKILN BROOK NICHOLS POND 056 LOW CENTRAL FALLS / CUMBERLAND 063 LOW CENTRAL FALLS / PAWTUCKET BLACKSTONE RIVER CARRESTOWN CEDAR SWAMP BROOK OND 064 LOW CHARLESTOWN CEDAR SWAMP BROOK OND 065 SIGNIFICANT CHARLESTOWN PASQUISET BROOK-TRIB MCLEOP FARM POND 064 LOW CHARLESTOWN PASQUISET BROOK-TRIB MCLEOP FARM POND 064 LOW	BURRILLVILLE	CLEAR RIVER-TRIB	KNIBB ROAD POND	638	LOW
BURRILLVILLE LESON BROOK BUCK HIL POND 496 LOW BURRILLVILLE LELAND BROOK BUCK HIL POND 506 LOW BURRILLVILLE LELAND BROOK BUCK HIL POND 506 LOW BURRILLVILLE MARY BROWN BROOK WILBUR POND 572 HIGH BURRILLVILLE MARY BROWN BROOK WILBUR POND 572 HIGH BURRILLVILLE PASCOAG RIVER HARRISVILLE POND 088 SIGNIFICANT BURRILLVILLE PASCOAG RIVER AMERICAN MILL POND 011 LOW BURRILLVILLE PASCOAG RIVER AMERICAN MILL POND 014 LOW BURRILLVILLE PASCOAG RIVER AMERICAN MILL POND 015 SIGNIFICANT BURRILLVILLE PASCOAG RIVER WILL POND 015 SIGNIFICANT BURRILLVILLE ROUNDTOP BROOK LAKE BEL AIR 054 LOW BURRILLVILLE ROUNDTOP BROOK LAKE BEL AIR 054 LOW BURRILLVILLE ROUNDTOP BROOK LAKE BEL AIR 054 LOW BURRILLVILLE ROUNDTOP BROOK LITTLE ROUNDTOP POND 042 LOW BURRILLVILLE ROUNDTOP BROOK LITTLE ROUNDTOP POND 050 LOW BURRILLVILLE SUCKER BROOK SUCKER PROND 027 SIGNIFICANT BURRILLVILLE TARKILN BROOK TARKILN POND 050 SIGNIFICANT BURRILLVILLE TARKILN BROOK TARKILN POND 050 SIGNIFICANT BURRILLVILLE TARKILN BROOK NICHOLS POND 051 SIGNIFICANT BURRILLVILLE TARKILN BROOK NICHOLS POND 053 SIGNIFICANT BURRILLVILLE TARKILN BROOK NICHOLS POND 056 SIGNIFICANT BURRILLVILLE TARKILN BROOK NICHOLS POND 056 LOW CENTRAL FALLS / CUMBERLAND 063 LOW CENTRAL FALLS / PAWTUCKET BLACKSTONE RIVER CARRESTOWN CEDAR SWAMP BROOK OND 064 LOW CHARLESTOWN CEDAR SWAMP BROOK OND 065 SIGNIFICANT CHARLESTOWN PASQUISET BROOK-TRIB MCLEOP FARM POND 064 LOW CHARLESTOWN PASQUISET BROOK-TRIB MCLEOP FARM POND 064 LOW	BURRILLVILLE	HERRING BROOK	SPRING LAKE	039	SIGNIFICANT
BURRILLVILLE  LELAND BROOK-TRIB  SHIELDS FARM POND  506  LOW  MARY BROWN BROOK  WILBUR POND  572  HIGH  BURRILLVILLE  PASCOAG RIVER  HARRISVILLE POND  008  SIGNIFICANT  BURRILLVILLE  PASCOAG RIVER  AMERICAN MILL POND  011  LOW  BURRILLVILLE  PASCOAG RIVER  AKELA POND  014  LOW  BURRILLVILLE  PASCOAG RIVER  AKELA POND  015  SIGNIFICANT  BURRILLVILLE  PASCOAG RIVER  UNION MILL POND  015  SIGNIFICANT  BURRILLVILLE  PASCOAG RIVER-TRIB  KINIBB FARM POND  429  LOW  BURRILLVILLE  RANKIN BROOK  LAKE BEL AIR  054  LOW  BURRILLVILLE  ROUNDTOP BROOK  ROUND TOP POND  042  LOW  BURRILLVILLE  ROUNDTOP BROOK  ILITTLE ROUNDTOP POND  501  BURRILLVILLE  BURRILLVILLE  SUCKER BROOK  SUCKER POND  027  SIGNIFICANT  BURRILLVILLE  BURRILLVILLE  SUCKER BROOK  SUCKER POND  027  SIGNIFICANT  BURRILLVILLE  TARKILN BROOK  TARKILN POND  049  SIGNIFICANT  BURRILLVILLE  TARKILN BROOK  TARKILN POND  050  SIGNIFICANT  BURRILLVILLE  TARKILN BROOK  TARKILN POND  051  SIGNIFICANT  BURRILLVILLE  TARKILN BROOK  TARKILN POND  050  SIGNIFICANT  BURRILLVILLE  TARKILN BROOK  TARKILN POND  051  SIGNIFICANT  BURRILLVILLE  TARKILN BROOK  TROUT POND  063  LOW  CENTRAL FALLS / CUMBERLAND  BLACKSTONE RIVER  CENTRAL FALLS POND  063  LOW  CENTRAL FALLS / PAWTUCKET  BLACKSTONE RIVER  CENTRAL FALLS POND  064  LOW  CHARLESTOWN  CEDAR SWAMP BROOK  INDIAN CEDAR SWAMP  279  LOW  CHARLESTOWN  CEDAR SWAMP BROOK  INDIAN CEDAR SWAMP  PASCOAGRIVER  MILLOND	BURRILLVILLE	KEACH BROOK	RICHARDSON MARSH	604	
BURRILLVILLE MARY BROWN BROOK WILBUR POND 572 HIGH BURRILLVILLE PASCOAG RIVER HARRISVILLE POND 008 SIGNIFICANT BURRILLVILLE PASCOAG RIVER AMERICAN MILL POND 011 LOW BURRILLVILLE PASCOAG RIVER AMERICAN MILL POND 0114 LOW BURRILLVILLE PASCOAG RIVER AKELA POND 014 LOW BURRILLVILLE PASCOAG RIVER UNION MILL POND 015 SIGNIFICANT BURRILLVILLE PASCOAG RIVER UNION MILL POND 015 SIGNIFICANT BURRILLVILLE PASCOAG RIVER-TRIB KNIBB FARM POND 429 LOW BURRILLVILLE RANKIN BROOK LAKE BEL AIR 054 LOW BURRILLVILLE ROUNDTOP BROOK ROUND TOP POND 042 LOW BURRILLVILLE ROUNDTOP BROOK LITTLE ROUNDTOP POND 501 LOW BURRILLVILLE SUCKER BROOK SUCKER POND 5027 SIGNIFICANT BURRILLVILLE SUCKER BROOK SUCKER POND 049 SIGNIFICANT BURRILLVILLE TARKILN BROOK TARKILN MILL POND 050 SIGNIFICANT BURRILLVILLE TARKILN BROOK TARKILN POND 050 SIGNIFICANT BURRILLVILLE TARKILN BROOK NICHOLS POND 051 SIGNIFICANT BURRILLVILLE TARKILN BROOK NICHOLS POND 051 SIGNIFICANT BURRILLVILLE TARKILN BROOK NICHOLS POND 051 SIGNIFICANT BURRILLVILLE TARKILN BROOK TOWN NICHOLS POND 063 LOW CENTRAL FALLS / CUMBERLAND BLACKSTONE RIVER VALLEY FALLS POND 063 LOW CENTRAL FALLS / CUMBERLAND BLACKSTONE RIVER VALLEY FALLS POND 063 LOW CENTRAL FALLS / CUMBERLAND BLACKSTONE RIVER CENTRAL FALLS 064 LOW CHARLESTOWN CEDAR SWAMP BROOK INDIAN CEDAR SWAMP 279 LOW CHARLESTOWN OF DAS WILLE DOND 1441 LOW CHARLESTOWN PASQUISET BROOK-TRIB MCLEOD FARM POND 1441 LOW	BURRILLVILLE	LEESON BROOK	BUCK HILL POND	496	LOW
BURRILLVILLE PASCOAG RIVER AMERICAN MILL POND 008 SIGNIFICANT BURRILLVILLE PASCOAG RIVER AMERICAN MILL POND 011 LOW BURRILLVILLE PASCOAG RIVER AKELA POND 014 LOW BURRILLVILLE PASCOAG RIVER UNION MILL POND 015 SIGNIFICANT BURRILLVILLE PASCOAG RIVER UNION MILL POND 015 SIGNIFICANT BURRILLVILLE PASCOAG RIVER-TRIB KNIBB FARM POND 429 LOW BURRILLVILLE RANKIN BROOK LAKE BEL AIR 054 LOW BURRILLVILLE ROUNDTOP BROOK ROUND TOP POND 042 LOW BURRILLVILLE ROUNDTOP BROOK ROUND TOP POND 042 LOW BURRILLVILLE ROUNDTOP BROOK LITTLE ROUNDTOP POND 501 LOW BURRILLVILLE SUCKER BROOK SUCKER POND 027 SIGNIFICANT BURRILLVILLE TARKILN BROOK TARKILN MILL POND 049 SIGNIFICANT BURRILLVILLE TARKILN BROOK TARKILN POND 050 SIGNIFICANT BURRILLVILLE TARKILN BROOK TARKILN POND 050 SIGNIFICANT BURRILLVILLE TARKILN BROOK TORN NICHOLS POND 051 SIGNIFICANT BURRILLVILLE TARKILN BROOK TORN NICHOLS POND 052 SIGNIFICANT BURRILLVILLE TARKILN BROOK TORN NICHOLS POND 053 LOW CENTRAL FALLS / CUMBERLAND BLACKSTONE RIVER VALLEY FALLS POND 063 LOW CENTRAL FALLS / PAWTUCKET BLACKSTONE RIVER CENTRAL FALLS 064 LOW CHARLESTOWN CEDAR SWAMP BROOK GOBEILLE POND 487 LOW CHARLESTOWN CEDAR SWAMP BROOK GOBEILLE POND 487 LOW CHARLESTOWN PASQUISET BROOK-TRIB CROSS MILLS 758 SIGNIFICANT	BURRILLVILLE	LELAND BROOK-TRIB	SHIELDS FARM POND	506	LOW
BURRILLVILLE  PASCOAG RIVER  AKELA POND  O11  LOW  PASCOAG RIVER  AKELA POND  O15  SIGNIFICANT  BURRILLVILLE  PASCOAG RIVER  UNION MILL POND  O15  SIGNIFICANT  BURRILLVILLE  PASCOAG RIVER-TRIB  KNIBB FARM POND  429  LOW  BURRILLVILLE  RANKIN BROOK  LAKE BEL AIR  O54  LOW  BURRILLVILLE  ROUNDTOP BROOK  BURRILLVILLE  ROUNDTOP BROOK  LITTLE ROUNDTOP POND  O27  SIGNIFICANT  BURRILLVILLE  BURRILLVILLE  SUCKER BROOK  SUCKER POND  O27  SIGNIFICANT  BURRILLVILLE  BURRILLVILLE  TARKILN BROOK  TARKILN MILL POND  O49  SIGNIFICANT  BURRILLVILLE  BURRILLVILLE  TARKILN BROOK  TARKILN POND  O50  SIGNIFICANT  BURRILLVILLE  TARKILN BROOK  TARKILN POND  O50  SIGNIFICANT  BURRILLVILLE  TARKILN BROOK  TARKILN BROOK  TARKILN POND  O50  SIGNIFICANT  BURRILLVILLE  TARKILN BROOK  TARKILN POND  O50  SIGNIFICANT  BURRILLVILLE  TARKILN BROOK  TARKILN POND  O51  SIGNIFICANT  BURRILLVILLE  TARKILN BROOK  TARKILN POND  O50  SIGNIFICANT  BURRILLVILLE  TARKILN BROOK  TARKILN POND  O51  SIGNIFICANT  BURRILLVILLE  TARKILN BROOK  TROUT POND  O51  SIGNIFICANT  BURRILLVILLE  TARKILN BROOK  TROUT POND  O51  SIGNIFICANT  BURRILLVILLE  TARKILN BROOK  TROUT POND  O51  SIGNIFICANT  D51  SIGNIFICANT  D63  LOW  CENTRAL FALLS / CUMBERLAND  BLACKSTONE RIVER  VALLEY FALLS POND  O63  LOW  CENTRAL FALLS / PAWTUCKET  BLACKSTONE RIVER  CENTRAL FALLS  O64  LOW  CHARLESTOWN  CEDAR SWAMP BROOK  INDIAN CEDAR SWAMP  279  LOW  CHARLESTOWN  CHARLESTOWN  NINIGRET POND-TRIB  CROSS MILLS  T60  CHARLESTOWN  NINIGRET POND-TRIB  CROSS MILLS  T60  CHARLESTOWN  NINIGRET BOOK-TRIB  MCLEOD FARM POND	BURRILLVILLE	MARY BROWN BROOK	WILBUR POND	572	HIGH
BURRILLVILLE PASCOAG RIVER UNION MILL POND 015 SIGNIFICANT BURRILLVILLE PASCOAG RIVER UNION MILL POND 015 SIGNIFICANT BURRILLVILLE PASCOAG RIVER-TRIB KNIBB FARM POND 429 LOW BURRILLVILLE RANKIN BROOK LAKE BEL AIR 054 LOW BURRILLVILLE ROUNDTOP BROOK ROUND TOP POND 042 LOW BURRILLVILLE ROUNDTOP BROOK LITTLE ROUNDTOP POND 042 LOW BURRILLVILLE ROUNDTOP BROOK SUCKER POND 027 SIGNIFICANT BURRILLVILLE SUCKER BROOK SUCKER POND 027 SIGNIFICANT BURRILLVILLE TARKILN BROOK TARKILN MILL POND 049 SIGNIFICANT BURRILLVILLE TARKILN BROOK TARKILN POND 050 SIGNIFICANT BURRILLVILLE TARKILN BROOK NICHOLS POND 051 SIGNIFICANT BURRILLVILLE TARKILN BROOK NICHOLS POND 051 SIGNIFICANT BURRILLVILLE TARKILN BROOK TORD 051 SIGNIFICANT BURRILLVILLE TARKILN BROOK NICHOLS POND 051 SIGNIFICANT BURRILLVILLE TARKILN BROOK NICHOLS POND 056 SIGNIFICANT BURRILLVILLE TROUT POND 056 SIGNIFICANT BURRILLVILLE TROUT POND 056 SIGNIFICANT CENTRAL FALLS / CUMBERLAND SLACKSTONE RIVER CENTRAL FALLS 064 LOW CENTRAL FALLS / PAWTUCKET SLACKSTONE RIVER CENTRAL FALLS 064 LOW CHARLESTOWN CEDAR SWAMP BROOK GOBEILLE POND 487 LOW CHARLESTOWN SIGNIFICANT CHARLESTOWN NINIGRET POND-TRIB CROSS MILLS 758 SIGNIFICANT CHARLESTOWN PASQUISET BROOK-TRIB MCLEOD FARM POND 441 LOW	BURRILLVILLE	PASCOAG RIVER	HARRISVILLE POND	008	SIGNIFICANT
BURRILLVILLE PASCOAG RIVER UNION MILL POND 015 SIGNIFICANT BURRILLVILLE PASCOAG RIVER-TRIB KNIBB FARM POND 429 LOW BURRILLVILLE RANKIN BROOK LAKE BEL AIR 054 LOW BURRILLVILLE ROUNDTOP BROOK ROUND TOP POND 042 LOW BURRILLVILLE ROUNDTOP BROOK LITTLE ROUNDTOP POND 501 LOW BURRILLVILLE SUCKER BROOK SUCKER POND 027 SIGNIFICANT BURRILLVILLE TARKILN BROOK TARKILN MILL POND 049 SIGNIFICANT BURRILLVILLE TARKILN BROOK TARKILN POND 050 SIGNIFICANT BURRILLVILLE TARKILN BROOK NICHOLS POND 051 SIGNIFICANT BURRILLVILLE TARKILN BROOK NICHOLS POND 052 LOW CENTRAL FALLS / CUMBERLAND BLACKSTONE RIVER VALLEY FALLS POND 053 LOW CENTRAL FALLS / PAWTUCKET BLACKSTONE RIVER CENTRAL FALLS 064 LOW CHARLESTOWN CEDAR SWAMP BROOK INDIAN CEDAR SWAMP 279 LOW CHARLESTOWN CEDAR SWAMP BROOK GOBEILLE POND 487 LOW CHARLESTOWN OEDAR SWAMP BROOK GOBEILLE POND 487 LOW CHARLESTOWN PASQUISET BROOK-TRIB MCLEOD FARM POND 441 LOW	BURRILLVILLE	PASCOAG RIVER	AMERICAN MILL POND	011	LOW
BURRILLVILLE PASCOAG RIVER-TRIB KNIBB FARM POND 429 LOW BURRILLVILLE RANKIN BROOK LAKE BEL AIR 554 LOW BURRILLVILLE ROUNDTOP BROOK ROUND TOP POND 554 LOW BURRILLVILLE ROUNDTOP BROOK LITTLE ROUNDTOP POND 550 LOW BURRILLVILLE SUCKER BROOK SUCKER POND 527 SIGNIFICANT BURRILLVILLE TARKILN BROOK TARKILN MILL POND 649 SIGNIFICANT BURRILLVILLE TARKILN BROOK TARKILN POND 650 SIGNIFICANT BURRILLVILLE TARKILN BROOK NICHOLS POND 651 SIGNIFICANT BURRILLVILLE TARKILN BROOK NICHOLS POND 651 SIGNIFICANT BURRILLVILLE TARKILN BROOK TARKILN POND 652 SIGNIFICANT BURRILLVILLE TARKILN BROOK NICHOLS POND 653 LOW BURRILLVILLE TARKILN BROOK TROUT POND 663 LOW CENTRAL FALLS / CUMBERLAND BLACKSTONE RIVER VALLEY FALLS POND 663 LOW CENTRAL FALLS / PAWTUCKET BLACKSTONE RIVER CENTRAL FALLS 664 LOW CHARLESTOWN CEDAR SWAMP BROOK GOBEILLE POND 675 SIGNIFICANT CHARLESTOWN CEDAR SWAMP BROOK GOBEILLE POND 675 SIGNIFICANT CHARLESTOWN PASQUISET BROOK-TRIB CROSS MILLS 758 SIGNIFICANT	BURRILLVILLE	PASCOAG RIVER	AKELA POND	014	LOW
BURRILLVILLE RANKIN BROOK LAKE BEL AIR 054 LOW BURRILLVILLE ROUNDTOP BROOK ROUND TOP POND 042 LOW BURRILLVILLE ROUNDTOP BROOK LITTLE ROUNDTOP POND 501 LOW BURRILLVILLE SUCKER BROOK SUCKER POND 027 SIGNIFICANT BURRILLVILLE TARKILN BROOK TARKILN MILL POND 049 SIGNIFICANT BURRILLVILLE TARKILN BROOK TARKILN POND 050 SIGNIFICANT BURRILLVILLE TARKILN BROOK TARKILN POND 050 SIGNIFICANT BURRILLVILLE TARKILN BROOK NICHOLS POND 051 SIGNIFICANT BURRILLVILLE TARKILN BROOK TARKILN BROOK NICHOLS POND 051 SIGNIFICANT BURRILLVILLE TARKILN BROOK TRIB WOONSOCKET SPORTSMEN'S CLUB POND 463 LOW CENTRAL FALLS / CUMBERLAND BLACKSTONE RIVER VALLEY FALLS POND 063 LOW CENTRAL FALLS / PAWTUCKET BLACKSTONE RIVER CENTRAL FALLS 064 LOW CHARLESTOWN CEDAR SWAMP BROOK INDIAN CEDAR SWAMP 279 LOW CHARLESTOWN CEDAR SWAMP BROOK GOBEILLE POND 487 LOW CHARLESTOWN PASQUISET BROOK-TRIB CROSS MILLS 758 SIGNIFICANT CHARLESTOWN PASQUISET BROOK-TRIB MCLEOD FARM POND 441 LOW	BURRILLVILLE	PASCOAG RIVER	UNION MILL POND	015	SIGNIFICANT
BURRILLVILLE ROUNDTOP BROOK ROUND TOP POND 942 LOW BURRILLVILLE ROUNDTOP BROOK LITTLE ROUNDTOP POND 501 LOW BURRILLVILLE SUCKER BROOK SUCKER POND 927 SIGNIFICANT BURRILLVILLE TARKILN BROOK TARKILN MILL POND 949 SIGNIFICANT BURRILLVILLE TARKILN BROOK TARKILN POND 950 SIGNIFICANT BURRILLVILLE TARKILN BROOK NICHOLS POND 951 SIGNIFICANT BURRILLVILLE TARKILN BROOK NICHOLS POND 951 SIGNIFICANT BURRILLVILLE TARKILN BROOK TROUT POND 952 SIGNIFICANT BURRILLVILLE TARKILN BROOK NICHOLS POND 953 SIGNIFICANT BURRILLVILLE TARKILN BROOK TROUT POND 955 SIGNIFICANT BURRILLVILLE TARKILN BROOK TROUT POND 956 LOW CENTRAL FALLS / CUMBERLAND BLACKSTONE RIVER VALLEY FALLS POND 956 LOW CENTRAL FALLS / PAWTUCKET BLACKSTONE RIVER CENTRAL FALLS 964 LOW CHARLESTOWN CEDAR SWAMP BROOK INDIAN CEDAR SWAMP 979 LOW CHARLESTOWN NINIGRET POND-TRIB CROSS MILLS 758 SIGNIFICANT CHARLESTOWN NINIGRET POND-TRIB CROSS MILLS 758 SIGNIFICANT CHARLESTOWN PASQUISET BROOK-TRIB MCLEOD FARM POND 441 LOW	BURRILLVILLE	PASCOAG RIVER-TRIB	KNIBB FARM POND	429	LOW
BURRILLVILLE ROUNDTOP BROOK LITTLE ROUNDTOP POND 501 LOW BURRILLVILLE SUCKER BROOK SUCKER POND 027 SIGNIFICANT BURRILLVILLE TARKILN BROOK TARKILN MILL POND 049 SIGNIFICANT BURRILLVILLE TARKILN BROOK TARKILN POND 050 SIGNIFICANT BURRILLVILLE TARKILN BROOK NICHOLS POND 051 SIGNIFICANT BURRILLVILLE TARKILN BROOK NICHOLS POND 051 SIGNIFICANT BURRILLVILLE TARKILN BROOK TOOLOGY NICHOLS POND 051 SIGNIFICANT BURRILLVILLE TARKILN BROOK TOOLOGY NICHOLS POND 051 SIGNIFICANT BURRILLVILLE TARKILN BROOK TROUT POND 051 SIGNIFICANT BURRILLVILLE TROUT POND BROOK TROUT POND 063 LOW CENTRAL FALLS / CUMBERLAND BLACKSTONE RIVER VALLEY FALLS POND 063 LOW CENTRAL FALLS / PAWTUCKET BLACKSTONE RIVER CENTRAL FALLS 064 LOW CHARLESTOWN CEDAR SWAMP BROOK INDIAN CEDAR SWAMP 279 LOW CHARLESTOWN CEDAR SWAMP BROOK GOBEILLE POND 487 LOW CHARLESTOWN NINIGRET POND-TRIB CROSS MILLS 758 SIGNIFICANT CHARLESTOWN PASQUISET BROOK-TRIB MCLEOD FARM POND 441 LOW	BURRILLVILLE	RANKIN BROOK	LAKE BEL AIR	054	LOW
BURRILLVILLE SUCKER BROOK SUCKER POND 027 SIGNIFICANT BURRILLVILLE TARKILN BROOK TARKILN MILL POND 049 SIGNIFICANT BURRILLVILLE TARKILN BROOK TARKILN POND 050 SIGNIFICANT BURRILLVILLE TARKILN BROOK NICHOLS POND 051 SIGNIFICANT BURRILLVILLE TARKILN BROOK NICHOLS POND 051 SIGNIFICANT BURRILLVILLE TARKILN BROOK-TRIB WOONSOCKET SPORTSMEN'S CLUB POND 463 LOW BURRILLVILLE TROUT POND BROOK TROUT POND 036 LOW CENTRAL FALLS / CUMBERLAND BLACKSTONE RIVER VALLEY FALLS POND 063 LOW CENTRAL FALLS / PAWTUCKET BLACKSTONE RIVER CENTRAL FALLS 064 LOW CHARLESTOWN CEDAR SWAMP BROOK INDIAN CEDAR SWAMP 279 LOW CHARLESTOWN CEDAR SWAMP BROOK GOBEILLE POND 487 LOW CHARLESTOWN NINIGRET POND-TRIB CROSS MILLS 758 SIGNIFICANT CHARLESTOWN PASQUISET BROOK-TRIB MCLEOD FARM POND 441 LOW	BURRILLVILLE	ROUNDTOP BROOK	ROUND TOP POND	042	LOW
BURRILLVILLE TARKILN BROOK TARKILN MILL POND 049 SIGNIFICANT BURRILLVILLE TARKILN BROOK TARKILN POND 050 SIGNIFICANT BURRILLVILLE TARKILN BROOK NICHOLS POND 051 SIGNIFICANT BURRILLVILLE TARKILN BROOK NICHOLS POND 051 SIGNIFICANT BURRILLVILLE TARKILN BROOK-TRIB WOONSOCKET SPORTSMEN'S CLUB POND 463 LOW BURRILLVILLE TROUT POND BROOK TROUT POND 036 LOW CENTRAL FALLS / CUMBERLAND BLACKSTONE RIVER VALLEY FALLS POND 063 LOW CENTRAL FALLS / PAWTUCKET BLACKSTONE RIVER CENTRAL FALLS 064 LOW CHARLESTOWN CEDAR SWAMP BROOK INDIAN CEDAR SWAMP 279 LOW CHARLESTOWN CEDAR SWAMP BROOK GOBEILLE POND 487 LOW CHARLESTOWN NINIGRET POND-TRIB CROSS MILLS 758 SIGNIFICANT CHARLESTOWN PASQUISET BROOK-TRIB MCLEOD FARM POND 441 LOW	BURRILLVILLE	ROUNDTOP BROOK	LITTLE ROUNDTOP POND	501	LOW
BURRILLVILLE TARKILN BROOK TARKILN POND 050 SIGNIFICANT BURRILLVILLE TARKILN BROOK NICHOLS POND 051 SIGNIFICANT BURRILLVILLE TARKILN BROOK-TRIB WOONSOCKET SPORTSMEN'S CLUB POND 463 LOW BURRILLVILLE TROUT POND BROOK TROUT POND 036 LOW CENTRAL FALLS / CUMBERLAND BLACKSTONE RIVER VALLEY FALLS POND 063 LOW CENTRAL FALLS / PAWTUCKET BLACKSTONE RIVER CENTRAL FALLS 064 LOW CHARLESTOWN CEDAR SWAMP BROOK INDIAN CEDAR SWAMP 279 LOW CHARLESTOWN CEDAR SWAMP BROOK GOBEILLE POND 487 LOW CHARLESTOWN NINIGRET POND-TRIB CROSS MILLS 758 SIGNIFICANT CHARLESTOWN PASQUISET BROOK-TRIB MCLEOD FARM POND 441 LOW	BURRILLVILLE	SUCKER BROOK	SUCKER POND	027	SIGNIFICANT
BURRILLVILLE TARKILN BROOK NICHOLS POND 051 SIGNIFICANT BURRILLVILLE TARKILN BROOK-TRIB WOONSOCKET SPORTSMEN'S CLUB POND 463 LOW BURRILLVILLE TROUT POND BROOK TROUT POND 036 LOW CENTRAL FALLS / CUMBERLAND BLACKSTONE RIVER VALLEY FALLS POND 063 LOW CENTRAL FALLS / PAWTUCKET BLACKSTONE RIVER CENTRAL FALLS 064 LOW CHARLESTOWN CEDAR SWAMP BROOK INDIAN CEDAR SWAMP 279 LOW CHARLESTOWN CEDAR SWAMP BROOK GOBEILLE POND 487 LOW CHARLESTOWN NINIGRET POND-TRIB CROSS MILLS 758 SIGNIFICANT CHARLESTOWN PASQUISET BROOK-TRIB MCLEOD FARM POND 441 LOW	BURRILLVILLE	TARKILN BROOK	TARKILN MILL POND	049	SIGNIFICANT
BURRILLVILLE TARKILN BROOK-TRIB WOONSOCKET SPORTSMEN'S CLUB POND 463 LOW BURRILLVILLE TROUT POND BROOK TROUT POND 036 LOW CENTRAL FALLS / CUMBERLAND BLACKSTONE RIVER VALLEY FALLS POND 063 LOW CENTRAL FALLS / PAWTUCKET BLACKSTONE RIVER CENTRAL FALLS 064 LOW CHARLESTOWN CEDAR SWAMP BROOK INDIAN CEDAR SWAMP 279 LOW CHARLESTOWN CEDAR SWAMP BROOK GOBEILLE POND 487 LOW CHARLESTOWN NINIGRET POND-TRIB CROSS MILLS 758 SIGNIFICANT CHARLESTOWN PASQUISET BROOK-TRIB MCLEOD FARM POND 441 LOW	BURRILLVILLE	TARKILN BROOK	TARKILN POND	050	SIGNIFICANT
BURRILLVILLE TROUT POND BROOK TROUT POND 036 LOW  CENTRAL FALLS / CUMBERLAND BLACKSTONE RIVER VALLEY FALLS POND 063 LOW  CENTRAL FALLS / PAWTUCKET BLACKSTONE RIVER CENTRAL FALLS 064 LOW  CHARLESTOWN CEDAR SWAMP BROOK INDIAN CEDAR SWAMP 279 LOW  CHARLESTOWN CEDAR SWAMP BROOK GOBEILLE POND 487 LOW  CHARLESTOWN NINIGRET POND-TRIB CROSS MILLS 758 SIGNIFICANT  CHARLESTOWN PASQUISET BROOK-TRIB MCLEOD FARM POND 441 LOW	BURRILLVILLE	TARKILN BROOK	NICHOLS POND	051	SIGNIFICANT
CENTRAL FALLS / CUMBERLAND BLACKSTONE RIVER VALLEY FALLS POND CENTRAL FALLS / PAWTUCKET BLACKSTONE RIVER CENTRAL FALLS 064 LOW CHARLESTOWN CEDAR SWAMP BROOK INDIAN CEDAR SWAMP CHARLESTOWN CEDAR SWAMP BROOK GOBEILLE POND 487 CHARLESTOWN NINIGRET POND-TRIB CROSS MILLS 758 SIGNIFICANT CHARLESTOWN PASQUISET BROOK-TRIB MCLEOD FARM POND 441 LOW	BURRILLVILLE	TARKILN BROOK-TRIB	WOONSOCKET SPORTSMEN'S CLUB POND	463	LOW
CENTRAL FALLS / PAWTUCKET     BLACKSTONE RIVER     CENTRAL FALLS     064     LOW       CHARLESTOWN     CEDAR SWAMP BROOK     INDIAN CEDAR SWAMP     279     LOW       CHARLESTOWN     CEDAR SWAMP BROOK     GOBEILLE POND     487     LOW       CHARLESTOWN     NINIGRET POND-TRIB     CROSS MILLS     758     SIGNIFICANT       CHARLESTOWN     PASQUISET BROOK-TRIB     MCLEOD FARM POND     441     LOW	BURRILLVILLE	TROUT POND BROOK	TROUT POND	036	LOW
CENTRAL FALLS / PAWTUCKET     BLACKSTONE RIVER     CENTRAL FALLS     064     LOW       CHARLESTOWN     CEDAR SWAMP BROOK     INDIAN CEDAR SWAMP     279     LOW       CHARLESTOWN     CEDAR SWAMP BROOK     GOBEILLE POND     487     LOW       CHARLESTOWN     NINIGRET POND-TRIB     CROSS MILLS     758     SIGNIFICANT       CHARLESTOWN     PASQUISET BROOK-TRIB     MCLEOD FARM POND     441     LOW	CENTRAL FALLS / CUMBERLAND	BLACKSTONE RIVER	VALLEY FALLS POND	063	LOW
CHARLESTOWNCEDAR SWAMP BROOKINDIAN CEDAR SWAMP279LOWCHARLESTOWNCEDAR SWAMP BROOKGOBEILLE POND487LOWCHARLESTOWNNINIGRET POND-TRIBCROSS MILLS758SIGNIFICANTCHARLESTOWNPASQUISET BROOK-TRIBMCLEOD FARM POND441LOW				064	LOW
CHARLESTOWN     CEDAR SWAMP BROOK     GOBEILLE POND     487     LOW       CHARLESTOWN     NINIGRET POND-TRIB     CROSS MILLS     758     SIGNIFICANT       CHARLESTOWN     PASQUISET BROOK-TRIB     MCLEOD FARM POND     441     LOW		CEDAR SWAMP BROOK	INDIAN CEDAR SWAMP	279	LOW
CHARLESTOWN NINIGRET POND-TRIB CROSS MILLS 758 SIGNIFICANT CHARLESTOWN PASQUISET BROOK-TRIB MCLEOD FARM POND 441 LOW					LOW
CHARLESTOWN PASQUISET BROOK-TRIB MCLEOD FARM POND 441 LOW				758	SIGNIFICANT
				441	
CHARLESTOWN POQUIANT BROOK-TRIB BURLINGAME RESERVATION 423 LOW	CHARLESTOWN		BURLINGAME RESERVATION	423	LOW
CHARLESTOWN POQUIANT BROOK-TRIB CLAUSEN FARM POND 457 LOW					

TOWN	RIVER	DAM NAME	STATE ID	HAZARD (12/2007)
CHARLESTOWN	UNNAMED STREAM	KING TOM POND	576	LOW
CHARLESTOWN / RICHMOND	PAWCATUCK RIVER	KENYON MILL POND	248	LOW
CHARLESTOWN / RICHMOND	PAWCATUCK RIVER	HORSESHOE FALLS	249	SIGNIFICANT
CHARLESTOWN / RICHMOND	PAWCATUCK RIVER	SHANNOCK MILL POND	250	LOW
CHARLESTOWN / RICHMOND	PAWCATUCK RIVER	CAROLINA POND	252	LOW
CHARLESTOWN/HOPKINTON	PAWCATUCK RIVER	BURDICKVILLE	251	LOW
COVENTRY	BEAR BROOK	SNOW FARM POND	477	LOW
COVENTRY	BEAR BROOK-TRIB	ANDERSON FARM POND	433	LOW
COVENTRY	BIG RIVER-TRIB	MANNI FARM POND	495	LOW
COVENTRY	BLACK ROCK BROOK	PEARCE POND	371	HIGH
COVENTRY	BLACK ROCK BROOK-TRIB	BLACK ROCK ICE POND	370	SIGNIFICANT
COVENTRY	BLACKROCK BROOK	BLACK ROCK RESERVOIR	185	HIGH
COVENTRY	BOYD BROOK	SALISBURY POND UPPER	375	LOW
COVENTRY	BOYD BROOK	SALISBURY POND LOWER	376	LOW
COVENTRY	BUCKS BROOK	KASZELA	694	SIGNIFICANT
COVENTRY	BUCKS HORN BROOK	NYE FARM POND	500	LOW
COVENTRY	BURLINGAME BROOK	BURLINGAME POND	567	LOW
COVENTRY	FLAT RIVER RESERVOIR-TRIB	TOWN FARM ROAD	680	LOW
COVENTRY	FLAT RIVER RESERVOIR-TRIB	GORTON POND	681	LOW
COVENTRY	FLAT RIVER RESERVOIR-TRIB	HALL CENTRAL	688	LOW
COVENTRY	FLAT RIVER RESERVOIR-TRIB	HALL LOWER	689	SIGNIFICANT
COVENTRY	FLAT RIVER RESERVOIR-TRIB	DUPONT	700	LOW
COVENTRY	MCCUSTER BROOK	HAVENS POND	377	LOW
COVENTRY	MCCUSTER BROOK	MCCUSTER POND LOWER	378	LOW
COVENTRY	MCCUSTER BROOK	MCCUSTER POND UPPER	379	LOW
COVENTRY	MCCUSTER BROOK	HAVENS MIDDLE	686	LOW
COVENTRY	MCCUSTER BROOK	HAVENS LOWER	687	LOW
COVENTRY	MCCUSTER BROOK	MEDITATION	744	LOW
COVENTRY	MISHNOCK RIVER	SPRING LAKE	178	LOW
COVENTRY	MOOSUP RIVER	BRIGGS POND LOWER	735	LOW
COVENTRY	MOOSUP RIVER	BRIGGS POND UPPER	736	LOW
COVENTRY	MOOSUP RIVER-TRIB	LUTHER FARM POND	517	LOW
COVENTRY	MOOSUP RIVER-TRIB	NEWMAN FARM POND	543	LOW
COVENTRY	MOOSUP RIVER-TRIB	CARBUNCLE	606	LOW
COVENTRY	NORTHRUP BROOK	UPPER POND	186	SIGNIFICANT
COVENTRY	NORTHRUP BROOK	MIDDLE POND	187	SIGNIFICANT
COVENTRY	NORTHRUP BROOK	SEARLES CAPWELL POND	197	LOW
COVENTRY	PAWTUXET RIVER-NORTH BRANCH	HARRIS POND	157	SIGNIFICANT
COVENTRY	PAWTUXET RIVER-NORTH BRANCH	ARKWRIGHT POND	158	LOW
COVENTRY	PAWTUXET RIVER-SOUTH BRANCH	QUIDNICK POND UPPER	151	SIGNIFICANT
COVENTRY	PAWTUXET RIVER-SOUTH BRANCH	MILL POND	152	SIGNIFICANT
COVENTRY	PAWTUXET RIVER-SOUTH BRANCH	WASHINGTON POND UPPER	153	LOW
COVENTRY	PAWTUXET RIVER-SOUTH BRANCH	FLAT RIVER RESERVOIR	167	HIGH
COVENTRY	PAWTUXET RIVER-SOUTH BRANCH	CROMPTON UPPER	194	LOW
COVENTRY	PAWTUXET RIVER-SOUTH BRANCH	QUIDNICK POND LOWER	195	LOW
COVENTRY	PAWTUXET RIVER-SOUTH BRANCH	HOPKINS FARM POND	498	SIGNIFICANT
COVENTRY	PAWTUXET RIVER-SOUTH BRANCH-TRIB	POTTER FARM #1	677	LOW
COVENTRY	PAWTUXET RIVER-SOUTH BRANCH-TRIB	POTTER FARM #2	679	LOW
COVENTRY	PIERCE BROOK	MATTESON ROAD #1	684	LOW
COVENTRY	PIERCE BROOK	MATTESON ROAD #2	685	LOW
COVENTRY	PINE SWAMP BROOK	OLNEY-MATHEWSON MILL POND	380	LOW
COVENTRY	QUIDNICK BROOK	QUIDNICK RESERVOIR	175	SIGNIFICANT
COVENTRY	QUIDNICK BROOK  QUIDNICK BROOK	COVENTRY RESERVOIR	176	HIGH
OOVENINI	אסטאום אטוואומיטא	OOVERTICE RESERVOIR	170	ITHOLL

TOWN	RIVER	DAM NAME	STATE ID	HAZARD (12/2007)
COVENTRY	QUIDNICK BROOK	COVENTRY CENTER POND LOWER	191	LOW
COVENTRY	QUIDNICK BROOK-TRIB	RUSACK FARM POND	503	LOW
COVENTRY	QUIDNICK BROOK-TRIB	LONGRIDGE WILDLIFE MARSH #2	528	LOW
COVENTRY	QUIDNICK BROOK-TRIB	LONGRIDGE WILDLIFE MARSH #1	529	LOW
COVENTRY	ROARING BROOK	ARNOLD POND	561	HIGH
COVENTRY	ROARING BROOK	WHITFORD	562	LOW
COVENTRY	ROARING BROOK	GREAT GRASS POND	593	LOW
COVENTRY	ROARING BROOK	GREENE	698	LOW
COVENTRY	ROARING BROOK-TRIB	HOPKINS HOLLOW	699	LOW
COVENTRY	TIOGUE LAKE-TRIB	CENTER OF NEW ENGLAND #1	645	SIGNIFICANT
COVENTRY	TIOGUE LAKE-TRIB	DEANS	743	LOW
COVENTRY	TIOGUE RIVER	TIOGUE LAKE	177	HIGH
COVENTRY	TIOGUE RIVER-TRIB	ROPEWALK POND	083	LOW
COVENTRY	WARWICK BROOK	WATERMAN POND	563	LOW
CRANSTON	CLARKE BROOK	CURRAN UPPER RESERVOIR	166	HIGH
CRANSTON	CLARKE BROOK	CURRAN LOWER RESERVOIR	198	HIGH
CRANSTON	CLARKE BROOK	CLARKE'S POND LOWER	372	LOW
CRANSTON	CLARKE BROOK	CLARKE'S POND UPPER	373	HIGH
CRANSTON	FENNER BROOK	STONE POND	320	HIGH
CRANSTON	FURNACE HILL BROOK	SARGENT'S POND	341	LOW
CRANSTON	FURNACE HILL BROOK	POWERS POND	342	LOW
CRANSTON	FURNACE HILL BROOK	WOOD'S MILL POND	343	LOW
CRANSTON	LIPPITT BROOK	FEDOROWICZ FARM POND	505	LOW
CRANSTON	MESHANTICUT BROOK	ARROW LAKE #1	335	LOW
CRANSTON	MESHANTICUT BROOK	ARROW LAKE #2	336	LOW
CRANSTON	MESHANTICUT BROOK	R.I. PRINTWORKS POND	337	LOW
CRANSTON	MESHANTICUT BROOK	COLVIN POND	338	LOW
CRANSTON	MESHANTICUT BROOK	MESHANTICUT PARK POND	340	SIGNIFICANT
CRANSTON	MESHANTICUT BROOK	JUDGE FARM POND	461	LOW
CRANSTON	MESHANTICUT BROOK	BOY SCOUTS/RT 12	656	LOW
CRANSTON	MESHANTICUT BROOK	ARROW LAKE #1.5	658	LOW
CRANSTON	MESHANTICUT BROOK	CRANSTON COUNTRY CLUB #1	682	LOW
CRANSTON	MESHANTICUT BROOK	CRANSTON COUNTRY CLUB #2	683	LOW
CRANSTON	MESHANTICUT BROOK-TRIB	MARSELLA FARM POND	510	LOW
CRANSTON	PAWTUXET RIVER NORTH BRANCH-TRIB	CONFREDA	701	LOW
CRANSTON	POCASSET RIVER	CRANSTON PRINT WORKS POND	172	HIGH
CRANSTON	PRISON BROOK	STATE PRISON UPPER	305	LOW
CRANSTON/WARWICK	PAWRUXET RIVER	PETTACONSETT	303	LOW
CUMBERLAND	ABBOTT RUN	PAWTUCKET RESERVOIR	078	HIGH
CUMBERLAND	ABBOTT RUN	RAWSON POND	079	SIGNIFICANT
CUMBERLAND	ABBOTT RUN	HOWARD POND	080	LOW
CUMBERLAND	ABBOTT RUN	ROBIN HOLLOW POND	081	SIGNIFICANT
CUMBERLAND	ABBOTT RUN	HAPPY HOLLOW POND	082	SIGNIFICANT
CUMBERLAND	ABBOTT RUN	ARNOLD MILL POND	297	LOW
CUMBERLAND	ABBOTT RUN-TRIB	THORNLEY FARM POND	427	LOW
CUMBERLAND	BLACKSTONE RIVER-TRIB	LOUISE POSSE CMU	618	LOW
CUMBERLAND	BUNGAY BROOK	CARLS POND	616	LOW
CUMBERLAND	BUNGAY BROOK	RESURRECTION CEMETARY	620	LOW
CUMBERLAND	BURNT SWAMP BROOK	KER-ANNA POND	076	LOW
CUMBERLAND	BURNT SWAMP BROOK	DIAMOND HILL RESERVOIR	077	HIGH
CUMBERLAND	BURNT SWAMP BROOK	DUHALLOW POND	350	LOW
CUMBERLAND	CATAMINT BROOK	CATAMINT	756	LOW
CUMBERLAND	MISCOE BROOK	MISCOE LAKE	074	SIGNIFICANT (PENDING HIGH)
<u> </u>			j., .	

TOWN	RIVER	DAM NAME	STATE ID	HAZARD (12/2007)
CUMBERLAND	SCOTT BROOK	SCOTT LOWER	617	LOW
CUMBERLAND	SCOTT BROOK	SCOTT UPPER	619	LOW
CUMBERLAND / LINCOLN	BLACKSTONE RIVER	MANVILLE	059	LOW
CUMBERLAND / LINCOLN	BLACKSTONE RIVER	ALBION	060	LOW
CUMBERLAND / LINCOLN	BLACKSTONE RIVER	ASHTON	061	LOW
CUMBERLAND / LINCOLN	BLACKSTONE RIVER	PRATT	062	LOW
EAST GREENWICH	FRENCHTOWN BROOK	FRENCHTOWN PARK POND #1	557	LOW
EAST GREENWICH	FRENCHTOWN BROOK	FRENCHTOWN ROAD	673	LOW
EAST GREENWICH	FRENCHTOWN BROOK	WIGHTMANS CORNER	713	LOW
EAST GREENWICH	FRY BROOK	HANNAH FARM POND	492	LOW
EAST GREENWICH	FRY BROOK	KROIAN FARM POND	541	LOW
EAST GREENWICH	FRY BROOK	AMERICAN POWER CONVERSION	675	LOW
EAST GREENWICH	MASKERCHUGG RIVER	GREENWICH BLEACHERY POND	403	LOW
EAST GREENWICH	MASKERCHUGG RIVER	LAS BRISAS PARK POND	515	LOW
EAST GREENWICH	MASKERCHUGG RIVER	PAINE'S POND	589	LOW
EAST GREENWICH	MASKERCHUGG RIVER-WEST BRANCH	GALE FARM POND UPPER	432	SIGNIFICANT
EAST GREENWICH	MASKERCHUGG RIVER-WEST BRANCH	GALE FARM POND MIDDLE	484	LOW
EAST GREENWICH	MASKERCHUGG RIVER-WEST BRANCH	GALE FARM POND LOWER	672	LOW
EAST GREENWICH	MOWNEY BROOK	SCHOLEFIELD POND	488	LOW
EAST GREENWICH	MOWNEY BROOK	MIDDLE ROAD	674	LOW
EAST GREENWICH / NORTH KINGSTOWN	POTOWOMUT RIVER	OLD FORGE MILL POND	296	LOW
EAST PROVIDENCE	CENTRAL POND-TRIB	HASBRO	659	LOW
EAST PROVIDENCE	RUNNINS RIVER	STANDARD OIL POND	410	LOW
EAST PROVIDENCE	RUNNINS RIVER-TRIB	GATE OF HEAVEN CEMETARY	660	LOW
EAST PROVIDENCE	SEEKONK RIVER-TRIB	BUCKLIN POINT	446	HIGH
EAST PROVIDENCE	TEN MILE RIVER	CENTRAL POND	404	LOW
EAST PROVIDENCE	TEN MILE RIVER	HUNTS MILL POND VERIFY	405	LOW
EAST PROVIDENCE	TEN MILE RIVER	OMEGA POND	406	LOW
EAST PROVIDENCE	TEN MILE RIVER	JAMES V TURNER RESERVOIR	407	HIGH
EAST PROVIDENCE	WILLETT BROOK	WILLETT POND UPPER	590	LOW
EAST PROVIDENCE	WILLETT BROOK	WILLETT POND LOWER	591	LOW
EXETER	BEAVER RIVER	JAMES POND	231	LOW
EXETER	BREAKHEART BROOK	BREAKHEART POND	214	LOW
EXETER	BREAKHEART BROOK	FROSTY HOLLOW POND	469	LOW
EXETER	CHIPUXET RIVER	SLOCUM RESERVOIR	239	SIGNIFICANT (PENDING HIGH)
EXETER	CHIPUXET RIVER	YORKER MILL POND	240	HIGH
EXETER	CHIPUXET RIVER-TRIB	SLOCUM ROAD LOWER	711	SIGNIFICANT
EXETER	CONGDON RIVER	MONEY SWAMP POND	182	LOW
EXETER	CONGDON RIVER	MILLBROOK POND	188	LOW
EXETER	FISHERSVILLE BROOK	GRINNELL UPPER POND	241	LOW
EXETER	FISHERSVILLE BROOK	GRINNELL LOWER POND	242	LOW
EXETER	LOCKE BROOK	SHERMAN SHINGLE MILL POND	244	LOW
EXETER	LOCKE BROOK	GRINNEL'S SAWMILL POND	400	LOW
EXETER	LOCKE BROOK	METCALF WILDLIFE MARSH	527	HIGH
EXETER	LOCKE BROOK	SHERMAN SHINGLE MILL UPPER	716	LOW
EXETER	PARRISS BROOK	PRATT POND	205	LOW
EXETER	QUEEN RIVER	RODMAN SAWMILL POND	237	LOW
EXETER	QUEEN RIVER	EDWARD'S POND	238	SIGNIFICANT
EXETER	QUEEN RIVER	EXETER COUNTRY CLUB	714	LOW
EXETER	QUEEN RIVER	WILLIAM REYNOLDS ROAD POND	715	LOW
EXETER	QUEEN RIVER	NEW ROAD POND	755	LOW
EXETER	QUEEN RIVER-TRIB	WARWICK SPORTSMEN'S ASSOC. POND	448	LOW
EXETER	RAKE FACTORY BROOK	GAVITT	726	LOW
	TO THE TABLET OF THE PROPERTY	O/11111	120	

TOWN	RIVER	DAM NAME	STATE ID	HAZARD (12/2007)
EXETER	RAKE FACTORY BROOK	STINKY	741	LOW
EXETER	ROARING BROOK	AUSTIN FARM POND	218	LOW
EXETER	ROARING BROOK	BOONE LAKE	219	HIGH
EXETER	ROARING BROOK	BARBERVILLE MILL POND	220	LOW
EXETER	ROARING BROOK	BROWNING MILL POND	221	HIGH
EXETER	ROARING BROOK	AUSTIN UPPER POND	382	HIGH
EXETER	ROARING BROOK	BARBERVILLE MILL LOWER	603	LOW
EXETER	ROARING BROOK	BROWNING MILL BYPASS POND	722	LOW
EXETER	SODOM BROOK	DOLLY POND	243	LOW
EXETER	SODOM BROOK	HALLVILLE POND	571	LOW
EXETER	SODOM BROOK	SODOM TRAIL LOWER	719	LOW
EXETER	SODOM BROOK	SCREAMING WOMAN POND	748	LOW
EXETER	WOODY HILL BROOK	DEXTER POND	208	LOW
EXETER	WOODY HILL BROOK	MT. TOM WILDLIFE MARSH	532	LOW
FOSTER	DOLLY BROOK	LILY POND	356	LOW
FOSTER	DOLLY COLE BROOK	CRANSTON FISH & GAME ASSOC. POND	358	LOW
FOSTER	DOLLY COLE BROOK-TRIB	HOPKINS AXE FACTORY POND	357	LOW
FOSTER	HEMLOCK BROOK	SPEAR POND	349	HIGH
FOSTER	HEMLOCK BROOK	GORHAM FARM POND	507	LOW
FOSTER	HEMLOCK BROOK	SALISBURY ROAD POND	641	LOW
FOSTER	MOOSUP RIVER	CLARK POND	642	LOW
FOSTER	MOOSUP RIVER-TRIB	MANTON SPORTSMEN'S CLUB POND	453	LOW
FOSTER	MOOSUP RIVER-TRIB	HARRINGTON FARM POND	489	LOW
FOSTER	MOOSUP RIVER-TRIB	GORHAM, N. FARM POND	526	SIGNIFICANT
FOSTER	MOOSUP RIVER-TRIB	PORTER POND	564	LOW
FOSTER	MOOSUP RIVER-TRIB	NORTH ROAD POND	640	LOW
FOSTER	MOOSUP RIVER-TRIB	MOOSUP VALLEY POND	690	LOW
FOSTER	MOOSUP RIVER-TRIB	JOHNSON ROAD POND	691	LOW
FOSTER	MOOSUP RIVER-TRIB	FOSTER COUNTRY CLUB	692	LOW
FOSTER	PAINE BROOK	HUTCHINSON POND	348	LOW
FOSTER	PAINE BROOK-TRIB	SPENCER FARM POND #1	502	LOW
FOSTER	PONAGANSET RIVER	HOPKINS MILL POND	180	LOW
FOSTER	PONAGANSET RIVER PONAGANSET RIVER-TRIB	SPENCER FARM POND #2	518	LOW
FOSTER	QUADUCK BROOK-TRIB	KNOWLES FARM POND	459	LOW
FOSTER	QUADUCK BROOK-TRIB		639	LOW
FOSTER	SHIPPEE BROOK	CUCUMBER HILL ROAD YOUNG'S POND	347	SIGNIFICANT
FOSTER	TURKEY MEADOW BROOK	HEBERT FARM POND	522	LOW
FOSTER		BASSETT FARM POND	478	LOW
FOSTER	WEST MEADOW BROOK-TRIB WESTCONNAUG BROOK	WESTCONNAUG RESERVOIR	163	HIGH
FOSTER	WESTCONNAUG BROOK WILBUR HOLLOW BROOK-TRIB	HAWKINS FARM POND	516	LOW
		BRUSH MEADOW POND		
FOSTER / SCITUATE	DOLLY COLE BROOK		355	SIGNIFICANT
GLOCESTER	BRANDY BROOK	BURLINGAME RESERVOIR LOWER	017	LOW
GLOCESTER	BRANDY BROOK	BURLINGAME RESERVOIR UPPER	018	HIGH
GLOCESTER	BRANDY BROOK	SWEET'S MILL POND	019	LOW
GLOCESTER	CADY BROOK	DURFEE HILL WILDLIFE MARSH #2	499	SIGNIFICANT
GLOCESTER	CADY BROOK	MOWRY MEADOW	600	LOW
GLOCESTER	CADY BROOK	WHITES POND	636	LOW
GLOCESTER	CADY BROOK TRIB	DURFEE HILL UPPER	601	LOW
GLOCESTER	CADY BROOK-TRIB	DURFEE HILL LOWER	602	LOW
GLOCESTER	CADY BROOK-TRIB	ANDREWS POND	750	LOW
GLOCESTER	CHEPACHET RIVER	CHERRY VALLEY POND	021	SIGNIFICANT
GLOCESTER	CHEPACHET RIVER	KEECH POND	022	HIGH
GLOCESTER	CHEPACHET RIVER	SMITH + SAYLES RESERVOIR	023	SIGNIFICANT

TOWN	RIVER	DAM NAME	STATE ID	HAZARD (12/2007)
GLOCESTER	CHEPACHET RIVER	MOWRY POND	025	SIGNIFICANT (PENDING LOW)
GLOCESTER	CHEPACHET RIVER	VALENTINE MILL POND	026	LOW
GLOCESTER	CHEPACHET RIVER	STEERE'S POND LOWER	033	LOW
GLOCESTER	CHEPACHET RIVER-TRIB	WRIGHT, T. FARM POND	587	SIGNIFICANT
GLOCESTER	HANNAH BROOK	PONAGANSET SCHOOL POND	637	LOW
GLOCESTER	MARY BROWN BROOK	LAKE WASHINGTON	401	HIGH
GLOCESTER	MARY BROWN BROOK	HAWKINS POND	555	HIGH
GLOCESTER	MARY BROWN BROOK	CLARKVILLE POND	556	HIGH
GLOCESTER	MARY BROWN BROOK	BOWDISH RESERVOIR	566	HIGH
GLOCESTER	MARY BROWN BROOK	BOWDISH LOWER	727	SIGNIFICANT
GLOCESTER	MARY BROWN BROOK	ROUTE 44 POND	759	LOW
GLOCESTER	MOSQUITOHAWK BROOK-TRIB	LAKE ALDERSGATE	514	SIGNIFICANT
GLOCESTER	PAINE BROOK	MOWRY-PAINE POND	052	LOW
GLOCESTER	PECKHAM BROOK	PECKHAM POND #1	383	LOW
GLOCESTER	PECKHAM BROOK	PECKHAM POND #2	384	LOW
GLOCESTER	PECKHAM BROOK	PECKHAM POND #3	385	LOW
GLOCESTER	PECKHAM BROOK	PECKHAM POND #4	386	LOW
GLOCESTER	PECKHAM BROOK-TRIB	PECKHAM POND #5	387	LOW
GLOCESTER	PEEPTOAD BROOK	SANDY BROOK POND #1	352	LOW
GLOCESTER	PEEPTOAD BROOK	SANDY BROOK POND #2	353	LOW
GLOCESTER	PEEPTOAD BROOK	COOMER LAKE	354	SIGNIFICANT
	PONAGANSET RESERVOIR-TRIB	TIN SHACK	725	LOW
GLOCESTER				
GLOCESTER	PONAGANSET RIVER	PONAGANSET RESERVOIR	165	HIGH
GLOCESTER	SAUNDERS BROOK-TRIB	O'REILLY POND	398	LOW
GLOCESTER	SHADY OAK BROOK	FACTORY MUTUAL RESEARCH CTR UPPER POND	392	LOW
GLOCESTER	SHADY OAK BROOK	FACTORY MUTUAL RESEARCH CTR LOWER POND	707	LOW
GLOCESTER	SPRING GROVE BROOK	MOWER POND	029	SIGNIFICANT
GLOCESTER	SPRING GROVE BROOK	OLD MILL POND	031	LOW
GLOCESTER	SPRING GROVE BROOK	SNAKESKIN POND	032	SIGNIFICANT
GLOCESTER	SPRING GROVE BROOK	DAVID KING FARM POND	594	SIGNIFICANT
GLOCESTER	SPRING GROVE BROOK	LEE DRIVE POND	635	LOW
GLOCESTER	SPRING GROVE BROOK-TRIB	NEW POND	397	LOW
GLOCESTER	SPRING GROVE BROOK-TRIB	DAVIS FARM POND	434	LOW
GLOCESTER	STINGO BROOK-TRIB	SHINGLE MILL POND UPPER	024	LOW
GLOCESTER	SUCKER BROOK	STEERE'S SAWMILL POND	028	LOW
GLOCESTER	SUCKER BROOK	SPRING GROVE POND	030	LOW
GLOCESTER	SUCKER BROOK	SUCKER BROOK BRIDGE POND	381	SIGNIFICANT
GLOCESTER	TARKILN BROOK-TRIB	THOMPSON POND	414	LOW
GLOCESTER	WINDSOR BROOK	MANN POND	442	LOW
GLOCESTER / SMITHFIELD	STILLWATER RIVER	WATERMAN LAKE	111	HIGH
HOPKINTON	ASHAWAY RIVER	BETHEL POND	264	LOW
HOPKINTON	ASHAWAY RIVER	ASHAWAY MILL POND	265	LOW
HOPKINTON	ASHAWAY RIVER	ASHAWAY LINE POND	266	LOW
HOPKINTON	ASHAWAY RIVER-TRIB	COTTRELL FARM POND	430	LOW
HOPKINTON	ASHAWAY RIVER-TRIB	MAPLE LAWN FARM POND	472	LOW
HOPKINTON	BLUE POND BROOK	ASHVILLE POND	227	SIGNIFICANT
HOPKINTON	BLUE POND BROOK	LOWER MILL POND	228	LOW
HOPKINTON	BLUE POND BROOK	BLUE POND	229	SIGNIFICANT
HOPKINTON	BLUE POND BROOK	LONG POND	287	LOW
HOPKINTON	BLUE POND BROOK	UNION POND	288	LOW
HOPKINTON	BLUE POND BROOK-TRIB	SILLMAN WILDLIFE MARSH	530	LOW
HOPKINTON	BRUSHY BROOK	LOCUSTVILLE POND	262	HIGH
HOPKINTON	BRUSHY BROOK-TRIB	LANGWORTHY POND	285	HIGH (PENDING SIGNIFICANT)

TOWN	RIVER	DAM NAME	STATE ID	HAZARD (12/2007)
HOPKINTON	CANONCHET BROOK	LINEWALK POND	275	LOW
HOPKINTON	CANONCHET BROOK-TRIB	HOXIE FARM POND	440	SIGNIFICANT
HOPKINTON	GLADE BROOK-TRIB	LABRECQUE FARM POND	508	LOW
HOPKINTON	GLADE BROOK-TRIB	ASHAWAY SPORTSMAN'S CLUB MARSH	560	LOW
HOPKINTON	KNAPP BROOK	KNAPP POND	276	LOW
HOPKINTON	MOSCOW BROOK	MOSCOW POND	222	LOW
HOPKINTON	MOSCOW BROOK	CENTERVILLE POND	223	LOW
HOPKINTON	MOSCOW BROOK	ROCKVILLE POND	224	LOW
HOPKINTON	MOSCOW BROOK	WINCHECK POND	225	SIGNIFICANT
HOPKINTON	MOSCOW BROOK	PINEDALE MILL POND	286	LOW
HOPKINTON	MOSCOW BROOK	SPRING STREET POND	721	LOW
HOPKINTON	PARMENTER BROOK	SMITH'S ICE POND	272	LOW
HOPKINTON	PAWCATUCK RIVER	POTTER HILL	254	LOW
HOPKINTON	ROARING BROOK	ARCADIA MILL LOWER	402	LOW
HOPKINTON	TOMAQUAG BROOK	VEILED OUTLET	724	LOW
HOPKINTON	TOMAQUAG BROOK-TRIB	HARRIS POND	274	SIGNIFICANT
HOPKINTON	TOMAQUAG BROOK-TRIB	JAMES FARM POND	494	LOW
HOPKINTON	TOMAQUAG BROOK-TRIB	LEWIS, DONALD WILDLIFE MARSH	533	LOW
HOPKINTON	WINCHECK BROOK	YAWGOOG POND	226	HIGH
HOPKINTON	WINCHECK BROOK WINCHECK POND-TRIB	GRASSY POND	289	LOW
HOPKINTON	WOOD RIVER	WYOMING POND LOWER	217	LOW
HOPKINTON / RICHMOND	WOOD RIVER	BARBERVILLE POND	215	SIGNIFICANT
HOPKINTON / RICHMOND	WOOD RIVER	WYOMING UPPER	216	HIGH
HOPKINTON / RICHMOND	WOOD RIVER	HOPE VALLEY MILL POND	245	SIGNIFICANT
			245	
HOPKINTON / RICHMOND	WOOD RIVER	ALTON POND		SIGNIFICANT
HOPKINTON / RICHMONE	WOOD RIVER	WOODVILLE POND	246	LOW
HOPKINTON / WESTERLY	PAWCATUCK RIVER	BRADFORD POND	253	_
JAMESTOWN	JAMESTOWN BROOK	JAMESTOWN RESERVOIR	574	SIGNIFICANT
JAMESTOWN	JAMESTOWN BROOK	JAMESTOWN LOWER RESERVOIR	575	SIGNIFICANT
JAMESTOWN	JAMESTOWN BROOK	RAINBOW UPPER	651	LOW
JAMESTOWN	JAMESTOWN BROOK	RAINBOW LOWER	652	LOW
JAMESTOWN	UNNAMED	TEFFT POND	738	LOW
JAMESTOWN	UNNAMED	W REACH DRIVE POND	739	LOW
JOHNSTON	ASSAPUMPSET BROOK	BELKNAP POND	127	SIGNIFICANT
JOHNSTON	ASSAPUMPSET BROOK	CAESARVILLE POND	323	SIGNIFICANT
JOHNSTON	CEDAR SWAMP BROOK	SIMMONS UPPER RESERVOIR	170	HIGH
JOHNSTON	CEDAR SWAMP BROOK	SIMMONS LOWER RESERVOIR	171	HIGH
JOHNSTON	DRY BROOK	OAK SWAMP RESERVOIR	168	HIGH
JOHNSTON	DRY BROOK	ALMY RESERVOIR	169	HIGH
JOHNSTON	DRY BROOK	HUGHESDALE POND LOWER DAM	312	LOW
JOHNSTON	DRY BROOK	HUGHESDALE POND UPPER	313	HIGH
JOHNSTON	MOSWANSICUT BROOK	KIMBALL RESERVOIR	346	SIGNIFICANT
JOHNSTON	POCASSET RIVER	POCASSET POND	310	SIGNIFICANT
JOHNSTON	POCASSET RIVER	BROWN SAWMILL POND	311	LOW
JOHNSTON	POCASSET RIVER	MEMORIAL PARK POND	422	SIGNIFICANT
JOHNSTON	POCASSET RIVER	POCASSET UPPER	647	LOW
JOHNSTON	POCASSET RIVER-TRIB	SAMPSON-ALMY POND	307	LOW
JOHNSTON	POCASSET RIVER-TRIB	DEXTER FARM POND	504	SIGNIFICANT
JOHNSTON	REAPER BROOK	STAMP FARM POND	523	LOW
JOHNSTON	SIMMONS BROOK	PIERCE UPPER	314	LOW
JOHNSTON	SIMMONS BROOK	PIERCE POND LOWER	315	LOW
JOHNSTON	SIMMONS BROOK	CHAPEL MILL	316	LOW
JOHNSTON	SIMMONS BROOK	VICTORIA MILL	317	LOW

TOWN	RIVER	DAM NAME	STATE ID	HAZARD (12/2007)
JOHNSTON	SIMMONS BROOK	PRISCILLA WORSTED	319	LOW
JOHNSTON / NORTH PROVIDENCE	WOONASQUATUCKET RIVER	GREYSTONE	131	LOW
JOHNSTON / NORTH PROVIDENCE	WOONASQUATUCKET RIVER	LYMANSVILLE	134	LOW
JOHNSTON / PROVIDENCE	WOONASQUATUCKET RIVER	MANTON MILL POND	135	LOW
LINCOLN	HANDY BROOK	HANDY POND LOWER	390	LOW
LINCOLN	HANDY BROOK	HANDY POND UPPER	391	HIGH
LINCOLN	MOSHASSUCK RIVER	BUTTERFLY POND	097	HIGH
LINCOLN	MOSHASSUCK RIVER	PEACE POND	098	LOW
LINCOLN	MOSHASSUCK RIVER	MOFFETT POND	099	HIGH
LINCOLN	MOSHASSUCK RIVER	BARNEY POND	101	HIGH
LINCOLN	MOSHASSUCK RIVER	BLEACHERY POND	104	HIGH
LINCOLN	MOSHASSUCK RIVER	LIMEROCK RESERVOIR	295	HIGH
LINCOLN	MOSHASSUCK RIVER	OLD LOUISQUISSET ROAD POND	653	LOW
LINCOLN	MOSHASSUCK RIVER-TRIB	GOLDFISH POND	100	LOW
LINCOLN	MOSHASSUCK RIVER-TRIB	BRIDLEWOOD POND	408	HIGH
LINCOLN	MOSHASSUCK RIVER-TRIB	BRIDLEWOOD UPPER END	649	HIGH
LINCOLN	MUSSEY BROOK	MEADER POND	086	LOW
LINCOLN	MUSSEY BROOK	MEMORIAL PARK	465	LOW
LINCOLN	THREADMILL BROOK	OLNEY POND	102	HIGH
LINCOLN	THREADMILL BROOK	LINCOLN WOODS CIRCULATION	607	LOW
LINCOLN	WEST RIVER-TRIB	CCRI UPPER	625	LOW
LINCOLN	WEST RIVER-TRIB	CCRI LOWER	626	LOW
LINCOLN	WEST RIVER-TRIB	LINCOLN DOWNS	627	LOW
LINCOLN / NORTH SMITHFIELD	CROOKFALL BROOK	WOONSOCKET RESERVOIR #1	070	HIGH
LITTLE COMPTON	ADAMSVILLE BROOK	ADAMSVILLE POND	746	SIGNIFICANT
LITTLE COMPTON	COLD BROOK	SIMMONS POND	474	SIGNIFICANT
LITTLE COMPTON	COLD BROOK	SIMMONS #2	609	LOW
LITTLE COMPTON	COLD BROOK	SIMMONS #3	610	LOW
LITTLE COMPTON	COLD BROOK	SIMMONS #4	611	LOW
LITTLE COMPTON	COLD BROOK	SIMMONS #5	612	LOW
LITTLE COMPTON	COLD BROOK	SIMMONS #6	613	LOW
LITTLE COMPTON	COLD BROOK	SIMMONS #7	614	LOW
LITTLE COMPTON	LONG POND-TRIB	SAKONNET GOLF COURSE WATERING HOLE	747	LOW
LITTLE COMPTON	PACHET BROOK	WATSON, HAROLD E, RESERVOIR	485	HIGH
LITTLE COMPTON	UNNAMED STREAM	SHERER POND	483	LOW
MIDDLETOWN	BAILEY BROOK	EASTON POND NORTH	584	HIGH
MIDDLETOWN	EAST PASSAGE-TRIB	PRESCOTT FARM	740	LOW
MIDDLETOWN	LITTLE CREEK	NEWPORT MEMORIAL CEMETARY	751	LOW
MIDDLETOWN	MAIDFORD BROOK	GARDINER POND	583	HIGH
MIDDLETOWN	PARADISE BROOK	NELSON POND	582	HIGH
MIDDLETOWN	UNNAMED STREAM	WANUMETONOMY POND	475	LOW
NARRAGANSETT	CROOKED BROOK	CROOKED BROOK POND	509	LOW
NARRAGANSETT	CROOKED BROOK-TRIB	SPRAGUE POND LOWER	732	LOW
NARRAGANSETT	CROOKED BROOK-TRIB	SPRAGUE POND	733	SIGNIFICANT
NARRAGANSETT	DEAD MAN BROOK	MAINELLI FARM POND	545	LOW
NARRAGANSETT	PETTAQUAMSQUTT RIVER-TRIB	CRYING BOG	757	LOW
NEW SHOREHAM	MILL TAIL BROOK	BLOCK ISLAND ROD & GUN CLUB POND	424	SIGNIFICANT
NEW SHOREHAM	MILL TAIL BROOK	MILL	765	SIGNIFICANT
NEW SHOREHAM	UNNAMED STREAM	HART'S POND	470	SIGNIFICANT
NEWPORT / MIDDLETOWN	BAILEY BROOK	EASTON POND SOUTH	585	HIGH
NORTH KINGSTOWN	ANNAQUATUCKET RIVER	HAMILTON RESERVOIR DAM	550	SIGNIFICANT
NORTH KINGSTOWN	ANNAQUATUCKET RIVER	BELLEVILLE POND	553	SIGNIFICANT
NORTH KINGSTOWN	ANNAQUATUCKET RIVER	RODMAN MILL	615	HIGH

MORTH KINGSTOWN	TOWN	RIVER	DAM NAME	STATE ID	HAZARD (12/2007)
NORTH INNOSTOWN   ANNOQUATUCKET RIVER TRIB   SECRET LAKE LOWER   705   LOW	NORTH KINGSTOWN	ANNAQUATUCKET RIVER	SIERSTORPFF	706	LOW
NORTH INNISSTOWN	NORTH KINGSTOWN	ANNAQUATUCKET RIVER-TRIB	SECRET LAKE	704	SIGNIFICANT
CHPURET RIVER TRIB	NORTH KINGSTOWN	ANNAQUATUCKET RIVER-TRIB	SECRET LAKE LOWER	705	LOW
NORTH KINGSTOWN   OLDK COVE BROOK-TIBL	NORTH KINGSTOWN	ANNAQUATUCKET RIVER-TRIB	KETTLE HOLE		
NORTH KINGSTOWN	NORTH KINGSTOWN	CHIPUXET RIVER-TRIB	SLOCUM WOODS	693	HIGH
MATTATUKET RIVER	NORTH KINGSTOWN	CHIPUXET RIVER-TRIB	SLOCUM ROAD UPPER	710	HIGH
NORTH KINGSTOWN	NORTH KINGSTOWN	DUCK COVE BROOK-TRIB	MILL POND	536	LOW
NORTH KINGSTOWN   MATTATUXET RIVER   SHADY LEA MILL   708	NORTH KINGSTOWN	MATTATUXET RIVER	SILVER SPRING LAKE	444	SIGNIFICANT (PENDING HIGH)
NORTH KINGSTOWN	NORTH KINGSTOWN	MATTATUXET RIVER	CARR POND	513	SIGNIFICANT
NORTH KINGSTOWN	NORTH KINGSTOWN	MATTATUXET RIVER	SHADY LEA MILL	708	HIGH
NORTH KINGSTOWN	NORTH KINGSTOWN	MATTATUXET RIVER-TRIB	BALD HILL NURSERY POND	497	LOW
NORTH KINGSTOWN	NORTH KINGSTOWN	PETTAQUAMSCUTT RIVER-TRIB	MAYO FARM POND	439	LOW
NORTH KINGSTOWN	NORTH KINGSTOWN	POTOWOMUT RIVER	POTOWOMUT POND	551	LOW
NORTH KINGSTOWN	NORTH KINGSTOWN	SAND HILL BROOK	TAYLOR POND	552	LOW
NORTH KINGSTOWN	NORTH KINGSTOWN	SAND HILL BROOK	DAVISVILLE MILL POND	569	LOW
NORTH KINGSTOWN	NORTH KINGSTOWN	SAND HILL BROOK	SANDHILL	703	LOW
NORTH PROVIDENCE	NORTH KINGSTOWN		PENDAR ROAD	712	LOW
NORTH PROVIDENCE	NORTH KINGSTOWN	WANNACHECOMECUT BROOK	WERTZ + VIALL POND	471	LOW
NORTH PROVIDENCE   WEST RIVER   GENEVA SPORTSMEN'S CLUB POND   0.654   LOW	NORTH PROVIDENCE	SHIPPEE BROOK	SHIPPEE POND	095	LOW
NORTH PROVIDENCE WEST RIVER DOUGLAS TERRACE POND 654 LOW MORTH PROVIDENCE WEST RIVER BLUDISQUISSET FLODO CONTROL 760 HIGH NORTH PROVIDENCE WOONASQUATUCKET RIVER ALLENDALE POND 133 LOW NORTH PROVIDENCE JOHNSTON WOONASQUATUCKET RIVER CENTREDALE 132 LOW NORTH SMITHFIELD BRANCH RIVER SLATERSVILLE RESERVOIR UPPER 133 LOW NORTH SMITHFIELD BRANCH RIVER SLATERSVILLE RESERVOIR UPPER 140 LOW NORTH SMITHFIELD BRANCH RIVER SLATERSVILLE PEPER INTERMEDIATE 045 LOW NORTH SMITHFIELD BRANCH RIVER SLATERSVILLE PEPER RIVER RETURN NO. 1 044 LOW NORTH SMITHFIELD BRANCH RIVER SLATERSVILLE LE PEPER RIVER RETURN NO. 1 045 LOW NORTH SMITHFIELD BRANCH RIVER SLATERSVILLE PEPER RIVER RETURN NO. 1 046 HIGH NORTH SMITHFIELD BRANCH RIVER SLATERSVILLE RESERVOIR MIDDLE 046 HIGH NORTH SMITHFIELD BRANCH RIVER FORESTDALE POND 047 SIGNIFICANT NORTH SMITHFIELD BRANCH RIVER FORESTDALE POND 048 HIGH NORTH SMITHFIELD CHERRY BROOK TODDS POND 067 SIGNIFICANT NORTH SMITHFIELD DAWLEY BROOK PRATT POND 055 LOW NORTH SMITHFIELD DAWLEY BROOK PRATT POND 055 LOW NORTH SMITHFIELD RANKIN BROOK WINSOR FARM POND 053 LOW NORTH SMITHFIELD RANKIN BROOK WINSOR FARM POND 053 LOW NORTH SMITHFIELD RANKIN BROOK WINSOR FARM POND 053 LOW NORTH SMITHFIELD ROOK ORTH SMITHFIELD ROOK ORTH SMITHFIELD ROOK FORT FARM POND 053 LOW NORTH SMITHFIELD ROOK FORT FARM POND 059 LOW NORTH SMITHFIELD ROOK FORT FARM POND 059 LOW NORTH SMITHFIELD ROOK FORT FARM POND 059 LOW NORTH SMITHFIELD FROOT FROOK FORT FARM POND 059 LOW NORTH SMITHFIELD FROOT FARM POND 059 LOW NORTH SMITHFIELD FORD FORD OND 050 LOW NORTH SMITHFIELD FORD FORD OND 050 LOW NORTH SMITHFIELD FORD FORD OND 050 LOW NORTH SMITHFIELD FORD FARM POND 050 LOW NORTH SMITHFIELD	NORTH PROVIDENCE	WEST RIVER	WENSCOTT RESERVOIR	084	HIGH
NORTH PROVIDENCE WEST RIVER-TRIB LOUISOUISSET FLOOD CONTROL 760 HIGH NORTH PROVIDENCE WOONASQUATUCKET RIVER ALLENDALE POND NORTH PROVIDENCE / JOHNSTON WOONASQUATUCKET RIVER CENTREDALE LOW NORTH SMITHFIELD BRANCH RIVER SLATERSVILLE RESERVOIR UPPER 132 LOW NORTH SMITHFIELD BRANCH RIVER SLATERSVILLE UPPER TRENCH RETURN NO. 1 044 LOW NORTH SMITHFIELD BRANCH RIVER SLATERSVILLE UPPER INTERMEDIATE 045 LOW NORTH SMITHFIELD BRANCH RIVER SLATERSVILLE UPPER INTERMEDIATE 046 HIGH NORTH SMITHFIELD BRANCH RIVER SLATERSVILLE RESERVOIR LOWER 047 SIGNIFICANT NORTH SMITHFIELD BRANCH RIVER SLATERSVILLE RESERVOIR LOWER 047 SIGNIFICANT NORTH SMITHFIELD BRANCH RIVER SLATERSVILLE PORD 048 HIGH NORTH SMITHFIELD BRANCH RIVER SLATERSVILLE PORD 048 HIGH NORTH SMITHFIELD BRANCH RIVER SLATERSVILLE POND 048 HIGH NORTH SMITHFIELD BRANCH RIVER SLATERSVILLE POND 048 HIGH NORTH SMITHFIELD DAWLEY BROOK TODD'S POND 047 NORTH SMITHFIELD DAWLEY BROOK TODD'S POND 055 LOW NORTH SMITHFIELD RANKIN BROOK WINSOR FARM POND 055 LOW NORTH SMITHFIELD RANKIN BROOK KAREN MARIE DRIVE POND 053 LOW NORTH SMITHFIELD TROUT BROOK OHARA POND 053 LOW NORTH SMITHFIELD TROUT BROOK FORT FARM POND 053 LOW NORTH SMITHFIELD TROUT BROOK FORT FARM POND 051 LOW NORTH SMITHFIELD TROUT BROOK FORT FARM POND 053 LOW NORTH SMITHFIELD TROUT BROOK FORT FARM POND 054 LOW NORTH SMITHFIELD TROUT BROOK BOURGET COURT POND 051 LOW NORTH SMITHFIELD TROUT BROOK BOURGET COURT POND 051 LOW NORTH SMITHFIELD TROUT BROOK BOURGET FOND 051 LOW NORTH SMITHFIELD TROUT BROOK BOURGET FOND 051 LOW NORTH SMITHFIELD TROUT BROOK BOURGET FOND 053 LOW NORTH SMITHFIELD TROUT BROOK BOURGET FOND 054 LOW NORTH SMITHFIELD TROUT BROOK BOURGET FOND 055 LOW NORTH SMITHFIELD TROUT BROOK BOURGET FOND 056 LOW NORTH SMITHFIELD TROUT BROOK BOURGET FOND 057 LOW NORTH SMITHFIELD TO LOW NORTH SMITHFIELD TO LOW NORTH SMITHFIELD	NORTH PROVIDENCE	WEST RIVER	GENEVA SPORTSMEN'S CLUB POND	085	LOW
NORTH PROVIDENCE   WOONASQUATUCKET RIVER   ALLENDALE POND   133   LOW NORTH PROVIDENCE / JOHNSTON   WOONASQUATUCKET RIVER   CENTEDALE   132   LOW NORTH SMITHFIELD   BRANCH RIVER   SLATERSVILLE RESERVOIR UPPER   043   HIGH   NORTH SMITHFIELD   BRANCH RIVER   SLATERSVILLE UPPER TRENCH RETURN NO. 1   044   LOW NORTH SMITHFIELD   BRANCH RIVER   SLATERSVILLE UPPER INTERMEDIATE   045   LOW   NORTH SMITHFIELD   BRANCH RIVER   SLATERSVILLE UPPER INTERMEDIATE   046   HIGH   NORTH SMITHFIELD   BRANCH RIVER   SLATERSVILLE RESERVOIR MIDLE   046   HIGH   NORTH SMITHFIELD   BRANCH RIVER   SLATERSVILLE RESERVOIR LOWER   047   SIGNIFICANT   SIGNIFICANT   NORTH SMITHFIELD   BRANCH RIVER   SLATERSVILLE RESERVOIR LOWER   047   SIGNIFICANT   NORTH SMITHFIELD   BRANCH RIVER   FORESTDALE POND   048   HIGH   NORTH SMITHFIELD   CHERRY BROOK   TODD'S POND   067   SIGNIFICANT   NORTH SMITHFIELD   DAWLEY BROOK   TODD'S POND   067   SIGNIFICANT   NORTH SMITHFIELD   RANKIN BROOK   WINSOR FARM POND   491   LOW   NORTH SMITHFIELD   RANKIN BROOK   WINSOR FARM POND   491   LOW   NORTH SMITHFIELD   RANKIN BROOK   WINSOR FARM POND   491   LOW   NORTH SMITHFIELD   TROUT BROOK   CHARA POND   053   LOW   NORTH SMITHFIELD   TROUT BROOK   CHARA POND   053   LOW   NORTH SMITHFIELD   TROUT BROOK   FLY & FISH CLUB   416   LOW   NORTH SMITHFIELD   TROUT BROOK   FLY & FISH CLUB   416   LOW   NORTH SMITHFIELD   TROUT BROOK   FLY & FISH CLUB   416   LOW   NORTH SMITHFIELD   TROUT BROOK   FORT FARM POND   631   LOW   NORTH SMITHFIELD   WOONASQUATUCKET RIVER   PRIMROSE POND   631   LOW   NORTH SMITHFIELD   WOONASQUATUCKET RIVER   PRIMROSE POND   417   LOW   NORTH SMITHFIELD   WOONASQUATUCKET RIVER   PRIMROSE POND   418   LOW   NORTH SMITHFIELD   WOONASQUATUCKET RIVER   GRANKER BROOK   WOONSCKET RESERVOIR #3   068   HIGH   HIGH   NORTH SMITHFIELD   WOONASQUATUCKET RIVER   GRANKER BROOK   WOONSCKET RESERVOIR #3   068   HIGH   HIGH   NORTH SMITHFIELD   WOONASQUATUCKET RIVER   GRANKER BROOK   WOONSCKET RESERVOIR #3   068   HIGH   HIGH   NORTH SMITHFIELD   WOONASQ	NORTH PROVIDENCE	WEST RIVER	DOUGLAS TERRACE POND	654	LOW
NORTH PROVIDENCE   JOHNSTON	NORTH PROVIDENCE	WEST RIVER-TRIB	LOUISQUISSET FLOOD CONTROL	760	HIGH
NORTH SMITHFIELD  BRANCH RIVER  SLATERSVILLE UPPER TRENCH RETURN NO. 1  MORTH SMITHFIELD  BRANCH RIVER  SLATERSVILLE UPPER INTERMEDIATE  MORTH SMITHFIELD  BRANCH RIVER  SLATERSVILLE UPPER INTERMEDIATE  MORTH SMITHFIELD  BRANCH RIVER  SLATERSVILLE UPPER RIVERMEDIATE  MORTH SMITHFIELD  BRANCH RIVER  SLATERSVILLE RESERVOIR MIDDLE  MORTH SMITHFIELD  BRANCH RIVER  FORESTDALE POND  MORTH SMITHFIELD  MORTH SMITHFIELD  MORTH SMITHFIELD  MORTH SMITHFIELD  RANKIN BROOK  MORTH SMITHFIELD  RANKIN BROOK  KAREN MARIE DRIVE POND  MORTH SMITHFIELD  TROUT BROOK  FLY SISH CLUB  MORTH SMITHFIELD  TROUT BROOK  FORT FARM POND  MORTH SMITHFIELD  MORASQUATUCKET RIVER  MORASQUATUCKET  BLACKSTONE RIVER  PAWTUCKET  BLACKSTONE RIVER  PAWTUCKET  FOR MULE RIVER  MORASQUATUCKET  MORASQUATUCKET RIVER  MORASQUATUCKET  MORASQUATUCKET  MORASQUATUCKET RIVER  MORASQUATUCKET  MORASQUATUCKET  MORASQUATUCKET  MORASQUATUCKET RIVER  MORASQUATUCKET  MORASQUATUCKET  MORASQUATUCKET  MORASQUATUCKET  MORASQUATUCKET  MORASQUATUCKET  MORASQUATUCKET  MORASQU	NORTH PROVIDENCE	WOONASQUATUCKET RIVER	ALLENDALE POND	133	LOW
NORTH SMITHFIELD  BRANCH RIVER  SLATERSVILLE UPPER INTERMEDIATE  O45  LOW  NORTH SMITHFIELD  BRANCH RIVER  SLATERSVILLE RESERVOIR MIDDLE  O46  HIGH  NORTH SMITHFIELD  BRANCH RIVER  SLATERSVILLE RESERVOIR MIDDLE  O46  HIGH  NORTH SMITHFIELD  BRANCH RIVER  SLATERSVILLE RESERVOIR MIDDLE  O47  SIGNIFICANT  NORTH SMITHFIELD  BRANCH RIVER  SLATERSVILLE RESERVOIR LOWER  O47  SIGNIFICANT  NORTH SMITHFIELD  O48  HIGH  NORTH SMITHFIELD  O57  CHERRY BROOK  TODD'S POND  O67  SIGNIFICANT  NORTH SMITHFIELD  DAWLEY BROOK  PRATT POND  O55  LOW  NORTH SMITHFIELD  RANKIN BROOK  WINSOR FARM POND  O55  LOW  NORTH SMITHFIELD  RANKIN BROOK  KAREN MARIE DRIVE POND  O53  LOW  NORTH SMITHFIELD  RANKIN BROOK  FIR SMITHFIELD  RORTH SMITH	NORTH PROVIDENCE / JOHNSTON	WOONASQUATUCKET RIVER	CENTREDALE	132	LOW
NORTH SMITHFIELD  BRANCH RIVER  SLATERSVILLE UPPER INTERMEDIATE  045 LOW  NORTH SMITHFIELD  BRANCH RIVER  SLATERSVILLE RESERVOIR MIDDLE  046 HIGH  NORTH SMITHFIELD  BRANCH RIVER  SLATERSVILLE RESERVOIR LOWER  047 SIGNIFICANT  NORTH SMITHFIELD  BRANCH RIVER  FORESTDALE POND  048 HIGH  NORTH SMITHFIELD  CHERRY BROOK  TODD'S POND  067 SIGNIFICANT  NORTH SMITHFIELD  DAWLEY BROOK  PRATT POND  OS5 LOW  NORTH SMITHFIELD  RANKIN BROOK  WINSOR FARM POND  NORTH SMITHFIELD  RANKIN BROOK  RAREN MARIE DRIVE POND  OS3 LOW  NORTH SMITHFIELD  TROUT BROOK  FU ARAP OND  OS3 LOW  NORTH SMITHFIELD  TROUT BROOK  FU ARAP OND  OS3 LOW  NORTH SMITHFIELD  TROUT BROOK  FORT FARM POND  OS3 LOW  NORTH SMITHFIELD  TROUT BROOK  FORT FARM POND  ORTH SMITHFIELD  ORDH	NORTH SMITHFIELD	BRANCH RIVER	SLATERSVILLE RESERVOIR UPPER	043	HIGH
NORTH SMITHFIELD BRANCH RIVER SLATERSVILLE RESERVOIR MIDDLE 046 HIGH NORTH SMITHFIELD BRANCH RIVER FORESTDALE POND 048 HIGH NORTH SMITHFIELD BRANCH RIVER FORESTDALE POND 048 HIGH NORTH SMITHFIELD CHERRY BROOK TODD'S POND 067 SIGNIFICANT NORTH SMITHFIELD DAWLEY BROOK PRATT POND 055 LOW NORTH SMITHFIELD RANKIN BROOK WINSOR FARM POND NORTH SMITHFIELD RANKIN BROOK NORTH SMITHFIELD TROUT BROOK OHARA POND NORTH SMITHFIELD TROUT BROOK FLY & FISH CLUB FOR THE SMITHFIELD TROUT BROOK FOR T FARM POND NORTH SMITHFIELD TROUT BROOK FOR T FARM POND TROUT BROOK BOURGET COURT POND TO S99 LOW NORTH SMITHFIELD NORTH SMITHFIELD WOONASQUATUCKET RIVER PRIMROSE POND LOWER NORTH SMITHFIELD WOONASQUATUCKET RIVER PRIMROSE POND LOWER NORTH SMITHFIELD WOONASQUATUCKET RIVER PRIMROSE POND HATE NORTH SMITHFIELD WOONASQUATUCKET RIVER PRIMROSE POND HATE NORTH SMITHFIELD WOONASQUATUCKET RIVER PRAWTUCKET PRAWTUCKET BLACKSTONE RIVER PAWTUCKET BLACKSTONE RIVER PAWTUCKET BLACKSTONE RIVER PAWTUCKET PAWTUCKET PAWTUCKET TEN MILE RIVER LEBANON MILL PAWTUCKET TEN MILE RIVER LOW SIGNIFICANT	NORTH SMITHFIELD	BRANCH RIVER	SLATERSVILLE UPPER TRENCH RETURN NO. 1	044	LOW
NORTH SMITHFIELD BRANCH RIVER FORESTDALE POND 048 HIGH NORTH SMITHFIELD BRANCH RIVER FORESTDALE POND 047 SIGNIFICANT NORTH SMITHFIELD CHERY BROOK TODD'S POND 057 SIGNIFICANT NORTH SMITHFIELD DAWLEY BROOK PRATT POND NORTH SMITHFIELD RANKIN BROOK WINSOR FARM POND NORTH SMITHFIELD RANKIN BROOK NORTH SMITHFIELD ROUT BROOK NORTH SMITHFIELD ROUT BROOK FORT FARM POND NORTH SMITHFIELD ROUT BROOK RORTH SMITHFIELD ROONASQUATUCKET RIVER ROONASQUATUCKET RIVER RORTH SMITHFIELD ROONASQUATUCKET RIVER ROONASQUATU	NORTH SMITHFIELD	BRANCH RIVER	SLATERSVILLE UPPER INTERMEDIATE	045	LOW
NORTH SMITHFIELD  BRANCH RIVER  FORESTDALE POND  O67  SIGNIFICANT  NORTH SMITHFIELD  DAWLEY BROOK  TODD'S POND  O55  LOW  NORTH SMITHFIELD  DAWLEY BROOK  RANKIN BROOK  RANKIN BROOK  RANKIN BROOK  RANKIN BROOK  RANKIN BROOK  RANKIN BROOK  RARNIN BROOK  RORTH SMITHFIELD  ROWNIN BROOK  ROWNIN BROOK  ROWNIN BROOK  ROWNIN BROOK  ROWNIN BROOK  ROWNIN BROOK  ROWN	NORTH SMITHFIELD	BRANCH RIVER	SLATERSVILLE RESERVOIR MIDDLE	046	HIGH
NORTH SMITHFIELD  CHERRY BROOK  DAWLEY BROOK  PRATT POND  DAWLEY BROOK  PRATT POND  DAWLEY BROOK  PRATT POND  RANKIN BROOK  NORTH SMITHFIELD  TROUT BROOK  FLY & FISH CLUB  HELD  TROUT BROOK  FLY & FISH CLUB  NORTH SMITHFIELD  TROUT BROOK  FORT FARM POND  S31  LOW  NORTH SMITHFIELD  TROUT BROOK  FORT FARM POND #11  S39  LOW  NORTH SMITHFIELD  TROUT BROOK  BOURGET COURT POND  S31  LOW  NORTH SMITHFIELD  NORTH SMITHFIELD  UNNAMED STREAM  CHESTER ST. POND  S99  LOW  NORTH SMITHFIELD  WOONASQUATUCKET RIVER  PRIMROSE POND LOWER  NORTH SMITHFIELD  WOONASQUATUCKET RIVER  MINGOLA POND  417  LOW  NORTH SMITHFIELD  WOONASQUATUCKET RIVER  RINGOLA POND  418  LOW  NORTH SMITHFIELD  WOONASQUATUCKET RIVER  GESARIO POND  418  LOW  NORTH SMITHFIELD  WOONASQUATUCKET RIVER  GARDNER FARM POND  448  LOW  NORTH SMITHFIELD  WOONASQUATUCKET RIVER  GARDNER FARM POND  448  LOW  NORTH SMITHFIELD  WOONASQUATUCKET RIVER  GARDNER FARM POND  448  LOW  NORTH SMITHFIELD  WOONASQUATUCKET RIVER  GARDNER FARM POND  448  LOW  NORTH SMITHFIELD  WOONASQUATUCKET RIVER  GARDNER FARM POND  440  LOW  NORTH SMITHFIELD  WOONASQUATUCKET RIVER  GARDNER FARM POND  460  LOW  PAWTUCKET  BLACKSTONE RIVER  PAWTUCKET LOWER  PAWTUCKET  BLACKSTONE RIVER  PAWTUCKET LOWER  PAWTUCKET  BLACKSTONE RIVER  PAWTUCKET LOWER  PAWTUCKET  TEN MILE RIVER  LEBANON MILL  293  LOW  PAWTUCKET  TEN MILE RIVER  TEN MILE RIVER  TEN MILE RIVER  LEBANON MILL  293  LOW  PORTSMOUTH  PARTICUCKET  TEN MILE RIVER  SLATER PARK  702  LOW  PORTSMOUTH  PORTSMOUTH  EAST PASSAGE-TRIB  MELVILLE #1  761  SIGNIFICANT	NORTH SMITHFIELD	BRANCH RIVER	SLATERSVILLE RESERVOIR LOWER	047	SIGNIFICANT
NORTH SMITHFIELD  DAWLEY BROOK  RANKIN BROOK  WINSOR FARM POND  A91  LOW  NORTH SMITHFIELD  RANKIN BROOK  KAREN MARIE DRIVE POND  632  LOW  NORTH SMITHFIELD  TROUT BROOK  O'HARA POND  O53  LOW  NORTH SMITHFIELD  TROUT BROOK  FLY & FISH CLUB  A16  LOW  NORTH SMITHFIELD  TROUT BROOK  FORT FARM POND #1  S39  LOW  NORTH SMITHFIELD  TROUT BROOK  FORT FARM POND #1  S39  LOW  NORTH SMITHFIELD  TROUT BROOK  BOURGET COURT POND  G31  LOW  NORTH SMITHFIELD  WOONASQUATUCKET RIVER  NORTH SMITHFIELD  WOONASQUATUCKET RIVER  MINGOLA POND  A17  LOW  NORTH SMITHFIELD  WOONASQUATUCKET RIVER  MINGOLA POND  417  LOW  NORTH SMITHFIELD  WOONASQUATUCKET RIVER  MINGOLA POND  418  LOW  NORTH SMITHFIELD  WOONASQUATUCKET RIVER  MINGOLA POND  418  LOW  NORTH SMITHFIELD  WOONASQUATUCKET RIVER  GARDNER FARM POND  418  LOW  NORTH SMITHFIELD  WOONASQUATUCKET RIVER  GARDNER FARM POND  418  LOW  NORTH SMITHFIELD  WOONASQUATUCKET RIVER  GARDNER FARM POND  418  LOW  NORTH SMITHFIELD  WOONASQUATUCKET RIVER  GARDNER FARM POND  418  LOW  NORTH SMITHFIELD  WOONASQUATUCKET RIVER  GARDNER FARM POND  460  LOW  NORTH SMITHFIELD  SOMASQUATUCKET RIVER  GARDNER FARM POND  460  LOW  NORTH SMITHFIELD  WOONASQUATUCKET RIVER  GARDNER FARM POND  460  LOW  NORTH SMITHFIELD  WOONASQUATUCKET RIVER  GARDNER FARM POND  460  LOW  PAWTUCKET  BLACKSTONE RIVER  PAWTUCKET UPPER  665  LOW  PAWTUCKET  BLACKSTONE RIVER  PAWTUCKET UPPER  665  LOW  PAWTUCKET  TEN MILE RIVER  LEBANON MILL  293  LOW  PAWTUCKET  TEN MILE RIVER  TEN MILE RESERVATION  294  SIGNIFICANT (PENDING LOW)  PAWTUCKET  TEN MILE RIVER  TEN MILE RESERVATION  546  LOW  PORTSMOUTH  PARTSMOUTH  BARKER BROOK  PORTSMOUTH  EAST PASSAGE-TRIB	NORTH SMITHFIELD	BRANCH RIVER	FORESTDALE POND	048	HIGH
NORTH SMITHFIELD RANKIN BROOK RANKIN BROOK RARKIN BROOK ROON ROON ROON ROON ROON ROON ROON	NORTH SMITHFIELD	CHERRY BROOK	TODD'S POND	067	SIGNIFICANT
NORTH SMITHFIELD RANKIN BROOK RORTH SMITHFIELD ROUT BROOK OHARA POND OS3 LOW NORTH SMITHFIELD TROUT BROOK FLY & FISH CLUB NORTH SMITHFIELD TROUT BROOK FORT FARM POND #1 S39 LOW NORTH SMITHFIELD TROUT BROOK FORT FARM POND #1 S39 LOW NORTH SMITHFIELD TROUT BROOK RORTH SMITHFIELD TROUT BROOK RORTH SMITHFIELD TROUT BROOK BOURGET COURT POND S39 LOW NORTH SMITHFIELD UNNAMED STREAM CHESTER ST. POND NORTH SMITHFIELD WOONASQUATUCKET RIVER PRIMROSE POND LOWER NORTH SMITHFIELD WOONASQUATUCKET RIVER MINGOLA POND NORTH SMITHFIELD WOONASQUATUCKET RIVER GARDNER FARM POND NORTH SMITHFIELD SIGNIFICANT (PENDING LOW) PAWTUCKET TEN MILE RIVER LEBANON MILL PAWTUCKET TEN MILE RIVER LEBANON MILL PAWTUCKET TEN MILE RIVER LEBANON MILL SIGNIFICANT (PENDING LOW) PORTSMOUTH BARKER BROOK PORTSMOUTH BASSAGE-TRIB MELVILLE #1 T61 SIGNIFICANT	NORTH SMITHFIELD	DAWLEY BROOK	PRATT POND	055	LOW
NORTH SMITHFIELD TROUT BROOK O'HARA POND 053 LOW NORTH SMITHFIELD TROUT BROOK FLY & FISH CLUB 416 LOW NORTH SMITHFIELD TROUT BROOK FORT FARM POND #1 539 LOW NORTH SMITHFIELD TROUT BROOK BOURGET COURT POND 631 LOW NORTH SMITHFIELD UNNAMED STREAM CHESTER ST. POND 599 LOW NORTH SMITHFIELD WOONASQUATUCKET RIVER PRIMROSE POND LOWER 107 LOW NORTH SMITHFIELD WOONASQUATUCKET RIVER MINGOLA POND 417 LOW NORTH SMITHFIELD WOONASQUATUCKET RIVER MINGOLA POND 418 LOW NORTH SMITHFIELD WOONASQUATUCKET RIVER GARDNER FARM POND 418 LOW NORTH SMITHFIELD WOONASQUATUCKET RIVER GARDNER FARM POND 460 LOW NORTH SMITHFIELD WOONASQUATUCKET RIVER GARDNER FARM POND 460 LOW NORTH SMITHFIELD SMITHFIELD CROOKFALL BROOK WOONSOCKET RESERVOIR #3 068 HIGH PAWTUCKET BLACKSTONE RIVER PAWTUCKET LOWER 066 LOW PAWTUCKET BLACKSTONE RIVER PAWTUCKET LOWER 066 LOW PAWTUCKET BLACKSTONE RIVER LEBANON MILL 293 LOW PAWTUCKET TEN MILE RIVER LEBANON MILL 293 LOW PAWTUCKET TEN MILE RIVER SLATER PARK 702 LOW PORTSMOUTH BASSAGE-TRIB MELVILLE #1 761 SIGNIFICANT	NORTH SMITHFIELD	RANKIN BROOK	WINSOR FARM POND	491	LOW
NORTH SMITHFIELD TROUT BROOK FLY & FISH CLUB NORTH SMITHFIELD TROUT BROOK FORT FARM POND #1 539 LOW NORTH SMITHFIELD TROUT BROOK BOURGET COURT POND SORTH SMITHFIELD NORTH SMITHFIELD UNNAMED STREAM CHESTER ST. POND SORTH SMITHFIELD WOONASQUATUCKET RIVER PRIMROSE POND LOWER NORTH SMITHFIELD WOONASQUATUCKET RIVER MINGOLA POND NORTH SMITHFIELD WOONASQUATUCKET RIVER CESARIO POND WORTH SMITHFIELD WOONASQUATUCKET RIVER NORTH SMITHFIELD WOONASQUATUCKET RIVER CESARIO POND WORTH SMITHFIELD WOONASQUATUCKET RIVER GARDNER FARM POND WOONASQUATUCKET RIVER WOONASQUATUCKET RIVER GARDNER FARM POND WOONASQUATUCKET RIVER WOONASQUATUCKET RIVER GARDNER FARM POND WOONASQUATUCKET RIVER WOONASQUATUCKET RIVER WOONASQUATUCKET RIVER GARDNER FARM POND WOONASQUATUCKET RIVER GARDNER FARM POND WOONASQUATUCKET RIVER WOONSOCKET RESERVOIR #3 WOONSOCKET RESERVOIR #4 WOONSOCKET RESERVOIR #4 WOONSOCKET RESERVOIR #4 WOONSOCKET RESERVOIR #4 WOO	NORTH SMITHFIELD	RANKIN BROOK	KAREN MARIE DRIVE POND	632	LOW
NORTH SMITHFIELD TROUT BROOK SMITHFIELD TROUT BROOK BOURGET COURT POND 631 LOW NORTH SMITHFIELD UNNAMED STREAM CHESTER ST. POND S99 LOW NORTH SMITHFIELD WOONASQUATUCKET RIVER CESARIO POND 417 LOW NORTH SMITHFIELD WOONASQUATUCKET RIVER GARDNER FARM POND 460 LOW NORTH SMITHFIELD CROOKFALL BROOK WOONSOCKET RESERVOIR #3 068 HIGH PAWTUCKET BLACKSTONE RIVER PAWTUCKET UPPER 065 LOW PAWTUCKET BLACKSTONE RIVER PAWTUCKET UPPER 066 LOW PAWTUCKET BLACKSTONE RIVER PAWTUCKET UPPER 066 LOW PAWTUCKET TEN MILE RIVER LEBANON MILL 293 LOW PAWTUCKET TEN MILE RIVER LEBANON MILL 293 LOW PAWTUCKET TEN MILE RIVER TEN MILE RISERVATION 294 SIGNIFICANT (PENDING LOW) PORTSMOUTH BARKER BROOK PORTSMOUTH BBEY POND 546 LOW PORTSMOUTH BARKER BROOK PORTSMOUTH BBEY POND 546 LOW	NORTH SMITHFIELD	TROUT BROOK	O'HARA POND	053	LOW
NORTH SMITHFIELD  TROUT BROOK  NORTH SMITHFIELD  UNNAMED STREAM  CHESTER ST. POND  599  LOW  NORTH SMITHFIELD  WOONASQUATUCKET RIVER  PRIMROSE POND LOWER  NORTH SMITHFIELD  WOONASQUATUCKET RIVER  MINGOLA POND  VORTH SMITHFIELD  WOONASQUATUCKET RIVER  MINGOLA POND  417  LOW  NORTH SMITHFIELD  WOONASQUATUCKET RIVER  ROOK  NORTH SMITHFIELD  WOONASQUATUCKET RIVER  GARDNER FARM POND  A60  LOW  NORTH SMITHFIELD  CROOKFALL BROOK  WOONSOCKET RESERVOIR #3  MORTH SMITHFIELD  CROOKFALL BROOK  PAWTUCKET  BLACKSTONE RIVER  PAWTUCKET UPPER  MELACKSTONE RIVER  PAWTUCKET UPPER  MELACKET  BLACKSTONE RIVER  PAWTUCKET UPPER  MELACKET  BLACKSTONE RIVER  PAWTUCKET UPPER  MELACKET  TEN MILE RIVER  TEN MILE RIVER  TEN MILE RIVER  TEN MILE RIVER  SLATER PARK  TOZ  LOW  PORTSMOUTH  BARKER BROOK  PORTSMOUTH ABBEY POND  MELVILLE #1  T61  SIGNIFICANT	NORTH SMITHFIELD	TROUT BROOK	FLY & FISH CLUB	416	LOW
NORTH SMITHFIELD  NORTH SMITHFIELD  WOONASQUATUCKET RIVER PRIMROSE POND LOWER  NORTH SMITHFIELD  WOONASQUATUCKET RIVER MINGOLA POND  NORTH SMITHFIELD  WOONASQUATUCKET RIVER MINGOLA POND  NORTH SMITHFIELD  WOONASQUATUCKET RIVER CESARIO POND  NORTH SMITHFIELD  WOONASQUATUCKET RIVER GARDNER FARM POND  NORTH SMITHFIELD  WOONASQUATUCKET RIVER GARDNER FARM POND  NORTH SMITHFIELD  CROOKFALL BROOK WOONSOCKET RESERVOIR #3  068  HIGH  PAWTUCKET BLACKSTONE RIVER PAWTUCKET UPPER  065  LOW  PAWTUCKET BLACKSTONE RIVER PAWTUCKET LOWER  PAWTUCKET BLACKSTONE RIVER PAWTUCKET UPPER PAWTUC	NORTH SMITHFIELD		FORT FARM POND #1	539	LOW
NORTH SMITHFIELD  NORTH SMITHFIELD  WOONASQUATUCKET RIVER PRIMROSE POND LOWER  NORTH SMITHFIELD  WOONASQUATUCKET RIVER MINGOLA POND  NORTH SMITHFIELD  WOONASQUATUCKET RIVER MINGOLA POND  NORTH SMITHFIELD  WOONASQUATUCKET RIVER CESARIO POND  NORTH SMITHFIELD  WOONASQUATUCKET RIVER GARDNER FARM POND  NORTH SMITHFIELD  WOONASQUATUCKET RIVER GARDNER FARM POND  NORTH SMITHFIELD  CROOKFALL BROOK WOONSOCKET RESERVOIR #3  068  HIGH  PAWTUCKET BLACKSTONE RIVER PAWTUCKET UPPER  065  LOW  PAWTUCKET BLACKSTONE RIVER PAWTUCKET LOWER  PAWTUCKET BLACKSTONE RIVER PAWTUCKET UPPER PAWTUC	NORTH SMITHFIELD	TROUT BROOK	BOURGET COURT POND	631	LOW
NORTH SMITHFIELD WOONASQUATUCKET RIVER CESARIO POND H18 LOW NORTH SMITHFIELD WOONASQUATUCKET RIVER CESARIO POND WOONASQUATUCKET RIVER CESARIO POND H18 LOW NORTH SMITHFIELD WOONASQUATUCKET RIVER GARDNER FARM POND WOONASQUATUCKET RIVER CESARIO POND H60 LOW NORTH SMITHFIELD / SMITHFIELD CROOKFALL BROOK WOONSOCKET RESERVOIR #3 WOONSOCKET RESERV	NORTH SMITHFIELD		CHESTER ST. POND	599	LOW
NORTH SMITHFIELD  CROOKFALL BROOK  NOONSOCKET RESERVOIR #3  068  HIGH  PAWTUCKET  BLACKSTONE RIVER  PAWTUCKET UPPER  065  LOW  PAWTUCKET  BLACKSTONE RIVER  PAWTUCKET LOWER  066  LOW  PAWTUCKET  TEN MILE RIVER  LEBANON MILL  293  LOW  PAWTUCKET  TEN MILE RIVER  TEN MILE RESERVATION  PAWTUCKET  TEN MILE RIVER  SLATER PARK  702  LOW  PORTSMOUTH  BARKER BROOK  PORTSMOUTH ABBEY POND  546  LOW  PORTSMOUTH  BASSAGE-TRIB  MELVILLE #1  761  SIGNIFICANT	NORTH SMITHFIELD	WOONASQUATUCKET RIVER	PRIMROSE POND LOWER	107	LOW
NORTH SMITHFIELD WOONASQUATUCKET RIVER GARDNER FARM POND 460 LOW NORTH SMITHFIELD / SMITHFIELD CROOKFALL BROOK WOONSOCKET RESERVOIR #3 068 HIGH PAWTUCKET BLACKSTONE RIVER PAWTUCKET UPPER 065 LOW PAWTUCKET BLACKSTONE RIVER PAWTUCKET LOWER 066 LOW PAWTUCKET TEN MILE RIVER LEBANON MILL 293 LOW PAWTUCKET TEN MILE RIVER TEN MILE RESERVATION 294 SIGNIFICANT (PENDING LOW) PAWTUCKET TEN MILE RIVER SLATER PARK 702 LOW PORTSMOUTH BARKER BROOK PORTSMOUTH ABBEY POND 546 LOW PORTSMOUTH EAST PASSAGE-TRIB MELVILLE #1 761 SIGNIFICANT	NORTH SMITHFIELD	WOONASQUATUCKET RIVER	MINGOLA POND	417	LOW
NORTH SMITHFIELD / SMITHFIELD   CROOKFALL BROOK   WOONSOCKET RESERVOIR #3   068   HIGH   PAWTUCKET   BLACKSTONE RIVER   PAWTUCKET UPPER   065   LOW   PAWTUCKET   BLACKSTONE RIVER   PAWTUCKET LOWER   066   LOW   PAWTUCKET   TEN MILE RIVER   LEBANON MILL   293   LOW   PAWTUCKET   TEN MILE RIVER   TEN MILE RESERVATION   294   SIGNIFICANT (PENDING LOW)   PAWTUCKET   TEN MILE RIVER   SLATER PARK   702   LOW   PORTSMOUTH   BARKER BROOK   PORTSMOUTH ABBEY POND   546   LOW   PORTSMOUTH   EAST PASSAGE-TRIB   MELVILLE #1   761   SIGNIFICANT	NORTH SMITHFIELD	WOONASQUATUCKET RIVER	CESARIO POND	418	LOW
PAWTUCKET BLACKSTONE RIVER PAWTUCKET UPPER 065 LOW  PAWTUCKET BLACKSTONE RIVER PAWTUCKET LOWER 066 LOW  PAWTUCKET TEN MILE RIVER LEBANON MILL 293 LOW  PAWTUCKET TEN MILE RIVER TEN MILE RESERVATION 294 SIGNIFICANT (PENDING LOW)  PAWTUCKET TEN MILE RIVER SLATER PARK 702 LOW  PORTSMOUTH BARKER BROOK PORTSMOUTH ABBEY POND 546 LOW  PORTSMOUTH EAST PASSAGE-TRIB MELVILLE #1 761 SIGNIFICANT	NORTH SMITHFIELD	WOONASQUATUCKET RIVER	GARDNER FARM POND	460	LOW
PAWTUCKET BLACKSTONE RIVER PAWTUCKET LOWER 066 LOW PAWTUCKET TEN MILE RIVER LEBANON MILL 293 LOW PAWTUCKET TEN MILE RIVER TEN MILE RESERVATION 294 SIGNIFICANT (PENDING LOW) PAWTUCKET TEN MILE RIVER SLATER PARK 702 LOW PORTSMOUTH BARKER BROOK PORTSMOUTH ABBEY POND 546 LOW PORTSMOUTH EAST PASSAGE-TRIB MELVILLE #1 761 SIGNIFICANT	NORTH SMITHFIELD / SMITHFIELD	CROOKFALL BROOK	WOONSOCKET RESERVOIR #3	068	HIGH
PAWTUCKETBLACKSTONE RIVERPAWTUCKET LOWER066LOWPAWTUCKETTEN MILE RIVERLEBANON MILL293LOWPAWTUCKETTEN MILE RIVERTEN MILE RESERVATION294SIGNIFICANT (PENDING LOW)PAWTUCKETTEN MILE RIVERSLATER PARK702LOWPORTSMOUTHBARKER BROOKPORTSMOUTH ABBEY POND546LOWPORTSMOUTHEAST PASSAGE-TRIBMELVILLE #1761SIGNIFICANT	PAWTUCKET	BLACKSTONE RIVER	PAWTUCKET UPPER	065	LOW
PAWTUCKETTEN MILE RIVERTEN MILE RESERVATION294SIGNIFICANT (PENDING LOW)PAWTUCKETTEN MILE RIVERSLATER PARK702LOWPORTSMOUTHBARKER BROOKPORTSMOUTH ABBEY POND546LOWPORTSMOUTHEAST PASSAGE-TRIBMELVILLE #1761SIGNIFICANT	PAWTUCKET			066	LOW
PAWTUCKETTEN MILE RIVERTEN MILE RESERVATION294SIGNIFICANT (PENDING LOW)PAWTUCKETTEN MILE RIVERSLATER PARK702LOWPORTSMOUTHBARKER BROOKPORTSMOUTH ABBEY POND546LOWPORTSMOUTHEAST PASSAGE-TRIBMELVILLE #1761SIGNIFICANT	PAWTUCKET	TEN MILE RIVER	LEBANON MILL	293	LOW
PAWTUCKETTEN MILE RIVERSLATER PARK702LOWPORTSMOUTHBARKER BROOKPORTSMOUTH ABBEY POND546LOWPORTSMOUTHEAST PASSAGE-TRIBMELVILLE #1761SIGNIFICANT	PAWTUCKET	TEN MILE RIVER	TEN MILE RESERVATION		SIGNIFICANT (PENDING LOW)
PORTSMOUTH BARKER BROOK PORTSMOUTH ABBEY POND 546 LOW PORTSMOUTH EAST PASSAGE-TRIB MELVILLE #1 761 SIGNIFICANT	PAWTUCKET			702	LOW
PORTSMOUTH EAST PASSAGE-TRIB MELVILLE #1 761 SIGNIFICANT	PORTSMOUTH		PORTSMOUTH ABBEY POND	546	LOW
	PORTSMOUTH	EAST PASSAGE-TRIB		761	SIGNIFICANT
	PORTSMOUTH				

TOWN	RIVER	DAM NAME	STATE ID	HAZARD (12/2007)
PORTSMOUTH	EAST PASSAGE-TRIB	MELVILLE #3	763	LOW
PORTSMOUTH	LAWTON VALLEY BROOK	LAWTON VALLEY RESERVOIR	395	HIGH
PORTSMOUTH	LAWTON VALLEY BROOK	SISSON POND	580	HIGH
PORTSMOUTH	LAWTON VALLEY BROOK	ST MARYS POND	581	HIGH
PORTSMOUTH	UNNAMED STREAM	HIRSCH FARM POND	438	LOW
PROVIDENCE	MASHAPAUG BROOK	MASHAPAUG POND	174	LOW
PROVIDENCE	MASHAPAUG BROOK	CUNLIFF POND	300	SIGNIFICANT
PROVIDENCE	MOSHASSUCK RIVER	AMERICAN SCREW	106	LOW
PROVIDENCE	WEST RIVER	GENEVA POND	089	SIGNIFICANT
PROVIDENCE	WEST RIVER	WHIPPLE POND	090	LOW
PROVIDENCE	WEST RIVER	WANSKUCK POND	091	LOW
PROVIDENCE	WEST RIVER	LEONARD	092	LOW
PROVIDENCE	WEST RIVER	CANADA LOWER POND	094	LOW
PROVIDENCE	WEST RIVER-TRIB	CANADA UPPER POND	093	SIGNIFICANT
PROVIDENCE	WOONASQUATUCKET RIVER	ATLANTIC MILLS POND	138	LOW
PROVIDENCE	WOONASQUATUCKET RIVER	PARAGON POND	139	LOW
PROVIDENCE	WOONASQUATUCKET RIVER	RISING SUN POND	140	LOW
PROVIDENCE / JOHNSTON	WOONASQUATUCKET RIVER	DYERVILLE	136	LOW
RICHMOND	BEAVER RIVER	DECAPPETT POND	230	LOW
RICHMOND	BEAVER RIVER	TUG HOLLOW POND	232	LOW
RICHMOND	BEAVER RIVER-TRIB	TUG HOLLOW ROAD POND	718	LOW
RICHMOND	DIAMOND BROOK	HABEREK FARM POND	458	LOW
RICHMOND	DIAMOND BROOK	CAROLINA TROUT POND	476	LOW
RICHMOND	MEADOW BROOK	WOOD RIVER JUNCTION	273	SIGNIFICANT
RICHMOND	UNNAMED	BAILEY	717	LOW
RICHMOND	WHITE BROOK	LILLIBRIDGE POND	259	LOW
RICHMOND	WHITE BROOK	WHITE'S POND	261	HIGH
RICHMOND	WHITE BROOK	TANNER POND	280	LOW
RICHMOND	WHITE BROOK	DUCK POND	466	LOW
RICHMOND	WHITE BROOK-TRIB	WELLS POND	260	LOW
SCITUATE	BRANDY BROOK	PINE SWAMP RESERVOIR #1	361	SIGNIFICANT
SCITUATE	BRANDY BROOK	DUCK POND	363	LOW
SCITUATE	BRANDY BROOK	MATHEWSON POND	364	LOW
SCITUATE	BRANDY BROOK	SHOESTRING MILL	648	SIGNIFICANT
SCITUATE	BRANDY BROOK	SAUNDERSVILLE	754	LOW
SCITUATE	COLVIN BROOK-TRIB	KEEBLER FARM POND	542	SIGNIFICANT
SCITUATE	CORK BROOK	SUDDARD LANE POND	643	LOW
SCITUATE	KENT BROOK	BETTY	657	LOW
SCITUATE	KING BROOK	KING POND	367	LOW
SCITUATE	MOSWANSICUT BROOK	MOSWANSICUT POND	162	SIGNIFICANT
SCITUATE	PAWTUXET RIVER	FISKEVILLE	192	LOW
SCITUATE	PAWTUXET RIVER-NORTH BRANCH	HOPE	160	SIGNIFICANT
SCITUATE	PAWTUXET RIVER-NORTH BRANCH	GAINER MEMORIAL	161	HIGH
SCITUATE	PAWTUXET RIVER-NORTH BRANCH	HORSESHOE	360	SIGNIFICANT
SCITUATE	PONAGANSET RIVER	BARDEN RESERVOIR	164	SIGNIFICANT
SCITUATE	RUSH BROOK	TEDDY DEXTER	650	LOW
SCITUATE	SCITUATE RESERVOIR-TRIB	THEATER POND	646	LOW
SCITUATE	SPRUCE BROOK	FOUR CORNERS	644	LOW
SCITUATE	UNNAMED STREAM	PINE SWAMP RESERVOIR #2 (AUX TO #1)	362	LOW
SCITUATE	WESTCONNAUG BROOK	PEABODY RESERVOIR LOWER	344	LOW
SCITUATE	WESTCONNAUG BROOK WESTCONNAUG BROOK	JORDAN POND	345	SIGNIFICANT
SCITUATE	WILBUR HOLLOW BROOK	BURTON POND	329	LOW
SCITUATE	WILBUR HOLLOW BROOK	POTTERVILLE POND	330	LOW
OOHOAIL	WILDUIT HOLLOW DITOUT	I OTTENVILLE FOND	330	LUVV

TOWN	RIVER	DAM NAME	STATE ID	HAZARD (12/2007)
SCITUATE	WILBUR HOLLOW BROOK	POTTER POND	331	LOW
SCITUATE	WILBUR HOLLOW BROOK	ABNER'S POND	332	LOW
SCITUATE	WILBUR HOLLOW BROOK-TRIB	PECK FARM POND	511	LOW
SMITHFIELD	HARRIS BROOK	HARRIS POND	142	LOW
SMITHFIELD	HAWKINS BROOK	SEBILLE POND	119	LOW
SMITHFIELD	NINE FOOT BROOK	JIM EVANS ROAD POND	737	LOW
SMITHFIELD	REAPER BROOK	GRANITE MILL POND	122	LOW
SMITHFIELD	REAPER BROOK	HAWKINS POND	123	SIGNIFICANT
SMITHFIELD	REAPER BROOK	REAPER POND	124	LOW
SMITHFIELD	REAPER BROOK	MOUNTAINDALE RESERVOIR	125	LOW
SMITHFIELD	SLACK RESERVOIR BROOK	HOPKINS POND	116	SIGNIFICANT (PENDING HIGH)
SMITHFIELD	SLACK RESERVOIR BROOK	MOWRY POND	117	SIGNIFICANT
SMITHFIELD	STILLWATER RIVER	GREENVILLE MILL POND	112	LOW
SMITHFIELD	STILLWATER RIVER	KNIGHT MILL POND	113	LOW
SMITHFIELD	STILLWATER RIVER	STILLWATER MILL POND	114	LOW
SMITHFIELD	STILLWATER RIVER-TRIB	SLACK RESERVOIR	115	HIGH
SMITHFIELD	STILLWATER RIVER-TRIB	SPRAGUE UPPER RESERVOIR	120	HIGH
SMITHFIELD	STILLWATER RIVER-TRIB	SPRAGUE LOWER RESERVOIR	121	HIGH
SMITHFIELD	STILLWATER RIVER-TRIB	CONNETTI FARM POND	435	LOW
SMITHFIELD	STILLWATER RIVER-TRIB	LOCKWOOD FARM POND	456	LOW
SMITHFIELD	STILLWATER RIVER-TRIB	ADLER'S FARM POND #1	520	LOW
SMITHFIELD	WEST RIVER	GOULD POND	096	LOW
SMITHFIELD	WOONASQUATUCKET RIVER	STILLWATER RESERVOIR	108	HIGH
SMITHFIELD	WOONASQUATUCKET RIVER	STILLWATER POND	109	SIGNIFICANT
SMITHFIELD	WOONASQUATUCKET RIVER	CAPRON POND	110	SIGNIFICANT
SMITHFIELD	WOONASQUATUCKET RIVER	GEORGIAVILLE POND	126	HIGH
SMITHFIELD	WOONASQUATUCKET RIVER	ESMOND MILL UPPER POND	128	LOW
SMITHFIELD	WOONASQUATUCKET RIVER	ESMOND MILL MIDDLE POND	129	LOW
SMITHFIELD	WOONASQUATUCKET RIVER	ESMOND MILL LOWER POND	130	LOW
SMITHFIELD	WOONASQUATUCKET RIVER-TRIB	COMSTOCK FARM POND	428	LOW
SMITHFIELD	WOONASQUATUCKET RIVER-TRIB	CONNER FARM POND	451	LOW
SMITHFIELD	WOONASQUATUCKET RIVER-TRIB	GOULDS	628	LOW
SMITHFIELD	WOONASQUATUCKET RIVER-TRIB	WOLF HILL ROAD POND	629	LOW
SOUTH KINGSTOWN	BREAKHEART BROOK	SWAMPY	731	LOW
SOUTH KINGSTOWN	CHICKSHEEN BROOK	YAWGOO POND	290	LOW
SOUTH KINGSTOWN	GENESEE BROOK	SHERMAN FARM	588	LOW
SOUTH KINGSTOWN	GLEN ROCK BROOK	GLEN ROCK LOWER POND	233	SIGNIFICANT
SOUTH KINGSTOWN	GLEN ROCK BROOK	GLEN ROCK MIDDLE POND	234	SIGNIFICANT
SOUTH KINGSTOWN	GLEN ROCK BROOK	GLEN ROCK UPPER POND	235	SIGNIFICANT
SOUTH KINGSTOWN	GREEN HILL POND-TRIB	FACTORY POND	728	LOW
SOUTH KINGSTOWN	GREEN HILL POND-TRIB	PARTY SHACK POND	729	LOW
SOUTH KINGSTOWN	INDIAN RUN	INDIAN RUN	573	SIGNIFICANT
SOUTH KINGSTOWN	PAWCATUCK RIVER	GREAT SWAMP GOOSE MARSH	531	LOW
SOUTH KINGSTOWN	ROCKY BROOK	WILD LIFE MARSH	521	LOW
SOUTH KINGSTOWN	ROCKY BROOK	HEFLER FARM POND	525	HIGH
SOUTH KINGSTOWN	ROCKY BROOK	ASA POND	549	HIGH
SOUTH KINGSTOWN	ROCKY BROOK	PEACEDALE RESERVOIR	578	SIGNIFICANT
SOUTH KINGSTOWN	ROCKY BROOK	ROCKY BROOK RESERVOIR	579	SIGNIFICANT
SOUTH KINGSTOWN	SAUGATUCKET RIVER	WAKEFIELD POND	425	HIGH
SOUTH KINGSTOWN	SAUGATUCKET RIVER	PEACE DALE POND	426	HIGH
SOUTH KINGSTOWN	SAUGATUCKET RIVER	INDIAN LAKE	537	LOW
SOUTH KINGSTOWN	SAUGATUCKET RIVER	MOOREFIELD	730	LOW
SOUTH KINGSTOWN	UNNAMED STREAM	KENYON FARM POND	449	LOW
0001111111100101111	STATE OTTE AND	INCIA I OIL I / III OILD	770	

TOWN	RIVER	DAM NAME	STATE ID	HAZARD (12/2007)
SOUTH KINGSTOWN	USQUEPAUG RIVER	GLEN ROCK RESERVOIR	236	HIGH (PENDING LOW)
SOUTH KINGSTOWN	USQUEPAUG RIVER	CONGDON FARM POND	447	LOW
SOUTH KINGSTOWN	USQUEPAUG RIVER	HIDDEN OUTLET	723	LOW
SOUTH KINGSTOWN	WHITE HORN BROOK	BISCUIT CITY POND	278	LOW
TIVERTON	ADAMSVILLE BROOK	MILL POND	467	SIGNIFICANT
TIVERTON	BORDEN BROOK	NONQUIT POND	396	SIGNIFICANT
TIVERTON	SAKONNET RIVER-TRIB	CREAMER	742	HIGH
TIVERTON	SUCKER BROOK	EAGLEVILLE	749	LOW
WARREN	KICKAMUIT RIVER	WARREN RESERVOIR LOWER	479	SIGNIFICANT
WARREN	KICKAMUIT RIVER	WARREN RESERVOIR UPPER	480	SIGNIFICANT
WARREN	KICKAMUIT RIVER-TRIB	MANCHESTER POND	443	LOW
WARREN	KICKAMUIT RIVER-TRIB	TOUISSET HIGHLAND	753	LOW
WARWICK	APPONAUG BROOK	GORTON POND	559	SIGNIFICANT (PENDING HIGH)
WARWICK	APPONAUG BROOK	GORTON POND/RT 5	667	LOW
WARWICK	HARDIG BROOK	UNNAMED	668	LOW
WARWICK	HARDIG BROOK	ROYAL CREST APARTMENTS UPPER	670	LOW
WARWICK	HARDIG BROOK	ROYAL CREST APARTMENTS LOWER	671	LOW
WARWICK	HARDIG BROOK	GRIST MILL APARTMENTS	764	HIGH
WARWICK	HARDIG BROOK-TRIB	VALLEY COUNTRY CLUB POND	431	LOW
WARWICK	HARDIG BROOK-TRIB	KEITH FARM POND	450	LOW
WARWICK	HARDIG BROOK-TRIB	CAMP WARWICK POND	462	HIGH
WARWICK	HARDIG BROOK-TRIB	VALLEY COUNTRY CLUB #2	678	LOW
WARWICK	MASKERCHUGG RIVER	FEIRING FARM POND	544	LOW
WARWICK	PAWTUXET RIVER	PAWTUXET RESERVOIR LOWER	143	LOW
WARWICK	PAWTUXET RIVER	FRUIT OF THE LOOM	144	LOW
WARWICK	PAWTUXET RIVER	SILVER HOOK	302	LOW
WARWICK	PAWTUXET RIVER-TRIB	THREE PONDS	664	LOW
WARWICK	PROVIDENCE RIVER-TRIB	CRANBERRY BOG	548	LOW
WARWICK	PROVIDENCE RIVER-TRIB	MANOR DRIVE EXT. POND	665	LOW
WARWICK	PROVIDENCE RIVER-TRIB	SQUANTUM DRIVE	666	LOW
WARWICK	TUSCATUCKET BROOK	DAVES MARKETPLACE	669	SIGNIFICANT
WARWICK/WEST WARWICK	PAWTUXET RIVER	NATICK POND	145	HIGH
WEST GREENWICH	ACID FACTORY BK	EISENHOWER LAKE	207	LOW
WEST GREENWICH	ACID FACTORY BROOK	KNOX FARM POND	212	LOW
WEST GREENWICH	ACID FACTORY BROOK-TRIB	LEYDEN WILDLIFE POND	597	LOW
WEST GREENWICH	ACID FACTORY BROOK-TRIB	STUBBLE BROOK ROAD POND	695	LOW
WEST GREENWICH	ACID FACTORY BROOK-TRIB	LEYDEN TREE FARM UPPER	696	LOW
WEST GREENWICH	ACID FACTORY BROOK-TRIB	LEYDEN TREE FARM LOWER	697	LOW
WEST GREENWICH	BREAKHEART BROOK	OLD MILL NO. 3	213	LOW
WEST GREENWICH	BREAKHEART BROOK	KASELLA FARM POND	468	LOW
WEST GREENWICH	CARR RIVER	TARBOX POND	183	LOW
WEST GREENWICH	CARR RIVER	CARR POND	184	LOW
WEST GREENWICH	CARR RIVER	CAPWELL MILL POND	281	SIGNIFICANT (PENDING LOW)
WEST GREENWICH	CONEY BROOK	TILLINGHAST POND	201	LOW
WEST GREENWICH	CONGDON RIVER	RATHBON POND	181	LOW
WEST GREENWICH	FALLS RIVER	HAZARD POND	200	LOW
WEST GREENWICH	FLAT RIVER	OLD MILL POND #1	210	LOW
WEST GREENWICH	FLAT RIVER	OLD MILL #1 UPPER	605	LOW
WEST GREENWICH	KELLEY BROOK	HUDSON POND	203	LOW
WEST GREENWICH	NOOSENECK RIVER	YARD POND	189	LOW
WEST GREENWICH	NOOSENECK RIVER	NOOSENECK MILL	193	LOW
WEST GREENWICH	NOOSENECK RIVER	BRADLEY POND	369	LOW
WEST GREENWICH	NOOSENECK RIVER	R.I. FISH & GAME PROTECTION ASSOC.	519	LOW
WEST GREENWICH	NOUSENEUR RIVER	N.I. FION & GAIVIE PROTECTION ASSUC.	อเษ	LOVV

# 2007 Annual Dam Safety Report - Attachment

TOWN	RIVER	DAM NAME	STATE ID	HAZARD (12/2007)
WEST GREENWICH	NOOSENECK RIVER	RI FISH & GAME PROTECTIVE ASSOC #2	734	LOW
WEST GREENWICH	PARRIS BROOK	TIPPECANSETT POND	206	LOW
WEST GREENWICH	PHILLIPS BROOK	OLD MILL POND #2	211	LOW
WEST GREENWICH	RACCOON BROOK	ROBIN HOLLOW POND	328	LOW
WEST GREENWICH	UNNAMED	ST JOSEPH CEMETARY	720	LOW
WEST WARWICK	CEDAR BROOK	JUNIPER DRIVE POND	676	LOW
WEST WARWICK	HARDIG BROOK	BOUCHAR FARM POND	455	SIGNIFICANT
WEST WARWICK	HAWKINSON BROOK	FLAT TOP	196	LOW
WEST WARWICK	MESHANTICUT BROOK	DI MARTINO FARM POND	535	LOW
WEST WARWICK	PAWTUXET RIVER	CENTERVILLE POND	149	HIGH
WEST WARWICK	PAWTUXET RIVER-NORTH BRANCH	RIVERPOINT MILL POND DAM	155	LOW
WEST WARWICK	PAWTUXET RIVER-NORTH BRANCH	PHENIX MILL POND	156	LOW
WEST WARWICK	PAWTUXET RIVER-NORTH BRANCH	LOMBARDI FARM POND	473	LOW
WEST WARWICK	PAWTUXET RIVER-SOUTH BRANCH	RIVERPOINT POND LOWER	146	LOW
WEST WARWICK	PAWTUXET RIVER-SOUTH BRANCH	RIVERPOINT POND UPPER	147	HIGH
WEST WARWICK	PAWTUXET RIVER-SOUTH BRANCH	ARCTIC	148	HIGH
WEST WARWICK	PAWTUXET RIVER-SOUTH BRANCH	CROMPTON LOWER	150	LOW
WESTERLY	CEDAR SWAMP BROOK	OLAF FARM POND	493	LOW
WESTERLY	MASTUXET BROOK	BOILING SPRING	752	LOW
WESTERLY	PERRY HEALY BROOK	WOODY HILL RESERVOIR	454	LOW
WESTERLY	UNNAMED	MISQUAMICUT COUNTRY CLUB POND	547	LOW
WESTERLY / CN	PAWCATUCK RIVER	WHITE ROCK	255	LOW
WESTERLY/CT	PAWCATUCK RIVER	STILLMANVILLE	256	LOW
WOONSOCKET	BLACKSTONE RIVER	WOONSOCKET FALLS	056	SIGNIFICANT
WOONSOCKET	CROOKFALL BROOK	WOONSOCKET RESERVOIR NO. 2	069	LOW
WOONSOCKET	IRON ROCK BROOK	HOLLEY LANE POND	621	HIGH
WOONSOCKET	IRON ROCK BROOK	PRISCILLA ROAD POND	622	LOW
WOONSOCKET	IRONMINE BROOK	CASS PARK MIDDLE	388	LOW
WOONSOCKET	IRONMINE BROOK	SYLVESTER POND	389	LOW
WOONSOCKET	IRONMINE BROOK	CASS PARK LOWER	623	LOW
WOONSOCKET	IRONMINE BROOK	CASS PARK UPPER	624	LOW
WOONSOCKET	MILL RIVER	HARRIS POND DAM	073	HIGH
WOONSOCKET	MILL RIVER	SOCIAL PARK POND LOWER	486	LOW
WOONSOCKET	PACHET BROOK	SOCIAL PARK POND SECONDARY	630	LOW
WOONSOCKET	PETERS RIVER	JENCKESVILLE POND LOWER	071	LOW
WOONSOCKET	PETERS RIVER	JENKESVILLE POND UPPER	298	LOW